



14 August 2017

Company Announcements Office, ASX Securities Limited, 20, Bridge Street, Sydney, N.S.W. 2000

TUNGSTEN EXPANSION DRILLING – PILOT MOUNTAIN, NEVADA USA SUPPLEMENTARY ADVICE

The Board of Thor Mining Plc ("Thor" or the "Company") (AIM, ASX: THR), is pleased to advise the commencement of drilling in a campaign designed to expand the resource at the Company's wholly owned Pilot Mountain tungsten project in Nevada, USA (Figure 1).

The program comprises four reverse circulation ("RC") drill holes and two diamond ("DD") drill holes designed to confirm and expand upon existing high-grade drill intersections at the Good Hope deposit, and also further test for extensions of high grade mineralisation, intersected in the Desert Scheelite resource in 2012. The program follows drilling success and resource upgrade earlier in 2017.

Highlights:

- Good Hope deposit four RC holes each of up to 150 metres depth designed to confirm and extend high grade tungsten (WO₃), copper (Cu), and zinc (Zn) mineralisation, including 36.5 m @ 0.4% WO₃, 0.25% Cu, and 0.47% Zn
- Desert Scheelite deposit two RC holes, each with a diamond core tail to test for extensions below high grade mineralisation previously intersected
- Tungsten price uplift a recent increase in the published APT tungsten price takes the cumulative increase for the year to 25%

Mr Mick Billing, Executive Chairman of Thor:

"The Pilot Mountain drilling program at Good Hope and Desert Scheelite demonstrates our strong belief that Pilot Mountain will become a very significant multi commodity deposit. We are particularly encouraged by the recent tungsten price improvement showing tightness in the market, during what is normally a period of seasonal weakness.

"The program is expected to cost no more than US\$250,000 and is scheduled to last 2 – 3 weeks with assay results due several weeks after."



Figure 1: Pilot Mountain location map

THOR MINING PLC

Registered Numbers: United Kingdom 05 276 414 Australia 121 117 673

Registered Office: 58 Galway Avenue MARLESTON, SA, 5035 Australia

Ph: +61 8 7324 1935 Fx: +61 8 8351 5169

Email: corporate@thormining.com

Website: www.thormining.com

Twitter @ThorMining

Enquiries: Mick Billing Executive Chairman Thor Mining PLC +61 8 7324 1935

Nominated Advisor Colin Aaronson Grant Thornton +44 (0) 20 7383 5100

AIM & ASX Listings: Shares: THR

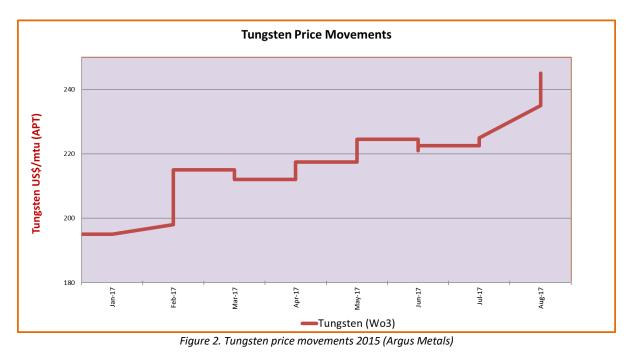
Directors: Michael Billing David Thomas Gervaise Heddle Paul Johnson Alastair Middleton

Key Projects: • Tungsten Molyhil NT Pilot Mountain USA

ASX Code: "THR"



14 August 2017



Thor's Pilot Mountain Project is located approximately 200 kilometres ("km") south of the city of Reno and 20km east of the town of Mina located on US Highway 95.

The Pilot Mountain Project comprises four tungsten deposits: Desert Scheelite, Gunmetal, Garnet and Good Hope. All are in close proximity (~three kms) to each other and have been subjected to small-scale mining activities at various times during the 20th century. Union Carbide acquired the project in 1978, for US\$7.0 million (estimated at US\$26million - US\$40million in 2017 dollars), and conducted detailed exploration and feasibility activities until, following a global downturn in the tungsten industry in the 1980s, they suspended further work.

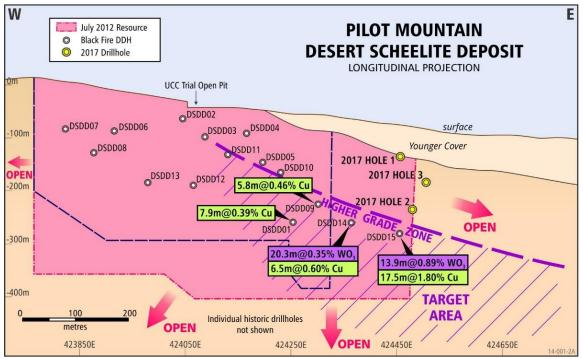


Figure 3: Desert Scheelite drill intersections viewed in long section looking northwards.



A drill program in 2012 at Desert Scheelite facilitated the estimate and publication of a resource estimate for that deposit, shown in Table 1. Importantly, the final hole of the program (DSDD015 Figure 3) intersected 17.5m @ 1.80% Cu, 2.2% Zn and 32 g/t Ag, including 13.5m of 0.89% WO₃. This polymetallic intersection represents a **copper equivalence[#] of 5.7%**. The current drill program is designed to test for high grade extensions to that mineralisation at depth.

Note copper equivalence was determined upon the following commodity prices on 8 August 2017:

- Commodity prices; US\$2.91/lb Cu, US\$1.32/lb Zn, US\$16.90/oz Ag, and US\$245/mtu WO₃
- Metallurgical recovery of 80% for each element
- Copper Equivalent grade is comprised of the sum of the equivalent copper grades of the contributing elements weighted by respective metallurgical recoveries. The individual copper equivalent grade for each element is determined as follows: *element price per pound / copper price per pound X interval grade*
- DSDD015 falls within the Desert Scheelite Inferred Resource and has thus been independently determined to have a reasonable likelihood of economic extraction.

Good Hope comprises a small inlier (window) of mineralised skarn exposed within an area overlain by younger volcanic rock. The area has been worked to some extent with small scale exploratory shafts, plus trenches & adits but little systematic exploration of basement below the volcanic cover is apparent.

Exposed mineralisation in the exploration trenches and the vertical extent of mineralisation in RGH-02 (highlighted in bold Figure. 4) indicate Good Hope mineralisation is likely to be steeply dipping and similar to the Desert Scheelite deposit rather than the flat lying mineralisation to the west.

This drill program has been designed to confirm and extend high grade tungsten, copper, and zinc mineralisation, including $36.5 \text{ m} @ 0.4\% \text{ WO}_3$, 0.25% Cu, and 0.47% Zn.

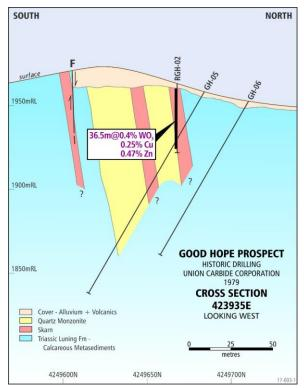


Figure 4: Cross section through the Good Hope prospect showing RGH-02 intersection. No assays exist for GH-05 in the historic database.



14 August 2017

able 1: Pilot Mo	le 1: Pilot Mountain Resource Summary 2017 (JORC 2012) - 100% owned by Thor Mining Plc. Announced May 21 2017								
	·	Resource	WO ₃		Ag		Cu		
		MT	Grade	Contained	Grade	Contained	Grade	Contained	
			%	metal (t)	g/t	metal (t)	%	metal (t)	
Garne	t Indicated		-	-					
	Inferred	1.83	0.36	6,590					
	Sub Total	1.83	0.36	6,590					
Desert Scheel	Indicated	8.41	0.27	22,700	21.3	179	0.14	11,800	
	Inferred	1.49	0.23	3,430	9.07	13	0.17	2,500	
	Sub Total	9.90	0.26	26,130	19.39	192	0.14	14,300	
Summa	ry Indicated	8.41	0.27	22,700					
	Inferred	3.32	0.30	10,020					
Pilot I	Pilot Mountain Total 11.73		0.28	32,720					

Note: All figures are rounded to reflect appropriate levels of confidence. Apparent

differences may occur due to rounding.

Exploration Targets* presented in Table 2 are in addition to the resource estimate (above). Even partial success in the conversion of these targets will add significantly to the project value.

	Tonnage (Mt)	% WO ₃	Comment
Tier 1 Exploration Targets*	6.0 - 10.5	0.3 - 0.5	Tonnes of mineralised rock are based on historic drill intersections and an sg of 2.8 t/m ³ . The range is +/- 20%.
Tier 2 Exploration Targets*	3.5 - 9.1	0.2 - 0.4	Based on favourable geology and proximity to known mineralisation. The range is +/- 20%.
Total Exploration Target*	9.5 - 19.6	0.2 - 0.5	Combined Tier 1 & 2

Table 2: Summary of Pilot Mountain exploration targets

Note:

Recent and historic drilling at the Pilot Mountain project comprised in excess of 350 drill holes. Other mineralisation exposures include multiple historic mine openings and natural surface outcrop.

Exploration to test these targets will comprise drilling as described in this announcement. Geophysical survey possibly comprising IP and gravity methods may also be undertaken to develop further targets in areas of alluvial cover.

*Exploration targets are conceptual in nature and there has been insufficient exploration to define a Mineral Resource under the JORC Code and it is uncertain if further exploration will result in the determination of a Mineral Resource.

For further information, please contact:

THOR MINING PLC

ASX Code: "THR"



14 August 2017

Mick Billing Executive Chairman +61 8 7324 1935

Competent Person's Report

The information in this report that relates to exploration results is based on information compiled by Richard Bradey, who holds a BSc in applied geology and an MSc in natural resource management and who is a Member of The Australasian Institute of Mining and Metallurgy. Mr Bradey is an employee of Thor Mining PLC. He has sufficient experience which is relevant to the style of mineralisation and type of deposit under consideration and to the activity which he is undertaking to qualify as a Competent Person as defined in the 2012 Edition of the 'Australasian Code for Reporting of Exploration Results, Mineral Resources and Ore Reserves'. Richard Bradey consents to the inclusion in the report of the matters based on his information in the form and context in which it appears.

About Thor Mining PLC

Thor Mining PLC is a resources company quoted on the AIM Market of the London Stock Exchange and on ASX in Australia.

Thor holds 100% of the advanced Molyhil tungsten project in the Northern Territory of Australia, for which an updated feasibility study in 2015¹ suggested attractive returns. Thor also holds 100% of the Pilot Mountain tungsten project in Nevada USA which has a JORC 2012 Indicated Resources Estimate² on 1 of the 4 known deposits.

In February 2017, Thor completed the sale of its Spring Hill Gold project³ for A\$3.5million on receiving A\$1.5 for its residual 40% interest in the project. Thor holds, further, a production royalty entitlement of:

- A\$6 per ounce of gold produced from the Spring Hill tenements where the gold produced is sold for up to A\$1,500 per ounce; and
- A\$14 per ounce of gold⁴ produced from the Spring Hill tenements where the gold produced is sold for amounts over A\$1,500 per ounce.

<u>Notes</u>

- ¹ Refer ASX and AIM announcement of 12 January 2015
- ² Refer AIM announcement of 22 May 2017 and ASX announcement of 23 May 2017
- ³ Refer ASX and AIM announcement of 29 February 2016
- ⁴ At the date of this announcement gold is trading at approximately A\$1,610/oz