

EXPLORATION & METALLURGY RESULTS - COPALQUIN DISTRICT, MEXICO

Highlights

- Exceptional metallurgical test work results for El Refugio resource composite with 94% gold & 88% silver recovered to concentrate using only flotation, confirming a simple process route
- AMC Consultants have commenced mining study work for the high-grade maiden resource¹ area investigating open pit and underground mining options
- High-grade rock chip samples from workings at Las Brujas, El Peru and Dios Hijos including:
 - o 49.0g/t gold, 665 g/t silver over 0.65m (Las Brujas)
 - o 8.41g/t gold, 158 g/t silver over 0.30m (Las Brujas)
 - o 7.93g/t gold, 366 g/t silver over 1.0m (Dios Hijos)
 - o 10.4g/t gold, 422 g/t silver over 0.8m (Dios Hijos)
- Additional drill hole highlights completed in December 2021, subsequent to the maiden mineral resource estimate
 - Mineralisation extension confirmed a further 80 160m west of El Refugio
 - o 6.00m @ 0.84 g/t gold, 117 g/t silver from 177.2m (CDH-101, 160m west)
 - 1.08m @ 0.67 g/t gold, 34.0 g/t silver from 177.92m (CDH-102)
 1.00m @ 1.02 g/t gold, 69.0 g/t silver from 183m (CDH-102)
 2.00m @ 5.57 g/t gold, 162.5 g/t silver from 187.3m (CDH-102)
 - o Continued mapping and sampling to develop this target area a further 900m west
 - Further shallow high-grade at El Cometa
 - 4.55m @ 8.29 g/t gold, 138 g/t silver from 28.0m, (CDH-099), including
 1.70m @ 20.2 g/t gold, 298 g/t silver from 28.0m
 - Drilling on eastern sided of El Refugio clavo. Deeper drilling required in this area.
 - 2.00m @ 1.02 g/t gold, 44.0 g/t silver from 353.75m (CDH-095), plus
 1.00m @ 0.72 g/t gold, 32.0 g/t silver from 376.55m, plus
 1.00m @ 4.29 g/t gold, 17.0 g/t silver from 376.55m
 - 1.00m @ 4.47 g/t gold, 7.00 g/t silver from 327m (CDH-096), plus
 1.00m @ 0.65 g/t gold, 26.0 g/t silver from 342m, plus
 - 1.00m @ 1.00 g/t gold, 4.00 g/t silver from 366m, plus
 - **1.00m @ 0.77 g/t gold, 19.0 g/t silver** from 370m, plus
 - 2.00m @ 1.33 g/t gold, 60.0 g/t silver from 374m
 - 1.00m @ 1.18 g/t gold, 11.0 g/t silver from 288m (CDH-098), plus
 0.50m @ 6.50 g/t gold, 95.0 g/t silver from 299.2m, plus
 1.00m @ 3.61 g/t gold, 22.0 g/t silver from 377m

Maiden JORC MRE 2,416,000 tonnes @ 4.80 g/t gold, 141 g/t silver for 373,000 oz gold plus 10,953,000 oz silver (Total 529,000 oz AuEq*) @ cut-off grade of 2.0 g/t AuEq* - 17 Nov. 2021

Mithril Resources Ltd (**ASX: MTH**) (**Mithril** or the **Company**) is pleased to release further results from its Copalquin Gold Silver District, Mexico.

Mithril CEO and Managing Director, John Skeet, commented:

"Building on the excellent high-grade gold and silver maiden resource estimate, the high recoveries of gold and silver from the flotation tests again demonstrates the attractive project metrics for our Copalquin District in Mexico. As our study work progresses to optimise a future development at El Refugio, we continue our exploration efforts to expand the current resource with two drill holes (CDH-101 &102) confirming mineralised extension 160m west.

Excellent district mapping and sampling results allow other known targets areas to be assessed and prioritised for drilling in 2022. Our current funded program of up to 3,500m will further drill test La Soledad, the strong gold in soil anomaly at Los Pinos and additional exploration drill holes up to 900m west of the El Refugio resource."

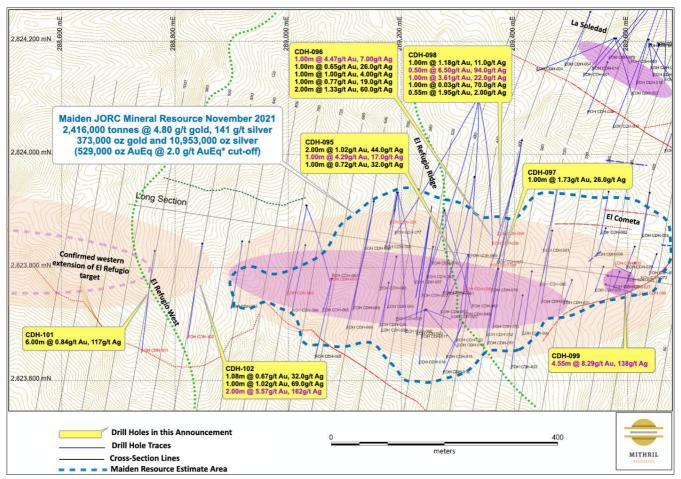


Figure 1 - Map view of the El Cometa/El Refugio drilling showing the drill hole traces and the drill results reported in this announcement.

The intercepts from the recent deeper drilling on the eastern side of El Refugio show that the vein system is more extensive below the Cometa high-grade area and additional step-out drilling from sections 400 east to section 40 is warranted.

The drill holes CDH-101 and CDH-102 have confirmed that mineralization extends at least 160 meters further west from the limit of the resource model and continues to be open along strike. As was the case with the El Refugio high-grade clavo, deeper drilling is required as we develop our geologic understanding of this western extension of El Refugio.



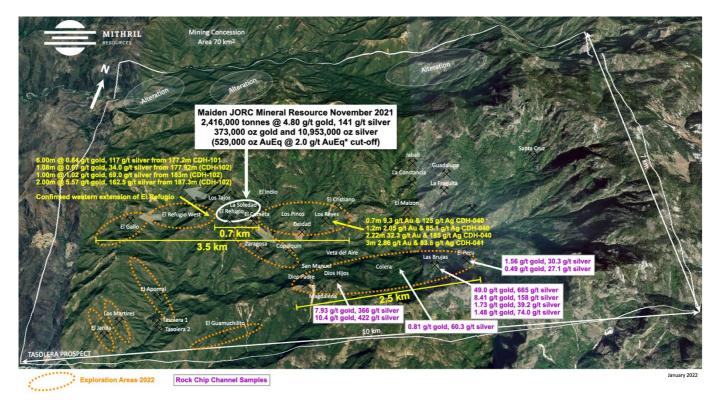


Figure 2 – The 70 km² Copalquin District mining concession area with maiden resource area at El Refugio, drill expansion west and development of new drill targets at El Peru, Las Brujas and Dios Hijos following strong rock chip sample results.

MAIDEN RESOURCE ESTIMATE - SIMPLE METALLURGY

A metallurgical test work program following the maiden mineral resource estimate (MRE) is being conducted by SGS Laboratories. The high-grade maiden MRE released 17 November 2021 is given below.

- 2,416,000 tonnes @ 4.80 g/t gold, 141 g/t silver for 373,000 oz gold plus 10,953,000 oz silver (Total 529,000 oz AuEq*) using a cut-off grade of 2.0 g/t AuEq*
- 28.6% of the resource tonnage is classified as indicated

	Tonnes (kt)	Tonnes (kt)	Gold (g/t)	Silver (g/t)	Gold Equiv.* (g/t)	Gold (koz)	Silver (koz)	Gold Equiv.* (koz)
El Refugio	Indicated	691	5.43	114.2	7.06	121	2,538	157
	Inferred	1,447	4.63	137.1	6.59	215	6,377	307
La Soledad	Indicated	-		-	-	-	-	-
	Inferred	278	4.12	228.2	7.38	37	2,037	66
Total	Indicated	691	5.43	114.2	7.06	121	2,538	157
	Inferred	1,725	4.55	151.7	6.72	252	8,414	372
	TOTAL	2,416	4.80	141	6.81	373	10,953	529

Table 1- Mineral resource estimate El Refugio - La Soledad using a cut-off grade of 2.0 g/t AuEq*

The sample used for the test work is a composite sample from El Refugio crushed drill core. The average grade of the composite is similar to the average grade from the maiden resource estimate. The calculated composite grade from the flotation test work is 4.52 g/t gold and 124 g/t silver.

*AuEq. = gold equivalent calculated using and gold:silver price ratio of 70:1. That is, 70 g/t silver = 1 g/t gold. The metal prices used to determine the 70:1 ratio are the cumulative average prices for 2021: gold USD1,798.34 and silver: USD25.32 (actual is 71:1) from kitco.com



Flotation test work has been completed using the same reagent scheme determined from the Palmarejo deposit (located in the Sierra Madre Trend and north of the Copalquin District) test work, due to the similarities in geology and mineralogy between Palmarejo and El Refugio at Copalquin.

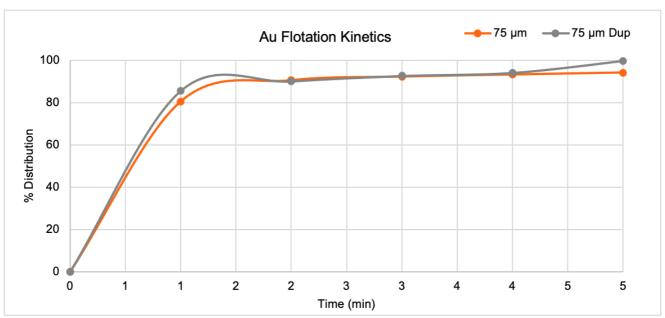


Figure 3 – Flotation cumulative recovery curve for gold. Grind size 80% passing 75 microns.

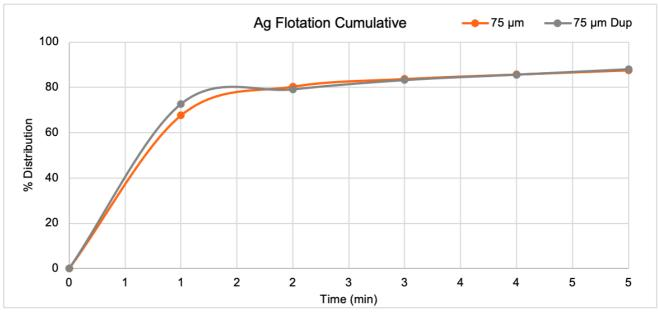


Figure 4 – Flotation cumulative recovery curve for silver. Grind size 80% passing 75 microns.

Additionally, gravity concentration test work for gold and silver recovery was completed with 59% gold and 24% silver recovered into a gravity concentrate.

Cyanide leaching test work is currently being conducted on the flotation concentrate and tailings and on the gravity concentrate and tailings. This will give final gold and silver extractions rates for a flotation/cyanide leach flowsheet and a gravity/cyanide leach flowsheet. Results to date indicate that final gold and silver recoveries will be 90-95% using simple and conventional processes greatly enhancing the development opportunity for this first resource area in the Copalquin District.



ABOUT THE COPALQUIN GOLD SILVER PROJECT

The Copalquin mining district is located in Durango State, Mexico and covers an entire mining district of 70km² containing several dozen historic gold and silver mines and workings, ten of which had notable production. The district is within the Sierra Madre Gold Silver Trend which extends north-south along the western side of Mexico and hosts many world-class gold and silver deposits.

Multiple mineralisation events, young intrusives thought to be system-driving heat sources, widespread alteration together with extensive surface vein exposures and dozens of historic mine workings, identify the Copalquin mining district as a major epithermal centre for Gold and Silver.

Mithril Resources is earning 100% interest in the Copalquin District mining concessions via a purchase option agreement detailed in ASX announcement dated 25 November 2019.

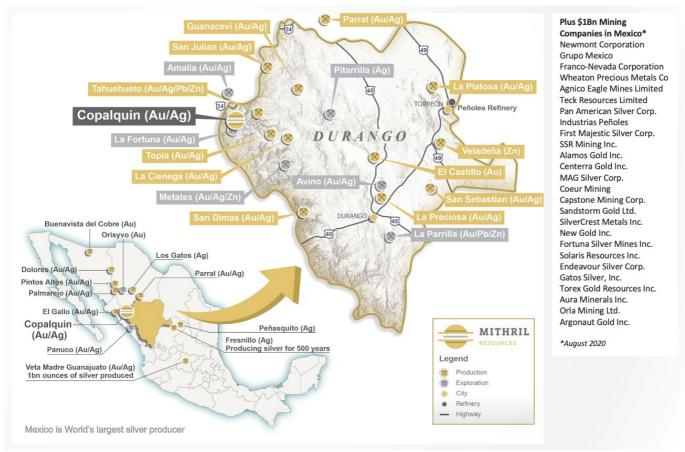


Figure 5 - Copalquin District location map with locations of mining and exploration activity within the state of Durango.



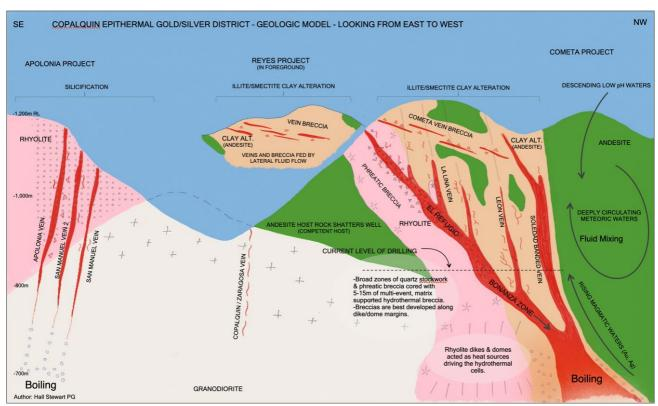


Figure 6 - Copalquin District Geologic Model for epithermal gold/silver - geologic model (author: Hall Stewart PG, Chief Geologist)

-ENDS-

Released with the authority of the Board.

For further information contact:

John Skeet

Managing Director and CEO jskeet@mithrilresources.com.au +61 435 766 809

Mark Flynn

Investor Relations mflynn@mithrilresources.com.au +61 416 068 733

Competent Persons Statement

The information in this report that relates to sampling techniques and data, exploration results and geological interpretation has been compiled by Mr Hall Stewart who is Mithril's Chief Geologist. Mr Stewart is a certified professional geologist of the American Institute of Professional Geologists. This is a Recognised Professional Organisation (RPO) under the Joint Ore Reserves Committee (JORC) Code.

Mr Stewart has sufficient experience of relevance to the styles of mineralisation and the types of deposits under consideration, and to the activities undertaken, to qualify as a Competent Person as defined in the 2012 Edition of the Joint Ore Reserves Committee (JORC) Australasian Code for Reporting of Exploration Results, Mineral Resources and Ore Reserves. Mr Stewart consents to the inclusion in this report of the matters based on information in the form and context in which it appears. The Australian Securities Exchange has not reviewed and does not accept responsibility for the accuracy or adequacy of this release.



APPENDICES

Cross Sections for Drill Results in this Announcement

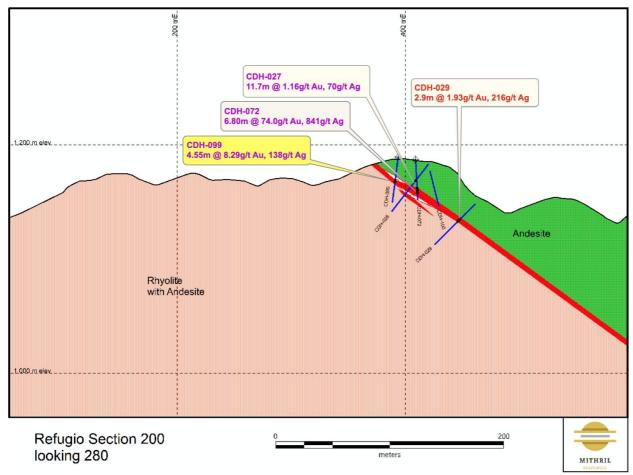


Figure 7 – Cross section 200 on the El Cometa side of El Refugio showing the shallow, high-grade mineralisation.



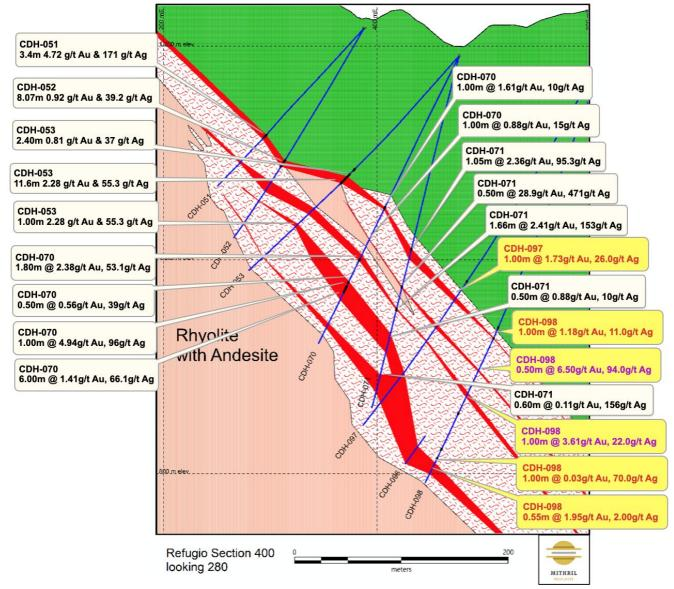


Figure 8 – Cross section 400 showing deeper intercepts from recent drilling. Mineralogy suggests still further depth to the system.



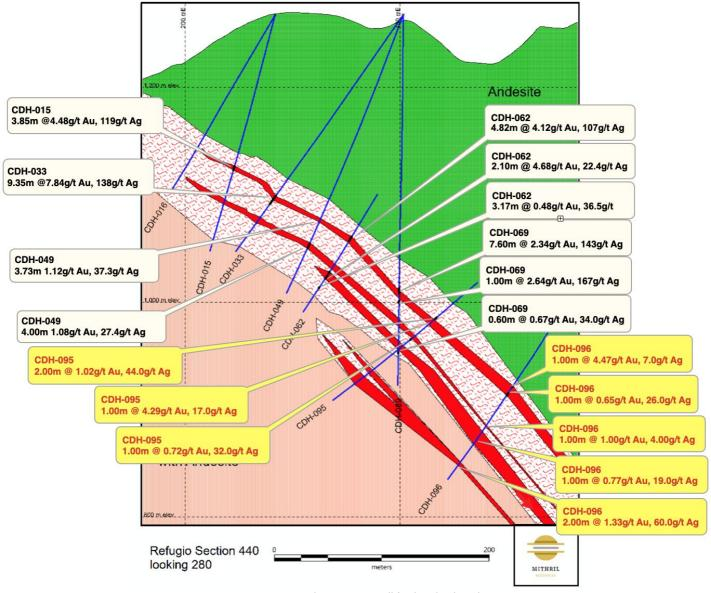


Figure 9 - Cross section 440. Mineralogy suggests still further depth to the system.



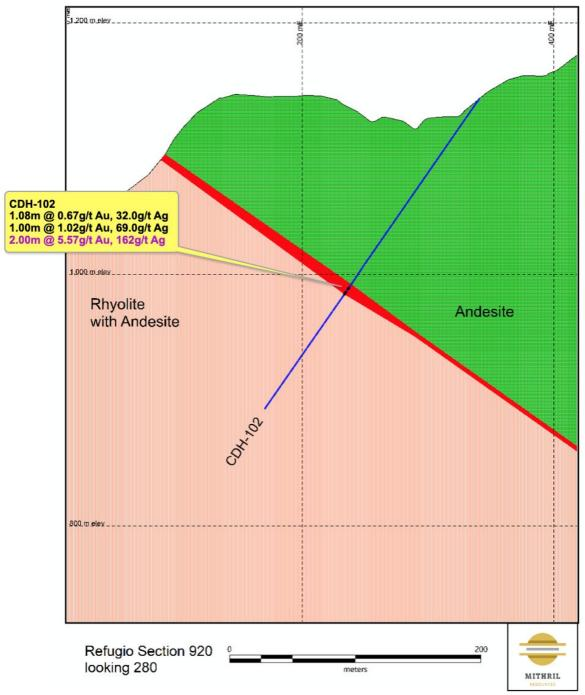


Figure 10 - Cross section 920. 80 metre extension from El Refugio showing the structure is present nearer surface. To be drill tested at depth, down dip on the structure.



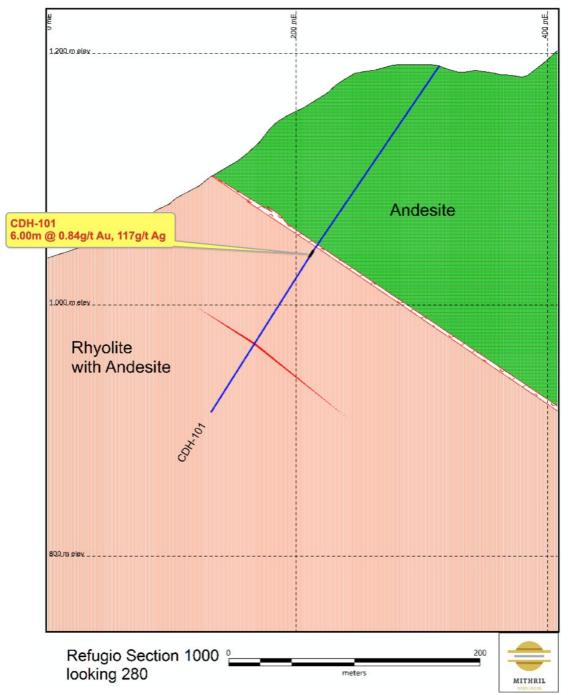


Figure 11 Cross section 1000. 160 metre extension from El Refugio showing the structure is present nearer surface. To be drill tested at depth, down dip on the structure.



Results for Flotation Test

FLOTATION TEST SUMMARY

Scope: Evaluate the response of the ore to flotation, for the recovery mainly of Au and Ag.

	Assay				
Au g/t	Ag	Pb	Zn	Fe	S
g/t	g/t	ppm	ppm	%	%
4.24	133.0	108	202	2.5	1.2

Parameters	
Sample Id.	El Refugio Composite
Objective:	Kinetics Flotation
Particle Size (µm):	75
Feed:	Head
Ore Weight (g):	1500
Water:	Tap water

Reagents								
	P-404	XAP	CuSO4	F-070	pН	ORP	Time	
	g/t	g/t	g/t	g/t			Min	Sec
Grinding	15		100		8.2	-67.7	22	42
Conditioning		30					5	
Rougher # 1				15			1	
Rougher # 2							1	
Rougher # 3							1	
Rougher # 4							1	
Rougher # 5							1	

Sumr	nary - Metallur	gical Balances																						
Produ	ct	Partial											Cumula	ative										
		Weight R/C	Assay					Distrib	ution				Weight	R/C	Assay					Distrib	ution			
		%	Au g/t	Ag g/t	Pb ppm	Zn ppm	Fe %	Au %	Ag %	Pb %	Zn %	Fe %	%		Au g/t	Ag g/t	Pb ppm	Zn ppm	Fe %	Au %	Ag %	Pb %	Zn %	Fe %
_	Rougher # 1	3.2	114.05	2629	2007	2570	17.5	80.5	67.7	61.5	43.7	20.8	3.2	31.4	114.05	2629	2007	2570	17.5	80.5	67.7	61.5	43.7	20.8
를	Rougher # 2	3.2	14.04	488	419	584	6.3	10.0	12.7	13.0	10.0	7.5	6.4	15.6	63.84	1554	1210	1573	11.9	90.5	80.4	74.5	53.7	28.4
75	Rougher # 3	3.1	2.55	135	128	227	3.6	1.7	3.4	3.8	3.7	4.2	9.5	10.5	43.92	1093	858	1136	9.2	92.2	83.8	78.3	57.5	32.5
#	Rougher # 4	2.2	2.02	111	107	210	3.7	1.0	2.0	2.3	2.5	3.1	11.7	8.6	35.99	907	716	960	8.1	93.2	85.8	80.6	59.9	35.6
es	Rougher # 5	3.3	1.28	70	72	163	3.3	0.9	1.9	2.3	2.9	4.0	15.0	6.7	28.39	724	575	786	7.1	94.2	87.6	82.8	62.8	39.6
_	Tail	85.0	0.31	18	21	82	1.9	5.8	12.4	17.2	37.2	60.4	85.0		0.31	18	21	82	1.9	5.8	12.4	17.2	37.2	60.4
<u>ē</u>	Rougher # 1	4.3	76.17	2126	1562	1946	14.5	85.6	72.7	60.8	45.0	23.3	4.3	23.3	76.17	2126	1562	1946	14.5	85.6	72.7	60.8	45.0	23.3
토	Rougher # 2	2.8	6.09	285	261	375	4.3	4.5	6.4	6.7	5.7	4.5	7.1	14.1	48.39	1396	1046	1323	10.5	90.1	79.1	67.4	50.7	27.8
12	Rougher # 3	3.5	2.84	148	144	242	3.5	2.6	4.1	4.5	4.5	4.5	10.6	9.5	33.43	986	750	968	8.2	92.7	83.2	72.0	55.2	32.3
#2.7	Rougher # 4	2.9	1.87	102	101	190	3.2	1.4	2.4	2.7	3.0	3.5	13.5	7.4	26.57	794	609	799	7.1	94.1	85.6	74.7	58.2	35.8
st #	Rougher # 5	2.5	8.55	118	108	207	3.7	5.7	2.4	2.5	2.8	3.5	16.0	6.2	23.73	687	530	706	6.6	99.8	87.9	77.1	61.1	39.4
l e	Tail	84.0	0.01	18	30	86	1.9	0.2	12.1	22.9	38.9	60.6												

Comments

- * The results had a positive response to flotation for gold and silver.
- * The global recovery of gold was higher than 94.2%.
- * Tailings of the duplicate test for gold are being re-analyzed since the value obtained was <0.01 g/t.
- * For silver global recovery ranged from 87.6% to 87.9%.
- * Tailings and flotation concentrates are being prepared to be leached next week

Table 2 – Flotation test work details for duplicate flotation test on El Refugio drill core composite.

Drill Intercept Table for El Refugio - El Cometa Drill Holes

Hole ID	From Interval (m)	To Interval (m)	Length Interval (m)	Au interval (g/t)	Ag interval (g/t)	AuEq¹ (g/t)	g/t AuEq¹ x m
CDH-015	146	149.85	3.85	4.48	119.3	6.18	23.79
	including						
CDH-015	146.5	148.65	2.15	6.32	186.7	8.99	19.33
	and						
CDH-015	185.1	186	0.9	1.18	3.2	1.23	1.11
	and						
CDH-015	190.65	191.65	1	1.03	1.6	1.05	1.05
CDH-016	no reportable interco	ept					
CDH-017	168.25	169.25	1	1.45	55.1	2.24	2.23
CDH-018	148.82	150.95	2.13	1.28	14.7	1.49	3.17
CDH-019	159	162	3	2.06	52.3	2.81	8.42
CDH-020	169	170.5	1.5	5.08	117.5	6.76	10.14
	and						
CDH-020	176.85	185.55	8.7	3.07	93.6	4.41	38.32
	including						
CDH-020	176.85	179.25	2.4	8.42	184.0	11.05	26.53
CDH-021	175.7	176.35	0.65	0.48	27.3	0.87	0.56



	1 .	1					
	and					4.00	1.02
CDH-021	185.45	186	0.55	0.75	77.6	1.86	
CDH-022	227.4	232.45	5.05	1.93	123.7	3.70	18.67
CDH 033	Including 227.4	220 EE	2.15	3.28	140.0	5.28	11.35
CDH-022		229.55	2.13		68.0	3.06	7.61
CDH-023	223.51	226	2.49	2.09	68.0	3.00	
CDH-024	123.6	129.56	5.96	3.27	53.3	4.03	24.01
CDITOLI	and	123.30	3.30	5.27	55.5		
CDH-024	135.35	139.35	4	1.10	51.4	1.83	7.32
CDH-025	131	156.5	25.5	0.47	25.0	0.83	21.21
	Including						
CDH-025	135	137	2	1.81	69.6	2.80	5.60
	and						
CDH-025	145.59	147.44	1.85	0.43	51.8	1.17	2.17
CDH-026	13.5	22.5	9	0.27	19.4	0.54	4.90
	and						
CDH-026	29.5	34.9	5.4	0.23	17.4	0.48	2.59
CDH-027	10.9	22.6	11.7	1.16	70.0	2.16	25.32
	including						
CDH-027	15	16	1	7.17	236	10.54	10.54
CDH-028	25	28	3	0.18	15.3	0.40	1.21
CDH-029	29.6	32.5	2.9	1.93	215.7	5.01	14.53
CDH-030	10	13.7	3.7	0.17	19.4	0.45	1.66
CDH-031	35.72	41	5.28	0.39	25.6	0.75	3.98
	and						
CDH-031	56	58.4	2.4	0.55	8.4	0.67	1.61
CDH-032	78.75	88.53	9.78	0.85	13.3	1.04	10.18
CDH-033	206.3	215.65	9.35	7.84	138.1	9.81	91.76
	Including					00.54	
CDH-033	207	211	4	16.44	286.8	20.54	82.16
CDH-034	78.8	96.25	17.45	0.75	41.6	1.34	23.37
CDIL 034	including	04.15	4.2	F 07	200.0	9.48	10.00
CDH-034 CDH-049	82.85 208.27	84.15 212	1.3 3.73	5.07 1.12	308.8 37.74	1.66	12.33
CDH-049			3.73	1.12		1.47	6.19
CDH-050	231	235 237.6	4.17	62.03	27.4 444.5	68.38	5.90 285.16
CDH-050	233.43	237.0	1	0.34	66.2	1.29	1.28
CDH-051	135.6	139	3.4	4.72	170.8	7.16	24.35
CDH-052	143.8	151.87	8.07	0.92	39.22	1.48	11.94
CDH-053	143.6	146	2.4	0.81	37.37	1.34	3.21
CDH-053	149	163.6	14.6	1.92	47.14	3.07	37.84
	including						
CDH-053	153.57	157.57	4	4.52	80.05	5.66	22.63
CDH-061	271	279.75	8.75	0.88	24.31	1.23	10.75
CDH-061	323.23	339	15.77	1.44	76.30	2.53	39.92
CDH-062	259.7	264.52	4.82	4.12	107.13	5.65	27.23
CDH-062	299.5	307.02	7.52	1.54	24.63	1.90	14.26
CDH-062	317.13	317.68	0.55	1.40	36.00	1.91	1.05
CDH-063	289.3	297.3	8	4.86	84.41	6.06	48.49
CDH-063	309.32	309.96	0.64	1.14	44.00	1.77	1.13
CDH-064	165	169.3	4.3	0.60	23.95	0.94	4.06
CDH-064	175.2	181.05	5.85	0.84	32.80	1.31	7.68
CDH-064	201	204	3	0.71	34.00	1.20	3.60
CDH-064	226.5	229	2.5	0.58	38.20	1.12	2.81



CDILOCE	111.60	112.7	1.02	0.00	15.00	1 11	4.44
CDH-065	111.68 119.8	112.7	1.02	0.90 0.48	15.00	1.11	1.14
CDH-065	186.3	120.8	1.37	8.73	42.00	14.40	1.08
CDH-065 CDH-066	143.22	187.67 170	26.78	2.26	397.30 25.16	2.61	19.73
CDH-000	Including	170	20.78	2.20	25.10	2.01	70.03
CDH-066	145.44	147.15	1.71	5.23	160.23	7.52	12.86
CD11-000	and including	147.13	1.71	3.23	100.25	7.52	12.00
CDH-066	159	161	2	15.61	35.00	16.11	32.21
CD11-000	and including	101		15.01	35.00	10.11	32.21
CDH-066	164.58	165.8	1.22	5.87	5.50	5.95	7.26
CDH-067	195.95	196.66	0.71	0.77	23.0	1.1	0.78
CDH-067	189.9	190.9	1	1.17	41.0	1.76	1.76
CDH-068	155.84	160.45	4.61	1.87	89.3	3.15	14.52
CDH-068	176.41	177.18	0.77	4.00	37.0	4.53	3.49
CDH-068	193.38	194.28	0.9	0.59	38.0	1.13	1.02
CDH-069	253.25	260.85	7.6	2.34	143.6	4.39	33.36
CDH-069	266.35	267.35	1	2.64	167.0	5.03	5.03
CDH-069	275.2	275.8	0.6	0.69	34.0	1.18	0.71
CDH-069	313.8	314.8	1	1.89	74.0	2.95	2.95
CDH-070	212.85	213.35	0.5	0.56	39	1.12	0.56
CDH-070	133	134	1	1.61	10	1.75	1.75
CDH-070	154	155	1	0.88	15	1.09	1.09
CDH-070	157.55	159.35	1.8	2.38	53.14	3.14	5.65
CDH-070	235.87	236.87	1	4.94	96	6.31	6.31
CDH-070	240	246	6	1.41	66.05	2.35	14.10
	including						1-1.10
CDH-070	240	240.5	0.5	9.53	613	18.29	9.15
CDH-071	186	187.05	1.05	2.36	95.26	3.72	3.91
CDH-071	222.77	223.27	0.5	28.9	471	35.63	17.82
CDH-071	243.5	245.16	1.66	2.41	152.75	4.59	7.62
CDH-071	258	258.5	0.5	0.88	10	1.02	0.51
CDH-071	321	321.6	0.6	0.11	156	2.34	1.40
CDH-072	31	32	1	0.53	35	1.03	1.03
CDH-072	35.2	42	6.8	74.04	840.54	86.05	585.1
	including						
CDH-072	37.9	40	2.1	235.14	2,554.29	271.63	570.4
CDH-075	300.3	303	2.7	13.75	82.93	14.94	40.34
CDH-075	307.05	311.3	4.25	10.90	363.65	16.09	68.38
	including						
CDH-075	307.05	309.7	2.65	16.31	414.45	22.23	58.92
CDH-075	315	317	2	1.02	17.50	1.27	2.54
CDH-075	358.5	363	4.5	0.84	34.78	1.34	6.03
CDH-076	342	344.4	2.4	0.93	15.60	1.16	2.78
CDH-076	373	378	5	2.06	95.40	3.43	17.15
CDH-076	383	384	1	0.86	39.0	1.42	1.42
CDH-077	468.34	476.6	8.26	80.3	705	90.4	747.0
	including						
CDH-077	468.34	474.6	6.26	106.0	913	119.0	745.0
CDH-079	86.6	99.0	12.4	7.60	332	12.34	153
	Including						
CDH-079	90.0	94.19	4.19	18.1	810	29.7	124.3
CDH-080	112.19	118.3	6.11	5.08	197	7.89	48.2
	Including						
CDH-080	116.00	118.3	2.30	9.47	399	15.2	34.9
CDH-081	189.88	191.47	1.59	3.06	122.36	4.8	7.63



CD11 004	107	407.5	0.5	4.05	24	2.26	4.42
CDH-081	197	197.5	0.5	1.96 1.29	21 87	2.26 2.53	1.13
CDH-082 CDH-082	51.5	52.1 72	0.6	0.78	35	1.28	1.52 1.28
CDH-082	81.45	82.35	0.9	0.78	28	1.24	
CDH-082	140	143.8	3.8	2.26	44.32	2.89	1.12 10.98
CDH-083 CDH-084	50	52.8	2.8	0.93	42.29	1.53	4.28
including	312.15	321	8.85	7.2	235.32	10.56	93.46
	247	210 5	2.5	40.22	F02.0	26.55	66.30
CDH-084	317	319.5	2.5 2.1	18.22	582.8 73.56	26.55	66.38
CDH-084	324.9	327		2.05		3.1	6.51
CDH-084	394	395	1	1.16	36	1.67	1.67
CDH-085	286 Including	288	2	9.9	122.5	11.65	23.3
	_						
CDH-085	286	287	1	19.00	209.0	21.99	21.99
CDH-085	307	311	4	1.51	10	1.66	6.64
CDH-085	319	320	1	1.43	3	1.47	1.47
CDH-085	324	325	1	0.97	24	1.31	1.31
CDH-086	250.71	263	12.29	4.08	85.16	5.3	65.14
	Including						
CDH-086	250.71	252.21	1.5	8.98	137	10.94	16.41
	And including		_				
CDH-086	258	260	2	15.35	333	20.11	40.22
CDH-086	270	271	1	0.1	227	3.34	3.34
CDH-086	287	289	2	0.84	33	1.31	2.62
CDH-086	294.62	296	1.38	0.84	19	1.11	1.53
CDH-086	301.95	303	1.05	0.46	52	1.2	1.26
CDH-087	252.1	261	8.9	0.97	5.53	1.04	9.26
CDH-087	272	273	1	0.59	64	1.5	1.5
CDH-087	301.92	302.46	0.54	2.25	12	2.42	1.31
CDH-087	349	352	3	3.71	79	4.84	14.52
CDH-088	240.8	243	2.2	0.65	24.95	1.01	2.22
CDH-088	254	261	7	0.94	40.57	1.52	10.64
CDH-088	284.5	290.7	6.2	1.15	37.84	1.69	10.48
CDH-089	254.5	255.95	1.45	1.27	44	1.9	2.75
CDH-089	314.2	315.2	1	1.21	56	2.01	2.01
CDH-090	336	337	1	1.13	13	1.32	1.32
CDH-091	418.48	419	0.52	1.64	3	1.68	0.87
CDH-092	No reportable int						
CDH-093	No reportable int						
CDH-094	137	140	3	1.88	61.7	2.76	8.28
CDH-094	144	162.67	18.67	9.64	278.8	13.63	254.5
	Including						
CDH-094	148.89	158.2	9.3	17.9	482.2	24.8	230.6
CDH-095	353.75	355.75	2	1.02	44	1.64	3.28
CDH-095	376.55	377.55	1	0.72	32	1.18	1.18
CDH-095	385	386	1	4.29	17	4.53	4.53
CDH-096	327	328	1	4.47	7	4.57	4.57
CDH-096	342	343	1	0.65	26	1.02	1.02
CDH-096	366	367	1	1	4	1.06	1.06
CDH-096	370	371	1	0.77	19	1.04	1.04
CDH-096	374	376	2	1.33	60	2.19	4.38
CDH-097	262.45	263.45	1	1.73	26	2.1	2.1
CDH-098	288	289	1	1.18	11	1.34	1.34
CDH-098	299.2	299.7	0.5	6.5	94	7.84	3.92
CDH-098	377	378	1	3.61	22	3.92	3.92



CDH-098	414	415	1	0.03	70	1.03	1.03
CDH-098	423.55	424.1	0.55	1.95	2	1.98	1.09
CDH-099	28	32.55	4.55	8.29	137.58	10.25	46.64
	including						
CDH-099	28	29.7	1.7	20.24	297.65	24.49	41.63
CDH-100	No reportable int						
CDH-101	177.2	183.2	6	0.84	117.33	2.52	15.12
CDH-102	177.92	179	1.08	0.67	32	1.13	1.22
CDH-102	183	184	1	1.02	69	2.01	2.01
CDH-102	187.3	189.3	2	5.57	162.5	7.89	15.78
	including						
CDH-102	188.3	189.3	1	9.07	240	12.5	12.5

Table 3: Significant drill hole intercepts to date gold and silver assays for all drill holes drilled in the El Refugio and El Cometa, Copalquin District. (List does not include drill holes in La Soledad)

Intercepts reported greater than or equal to 1.00 g/t AuEq¹ with maximum of 2 metres of internal intervals less than 1.00 g/t AuEq¹.

¹Metal equivalent grades calculated using 70 g/t Ag = 1 g/t Au, based on gold price of USD1,610 per ounce and silver price of USD23 per ounce.



JORC CODE, 2012 EDITION – TABLE 1

SECTION 1 SAMPLING TECHNIQUES AND DATA

Criteria	JORC Code explanation	Commentary
Sampling techniques	 Nature and quality of sampling (eg cut channels, random chips, or specific specialised industry standard measurement tools appropriate to the minerals under investigation, such as down hole gamma sondes, or handheld XRF instruments, etc). These examples should not be taken as limiting the broad meaning of sampling. Include reference to measures taken to ensure sample representvity and the appropriate calibration of any measurement tools or systems used. Aspects of the determination of mineralisation that are Material to the Public Report. In cases where 'industry standard' work has been done this would be relatively simple (eg 'reverse circulation drilling was used to obtain 1 m samples from which 3 kg was pulverised to produce a 30 g charge for fire assay'). In other cases more explanation may be required, such as where there is coarse gold that has inherent sampling problems. Unusual commodities or mineralisation types (eg submarine nodules) may warrant disclosure of detailed information. 	 Samples for the Copalquin, Mexico drill programs consist of ½ HQ core cut lengthwise with a diamond saw. Intervals are nominally 1 m but may vary between 1.5 m to 0.5 m based on geologic criteria. Deeper portions of holes from CDH-075 onward consist of ½ NQ core. Sample sizes are tracked by core diameter and sample weights. The same side of the core is always sent to sample (left side of saw). Reported intercepts are calculated as either potentially underground mineable (below 120m below surface) or as potentially open-pit mineable (near surface). Potentially underground mineable intercepts are calculated as length weighted averages of material greater than 1 g/t AuEQ_70 allowing up to 2m of internal dilution. Potentially open-pit mineable intercepts are calculated as length weighted averages of material greater than 0.25 g/t AuEQ_70 allowing for up to 2m of internal dilution. 2021 soil sampling has been carried out by locating pre-planned points by handheld GPS and digging to below the first colour-change in the soil (or a maximum of 50 cm). In the arid environment there is a 1 – 10 cm organic horizon and a 10 – 30 cm B horizon above the regolith. Samples are sieved to -80 mesh in the field. A 15 g aliquot of sample is split from the soil "pulps" for analysis by X-Ray fluorescence (XRF). Mithril uses an Olympus Vanta 50kV X-Ray fluorescence analyser with a lower detection limit for silver of 2 ppm. Rock chip sampling is done with hammer and chisel along continuous chip lines oriented perpendicular to the mineralized structure. The samples are as representative as possible.
Drilling techniques	• Drill type (eg core, reverse circulation, open-hole hammer, rotary air blast, auger, Bangka, sonic, etc) and details (eg core diameter, triple or standard tube, depth of diamond tails, facesampling bit or other type, whether core is oriented and if so, by what method, etc).	Drilling is done with an MP500 man-portable core rig capable of drilling HQ size core to depths of 400 m. Core is recovered in a standard tube. Less than 7% of the total core drilled is NQ size core (as of 2022-01-15).



Criteria	JORC Code explanation	Commentary
Drill sample recovery	 Method of recording and assessing core and chip sample recoveries and results assessed. Measures taken to maximise sample recovery and ensure representative nature of the samples. Whether a relationship exists between sample recovery and grade and whether sample bias may have occurred due to preferential loss/gain of fine/coarse material. 	 Drill recovery is measured based on measured length of core divided by length of drill run. Recovery in holes CDH-001 through CDH-025 and holes CDH-032 through CDH-077was always above 90% in the mineralized zones. Detailed core recovery data are maintained in the project database. Holes CDH-026 through CDH-031 had problems with core recovery in highly fractured, clay rich breccia zones. There is no adverse relationship between recovery and grade identified to date.
Logging	 Whether core and chip samples have been geologically and geotechnically logged to a level of detail to support appropriate Mineral Resource estimation, mining studies and metallurgical studies. Whether logging is qualitative or quantitative in nature. Core (or costean, channel, etc) photography. The total length and percentage of the relevant intersections logged. 	 Core samples have been geologically and geotechnically logged to a level of detail to support appropriate Mineral Resource estimation, mining studies and metallurgical studies. Core logging is both qualitative or quantitative in nature. Photos are taken of each box of core before samples are cut. Core is wetted to improve visibility of features in the photos. All core has been logged and photographed.
Sub-sampling techniques and sample preparation	 If core, whether cut or sawn and whether quarter, half or all core taken. If non-core, whether riffled, tube sampled, rotary split, etc and whether sampled wet or dry. For all sample types, the nature, quality and appropriateness of the sample preparation technique. Quality control procedures adopted for all sub-sampling stages to maximise representivity of samples. Measures taken to ensure that the sampling is representative of the in situ material collected, including for instance results for field duplicate/second-half sampling. Whether sample sizes are appropriate to the grain size of the material being sampled. 	 Core is sawn and half core is taken for sample. Samples are prepared using ALS Minerals Prep-31 crushing, splitting and pulverizing. This is appropriate for the type of deposit being explored. Visual review to assure that the cut core is ½ of the core is performed to assure representativity of samples. field duplicate/second-half sampling is undertaken for 3% of all samples to determine representativity of the sample media submitted. Sample sizes are appropriate to the grain size of the material being sampled.



Criteria	JORC Code explanation	Commentary
Quality of assay data and laboratory tests	 The nature, quality and appropriateness of the assaying and laboratory procedures used and whether the technique is considered partial or total. For geophysical tools, spectrometers, handheld XRF instruments, etc, the parameters used in determining the analysis including instrument make and model, reading times, calibrations factors applied and their derivation, etc. Nature of quality control procedures adopted (eg standards, blanks, duplicates, external laboratory checks) and whether acceptable levels of accuracy (ie lack of bias) and precision have been established. 	 Samples are assayed for gold using ALS Minerals Au-AA25 method a 30 g fire assay with an AA finish. This is considered a total assay technique. Samples are assayed for silver using ALS Minerals ME-ICP61 method. Over limits are assayed by AgOG63 and AgGRAV21. These are considered a total assay technique. Standards, blanks and duplicates are inserted appropriately into the sample stream. External laboratory checks will be conducted as sufficient samples are collected. Levels of accuracy (ie lack of bias) and precision have not yet been established. Soil sampling is also subject to a program of standards and blanks using the X-ray florescence (XRF) analyser. Results are acceptable. Samples were analysed using three wavelengths 50Kv, 40 Kv and 15 Kv for times of 120 seconds, 30 seconds and 30 seconds respectively. Samples with significant amounts of observed visible gold are also assayed by AuSCR21, a screen assay that analyses gold in both the milled pulp and in the residual oversize from pulverization. This has been done for holes CDH-075 and CDH-077.
Verification of sampling and assaying	 The verification of significant intersections by either independent or alternative company personnel. The use of twinned holes. Documentation of primary data, data entry procedures, data verification, data storage (physical and electronic) protocols. Discuss any adjustment to assay data. 	 The verification of significant intersections by either independent or alternative company personnel has not been conducted. A re-assay program of pulp duplicates is currently in progress. The use of twinned holes. No twin holes have been drilled. MTH has drilled one twin hole. Hole CDH-072, reported in the 15/6/2021 announcement, is a twin of holes EC-/002 and UC-03. Results are comparable. Documentation of primary data, data entry procedures, data verification, data storage (physical and electronic) protocols are maintained in the company's core facility. Assay data have not been adjusted other than applying length weighted averages to reported intercepts.
Location of data points	 Accuracy and quality of surveys used to locate drill holes (collar and down-hole surveys), trenches, mine workings and other locations used in Mineral Resource estimation. Specification of the grid system used. Quality and adequacy of topographic control. 	 Drill collar coordinates are currently located by handheld GPS. Precise survey of hole locations is planned. Downhole surveys of hole deviation are recorded for all holes. Locations for holes CDH-001 through CDH-048 and CDH-051 through CDH-068 have been surveyed with differential GPS to a sub 10 cm precision. Hole CDH-005 was not surveyed UTM/UPS WGS 84 zone 13 N High quality topographic control from Photosat covers the entire drill project area.



Criteria	JORC Code explanation	Commentary
Data spacing and distribution	 Data spacing for reporting of Exploration Results. Whether the data spacing and distribution is sufficient to establish the degree of geological and grade continuity appropriate for the Mineral Resource and Ore Reserve estimation procedure(s) and classifications applied. Whether sample compositing has been applied. 	 Data spacing is appropriate for the reporting of Exploration Results. The Resource estimation re-printed in this announcement was originally released on 16 Nov 2021 No sample compositing has been applied.
Orientation of data in relation to geological structure	 Whether the orientation of sampling achieves unbiased sampling of possible structures and the extent to which this is known, considering the deposit type. If the relationship between the drilling orientation and the orientation of key mineralised structures is considered to have introduced a sampling bias, this should be assessed and reported if material. 	 Cut lines are marked on the core by the geologists to assure that the orientation of sampling achieves unbiased sampling of possible structures. This is reasonably well observed in the core and is appropriate to the deposit type. The relationship between the drilling orientation and the orientation of key mineralised structures is not considered to have introduced a sampling bias.
Sample security	The measures taken to ensure sample security.	Samples are stored in a secure core storage facility until they are shipped off site by small aircraft and delivered directly to ALS Minerals.
Audits or reviews	The results of any audits or reviews of sampling techniques and data.	A review with spot checks was conducted by AMC in conjunction with the resource estimate published 16 Nov 2021. Results were satisfactory to AMC.



SECTION 2 REPORTING OF EXPLORATION RESULTS

Criteria	JORC Code explanation	Commentary								
Mineral tenement and land	Type, reference name/number, location	•	Concessions at Copalquin							
tenure status	tenure status agreements or material issues with third parties		No.	Concession	Concession Title number	Area (Ha)	Location			
	such as joint ventures, partnerships, overriding royalties, native title		1	LA SOLEDAD	52033	6	Tamazula, Durango, Mexico			
	interests, historical sites, wilderness or national		2	EL COMETA	164869	36	Tamazula, Durango, Mexico			
	park and environmental settings.		3	SAN MANUEL	165451	36	Tamazula, Durango, Mexico			
	• The security of the tenure held at the time of		4	COPALQUIN	178014	20	Tamazula, Durango, Mexico			
	reporting along with any known impediments to obtaining a licence to operate in the area.		5	EL SOL	236130	6,000	Tamazula, Durango and Badiraguato, Sinaloa, Mexico			
		•	6	EL CORRAL	236131	907.3243	Tamazula, Durango and Badiraguato, Sinaloa, Mexico			
Exploration done by other parties	Acknowledgment and appraisal of exploration by other parties.	 Previous exploration by Bell Coast Capital Corp. and UC Resources was done in the late 1990's and in 2005 – 2007. Work done by these companies is historic and non-JORC compliant. Mithril uses these historic data only as a general guide and will not incorporate work done by these companies in resource modelling. Work done by the Mexican government and by IMMSA and will be used for modelling of historic mine workings which are now inaccessible (void model) 								
Geology	Deposit type, geological setting and style of mineralisation.	• Copalquin is a low sulfidation epithermal gold-silver deposit hosted in andesite. This deposit type is common in the Sierra Madre Occidental of Mexico and is characterized by quartz veins and stockworks surrounded by haloes of argillic (illite/smectite) alteration. Veins have formed as both low-angle semi-continuous lenses parallel to the contact between granodiorite and andesite and as tabular veins in high-angle normal faults. Vein and breccia thickness has been observed up to 30 meters wide with average widths on the order of 3 to 5 meters. The overall strike length of the semi-continuous mineralized zone from Refugio to Cometa to Los Pinos to Los Reyes is 2 kilometres. Additional strike length at La Constancia and San Manuel provide additional exploration potential.								



Criteria	JORC Code explanation	Comme	ntary						
Drill hole	A summary of all	Hole_ID	WGS84_E	WGS84_N	El_M	Azimut	Incl	Depth	Target
Information	information material to	CDH-001	289591	2824210	1113	220	-65	210.50	Soledad
	the understanding of the	CDH-002	289591	2824210	1113	165	-60	204.00	Soledad
	exploration results	CDH-003	289591	2824210	1113	155	-70	153.00	Soledad
	including a tabulation of	CDH-004	289591	2824210	1113	245	-55	202.50	Soledad
	C v	CDH-005	289665	2824195	1083	205	-60	10.50	Soledad
	the following information	CDH-006		2824195	1083	200	-59	87.00	Soledad
	for all Material drill	CDH-007	289665	2824195	1083	240	-68	12.00	Soledad
	holes:	CDH-008	289645	2824196	1088	150	-62	165.00	Soledad
	 easting and northing of 	CDH-009		2824196	1088	197	-70	21.00	Soledad
	the drill hole collar	CDH-010		2824206	1083	198	-64	180.00	Soledad
	• elevation or RL	CDH-011	289649	2824206	1083	173	-62	138.00	Soledad
	(Reduced Level –	CDH-012		2824313	1095	200	-45	228.00	Soledad
	elevation above	CDH-013		2824313	1095	180	-45	240.30	Soledad
	• sea level in metres) of the	CDH-014		2824313	1095	220	-45 75	279.00	Soledad
	drill hole collar	CDH-015	289311 289311	2823706 2823706	1271 1271	200	-75 -60	256.50 190.50	Refugio
		CDH-016 CDH-017	289311	2823706	1271	190	-75	171.00	Refugio Refugio
	• dip and azimuth of the	CDH-017		2823727	1236	190	-73	159.00	Refugio
	hole	CDH-018		2823727	1236	140	-65	201.00	Refugio
	 down hole length and 	CDH-019	289234	2823727	1236	115	-78	216.00	Refugio
	interception depth	CDH-021	289234	2823727	1236	250	-75	222.00	Refugio
	• hole length.	CDH-021		2823835	1251	190	-54	261.00	Refugio
	• If the exclusion of this	CDH-022		2823835	1251	190	-70	267.00	Refugio
	information is justified on the basis that the	CDH-024	289170	2823774	1185	190	-55	150.00	Refugio
		CDH-025		2823774	1185	190	-70	213.00	Refugio
		CDH-026		2823795	1183	200	-50	51.00	Cometa
	information is not	CDH-027	289605	2823790	1179	200	-60	51.00	Cometa
	Material and this	CDH-028		2823815	1170	200	-45	51.00	Cometa
	exclusion does not detract	CDH-029		2823835	1152	200	-45	60.00	Cometa
	from the understanding of	CDH-030	289653	2823823	1153	200	-45	55.50	Cometa
the report, the Competent	CDH-031	289510	2823781	1197	200	-45	66.00	Cometa	
	Person should clearly	CDH-032	289414	2823752	1223	190	-50	207.00	Refugio
	explain why this is the	CDH-033	289325	2823822	1269	190	-55	270.00	Refugio
	case.	CDH-034	289429	2823795	1197	190	-50	183.00	Refugio
		CDH-035	289560	2823800	1185	200	-45	69.00	Cometa
		CDH-036	289556	2823868	1150	200	-45	75.00	Cometa
		CDH-037	289650	2824145	1156	200	-45	159.40	Soledad
		CDH-038	289565	2824170	1185	200	-45	135.00	Soledad
		CDH-039	290765	2823760	1119	230	-70	123.00	Los Reyes
		CDH-040	290801	2823733	1112	230	-51	123.00	Los Reyes
		CDH-041		2823702	1120	240	-45	120.00	Los Reyes
		CDH-042		2823765	1128	200	-50	60.00	Los Pinos
		CDH-043		2823765	1128	0	-90	15.00	Los Pinos
		CDH-044		2824372	1489	200	-62	130.50	Constancia
		CDH-045		2824372	1489	240	-62	130.50	Constancia
		CDH-046		2824259	1497	240	-70	133.00	Constancia
		CDH-047		2822835	1285	265	-65	234.00	San Manuel
		CDH-048		2822734	1335	265	-65	249.00	San Manuel
		CDH-049		2823822	1269	185	-70	282.00	Refugio
		CDH-050		2823822	1269	206	-67	288.00	Refugio
		CDH-051		2823795	1225	190	-47	201.00	Refugio
		CDH-052		2823795	1225	190	-60	231.00	Refugio
		CDH-053	+	2823885	1200	190	-47	211.00	Refugio
		CDH-054		2824255	1155	200	-70	321.00	Soledad
	<u> </u>	CDH-055	289738	2824140	1074	190	-60	174.00	Soledad



Criteria	JORC Code explanation	1	Commentary								
			CDH-056	290903	2824030	1182	295	-45	102.00	Los Reyes	
			CDH-057	290841	2823795	1143	217	-50	201.00	Los Reyes	
			CDH-058	290841	2823795	1143	240	-55	222.00	Los Reyes	
			CDH-059	290867	2823750	1142	230	-50	180.00	Los Reyes	
			CDH-060	290765	2823810	1110	230	-50	183.00	Los Reyes	
			CDH-061	289280	2823900	1285	177	-64	351.00	Refugio	
			CDH-062	289280	2823900	1285	162	-62	345.00	Refugio	
			CDH-063	289280	2823900	1285	195	-70	351.00	Refugio	
			CDH-064	289190	2823820	1190	190	-67	240.00	Refugio	
			CDH-065	289077	2823776	1150	190	-55	246.00	Refugio	
			CDH-066	289077	2823776	1150	190	-75	253.00	Refugio	
			CDH-067	289077	2823776	1150	0	-90	198.00	Refugio	
			CDH-068	289021	2823837	1115	190	-55	213.00	Refugio	
			CDH-069	289325	2823822	1269	0	-90	345.00	Refugio	
			CDH-070	289385	2823885	1200	190	-64	300.00	Refugio	
			CDH-071	289385	2823885	1200	190	-76	339.00	Refugio	
			CDH-072	289565	2823788	1190	100	-45	81.00	Cometa	
			CDH-073	290243	2823763	1140	200	-55	201.00	Los Pinos	
			CDH-074	290149	2823830	1120	200	-55	219.00	Los Pinos	
			CDH-075	289330	2823963	1288	190	-60	396.00	Refugio	
			CDH-076	289335	2824100	1250	190	-55	477.00	Refugio	
			CDH-077	289335	2824100	1250	210	-53	480.00	Refugio	
			CDH-078	289666	2824300	1092	220	-60	325.00	Soledad	
			CDH-079	289465	2823865	1174	190	-47	200.00	Refugio	
			CDH-080	289465	2823865	1174	190	-70	225.00	Refugio	
			CDH-081	289478	2823962	1180	190	-65	225	Cometa	
			CDH-082	289566	2823934	1157.7	190	-60	156	Cometa	
			CDH-083	289638.6	2823932	1116.6	190	-50	126	Cometa	
			CDH-084	289192.9	2823933	1225	190	-75	411	Refugio	
			CDH-085	289190	2823935	1215	190	-60	366.00	Refugio	
			CDH-086	289190	2823935	1215	175	-45	351.00	Refugio	
			CDH-087	289190	2823935	1215	167	-65	375.00	Refugio	
			CDH-088	289148	2823922	1190	190	-45	327.00	Refugio	
			CDH-089	289148	2823922	1190	190	-60	381.00	Refugio	
			CDH-090	289148	2823922	1190	190	-75	372.00	Refugio	
			CDH-091	289190	2823935	1215	190	-82	462.00	Refugio	
			CDH-092	289035	2823914	1110	190	-55	276.00	Refugio	
			CDH-093	289035	2823914	1110	160	-60	276.00	Refugio	
			CDH-094	288931	2823845	1100	190	-55	201.00	Refugio	
			CDH-095	289335	2824100	1250	180	-52	435.00	Refugio	
			CDH-096	289335	2824100	1250	172	-65	504.00	Refugio	
			CDH-097	289413	2824025	1205	190	-60	429	Refugio	
			CDH-097	289413	2824025	1205	190	-70	450	Refugio	
			CDH-098	289561	2823770	1189	110	-45	90	Cometa	
			CDH-099 CDH-100	289605	2823770	1179	295	-45	45	Cometa	
			CDH-100	288764	2823790	1179	190	-55	330	West Refugi	
			CDH-101 CDH-102	288764	2823829	1140	190	-55 -55	300	West Refugi	



Criteria	JORC Code explanation	Comm	entary	7							
Data aggregation methods	• In reporting Exploration Results, weighting averaging techniques, maximum and/or minimum grade truncations (eg cutting of	 Intercepts are reported for all intercepts greater than or equal to 1 g/t AuEQ_70 using a 70:1 Silver to gold price ratio. No upper cut-off is applied to reporting intercepts. Length weighted averaging is used to report intercepts. The example of CDH-002 is shown. The line of zero assays is a standard which was removed from reporting. 									
	high grades) and cut-off grades are usually	Au raw	Ag raw	Length (m)	Au *length	Ag *length					
	Material and should be	7.51	678	0.5	3.755	339					
	stated.	11.85	425 0	0.55	6.5175	233.75 0					
	Where aggregate intercepts in comparate	0.306	16	<u>0</u>	0.306	16					
	intercepts incorporate short lengths of high	0.364	31.7	1	0.364	31.7					
	grade results and longer	3.15	241	0.5	1.575	120.5					
	lengths of low grade	10.7	709	0.5	5.35	354.5					
	results, the procedure	15.6	773	0.5	7.8	386.5					
	used for such aggregation						From	То	Length	Au gpt	Ag gpt
	should be stated and some			4.55	25.6675	1481.95	91.95	96.5	4.55	5.64	325.70
	 aggregations should be shown in detail. The assumptions used for any reporting of metal equivalent values should be clearly stated. 	ratio	o. This	valent grantion is bas of 11 J	ased on th	he gold a	nd silv	er pri	ices rep	orted	
Relationship between mineralisati on widths and intercept lengths	 These relationships are particularly important in the reporting of Exploration Results. If the geometry of the mineralisation with respect to the drill hole angle is known, its nature should be reported. If it is not known and only the down hole lengths are reported, there should be a clear statement to this effect (eg 'down hole length, true width not known'). 	to the have and inter	ne hole e interce e true v holes c rcept le	as at Refu 's dip. Ho ept lengtl vidths app drilled at engths. as are not	ples drille hs equal proximate -90 degre	ed at -50 to true-wely 92% tees have t	degree idths, of the true wi	es may Holes report idths o	be conducted interpretation	sidere at -70 cept l of the	ed to degrees engths reported



Criteria	JORC Code explanation	Commentary
Diagrams	• Appropriate maps and sections (with scales) and tabulations of intercepts should be included for any significant discovery being reported These should include, but not be limited to a plan view of drill hole collar locations and appropriate sectional views.	2,254,200 mN, Malden JORC Mineral Resource November 2021 Malden JORC Mineral Resource November 2021 2,2416,000 tonnes @ 4.88 g tong 1,41 g th silver 373,000 or gold and 10,555,000 cs sharer 2014 2,2416,000 tonnes @ 4.88 g tong 1,41 g th silver 373,000 or gold and 10,555,000 cs sharer 2014 2,2416,000 tonnes @ 4.88 g tong 1,41 g th silver 373,000 or gold and 10,555,000 cs sharer 2014 2,2416,000 tonnes @ 4.88 g tong 1,41 g th silver 373,000 or gold and 10,555,000 cs sharer 2014 2,2416,000 tonnes @ 4.88 g tong 1,41 g th silver 373,000 or gold and 10,555,000 cs sharer 2014 2,2416,000 tonnes @ 4.88 g tong 1,41 g th silver 373,000 or gold and 10,555,000 cs sharer 2014 2,2416,000 tonnes @ 4.88 g tong 1,41 g th silver 373,000 or gold and 10,555,000 cs sharer 2014 2,2416,000 tonnes @ 4.88 g tong 1,41 g th silver 373,000 or gold and 10,555,000 cs sharer 2014 2,2416,000 tonnes @ 4.88 g tong 1,41 g th silver 373,000 or gold and 10,555,000 cs sharer 2014 2,2416,000 tong 1,41 g th silver 373,000 or gold and 10,555,000 cs sharer 2014 2,2416,000 tong 1,41 g th silver 373,000 or gold and 10,555,000 cs sharer 2014 2,2416,000 tong 1,41 g th silver 373,000 or gold and 10,555,000 cs sharer 2014 2,2416,000 tong 1,41 g th silver 373,000 or gold and 10,555,000 cs sharer 2014 2,2416,000 tong 1,41 g th silver 373,000 or gold and 10,555,000 cs sharer 2014 2,2416,000 tong 1,41 g th silver 373,000 or gold and 10,555,000 cs sharer 2014 2,2416,000 tong 1,41 g th silver 373,000 or gold and 10,555,000 cs sharer 2014 2,2416,000 tong 1,41 g th silver 373,000 or gold and 10,555,000 cs sharer 2014 2,2416,000 tong 1,41 g th silver 373,000 or gold and 10,555,000 cs sharer 2014 2,2416,000 tong 1,41 g th silver 373,000 or gold and 10,555,000 cs sharer 2014 2,2416,000 tong 1,41 g th silver 373,000 or gold and 10,555,000 cs sharer 2014 2,2416,000 tong 1,41 g th silver 373,000 or gold and 10,555,000 cs sharer 2014 2,2416,000 tong 1,41 g th silver 373,000 or gold and 10,555,000 cs sharer 2014 2,2416,000 tong 1,41 g th silver 373,000
Balanced reporting	Where comprehensive reporting of all Exploration Results is not practicable, representative reporting of both low and high grades and/or widths should be practiced to avoid misleading reporting of Exploration Results.	All exploration results are reported.
Other substantive exploration data	• Other exploration data, if meaningful and material, should be reported including (but not limited to): geological observations; geophysical survey results; geochemical survey results; bulk samples — size and method of treatment; metallurgical test results; bulk density, groundwater, geotechnical and rock characteristics; potential deleterious or	 No additional exploration data are substantive at this time. Metallurgical test work on drill core composite made of crushed drill core from the El Refugio drill hole samples has been conducted. The samples used for the test work are representative of the material that makes up the majority of the Maiden Resource Estimate for El Refugio release on 17th November 2021. The test work was conducted by SGS laboratory Mexico using standard reagents and test equipment.



Criteria	JORC Code explanation	Commentary
	contaminating substances.	
Further work	 The nature and scale of planned further work (eg tests for lateral extensions or depth extensions or large-scale step-out drilling). Diagrams clearly highlighting the areas of possible extensions, including the main geological interpretations and future drilling areas, provided this information is not commercially sensitive. 	Observations from 7 new holes drilled at the El Refugio – El Cometa targets reported on in this release CDH-085 to CDH-090 and CDH-094. Observations from 7 new holes drilled at the El Refugio – El Cometa targets reported on in this release CDH-085 to CDH-090 and CDH-094.

