

ASX and Media Release: 26 July 2021 ASX code: RXM



T 1300 822 161 (Australia) T +61 3 9068 3077 (International) P PO Box 3435 Rundle Mall South Australia 5000 E rex@rexminerals.com.au W www.rexminerals.com.au

Drill hole points to new discovery at Hog Ranch

114m gold intersection at new target, south of the Airport Project

And further significant gold intersections returned at both Bells and Airport

Rex Minerals Ltd (Rex or the Company) has received assay results from the Bells and Airport Projects at Rex's 100% owned Hog Ranch Gold Property in Nevada, USA.

These results include the discovery of a significant new gold intersection approximately 250m south of Airport, drilled on an untested interpreted structure and targeted using new 3D Induced Polarisation (IP) data.

Highlights from the recent RC drilling results include:

- **111.3m @ 0.83g/t gold,** from 7.6m in hole HR21-008 including **13.7m @ 2.27g/t** from 18.3m (located in the Airport Project area).
- **114m @ 0.64g/t gold,** from 94.5m in hole HR21-010 including **36.6m @ 1.4g/t** from 143.3m (new discovery south of Airport) open in all directions.
- **105.16m** @ **0.55g/t gold**, from 18.29m in hole HR21-001 including **13.72m** @ **1.77g/t gold** from 70.10m (from the Bells Project).

Rex Minerals' CEO and Managing Director, Richard Laufmann, said: "The exciting aspect of this latest set of assays is what amounts to a new discovery hole, with a 114m intersection (including 36.6m @ 1.4g/t). This is the first drill hole test into an entirely new target generated using IP data.

"Clearly, the gold footprint at Hog Ranch is very large and the thickness of these intersections represents a very large volume of mineralisation. This successful new test, based on IP data, supports our view that 3D IP can be – and is – a very useful and predictive tool for targeting future discovery."



Airport Drilling Results

In late 2020, Rex identified the potential for an IP survey to assist with the discovery of gold mineralisation at the Airport and Cameco area (see Rex's announcement dated 5 November 2020). Following on from this initial test work, a 3D IP survey was completed in early 2021 over a broad 1km² area surrounding the Airport Project area, which was then used as a targeting tool for a number of unique new drill targets.

Rex has now received assay results from three drill holes that were designed to test targets from the 3D IP data. The location of these drill holes relative to the existing Airport deposit is shown in Figure 1, and with a representative cross section shown in Figure 2.

Drill hole HR21-008 was designed to test the possible deeper extensions to the system based on historical drill holes which ended in gold mineralisation. This drill hole was also used to target a changeability anomaly which exists at depth at this location. The drill hole intersected anomalous gold mineralisation all the way to end-of-hole at 250m depth. The outcome has enabled us to extend the previously known gold mineralisation with the prospect that some of the thick historical drill hole intercepts (see Figure 2) may link up.

Rex's earlier observations suggest that the Airport to Cameco area appears to host a significantly large hydrothermal system. HR21-008, with anomalous gold over 250m, and 111m @ 0.83g/t gold supports this contention.

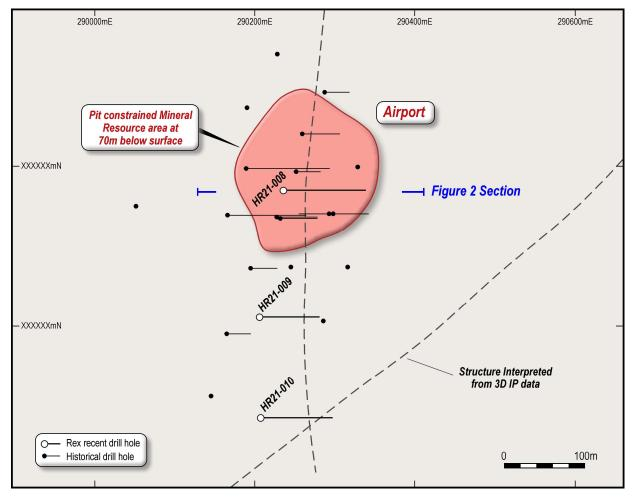


Figure 1: *Plan view of the drill holes from the Airport area relative to the existing Mineral Resource estimate.*



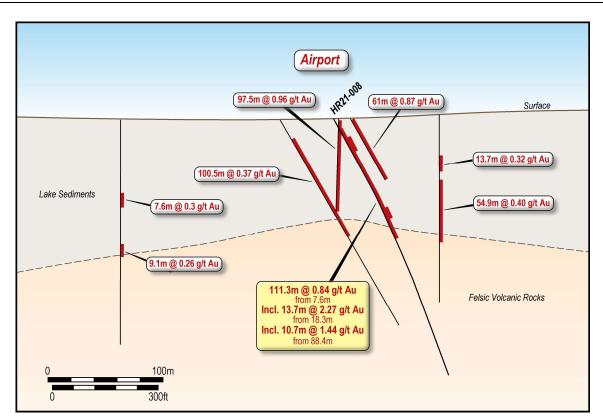


Figure 2: Cross section view at Airport (see Figure 1 for location) highlighting the drilling results from hole HR21-008 relative to the surrounding historical drilling information.

Drill hole HR21-009 was targeted on a resistivity anomaly which is directly south of the gold mineralisation at Airport and along strike of an interpreted controlling fault. This drill hole successfully intersected gold mineralisation at surface in addition to another section of gold mineralisation from 57.9m down hole (for 16.8m), once again potentially extending the known gold mineralisation at Airport further south than previously interpreted (see Table 1).

Drill hole HR21-010 (a new discovery) was targeted on a chargeability anomaly in the position where an interpreted north-east fault intersects the interpreted southern extension of the controlling north striking fault from the Airport area. This discovery intersection of 114m @ 0.64g/t, including a higher-grade zone of 36.6m @ 1.4g/t gold from 143.3m, indicates that a new thick interval of gold mineralisation exists at depth. Rex interprets that this gold mineralisation is likely to extend along strike and up and down dip, the full extent of which will require additional drilling to confirm.

Drill Hole Number	From (m)	To (m)	Down-hole Length (m)	True Width (m)	Average Gold Assay (g/t)
HR21-008	7.6	118.9	111.3	~96	0.83
including	18.3	32.0	13.7	~12	2.27
including	89.9	100.6	10.7	~9	1.44
HR21-009	0.0	10.7	10.7		0.53
HR21-009	57.9	74.7	16.8		0.65
HR21-009	93.0	126.5	33.5		0.2
HR21-010	94.5	208.8	114.3		0.63
including	143.3	179.9	36.6		1.4

Table 1: Composited gold intersections from recent RC drilling at Airport. Estimated true widths are based on interpreted dip of gold mineralisation where surrounding drill hole information is available.



Bells Drilling Results

Rex commenced drilling at Bells in late April 2021, with all results now received. The first drilling program was designed to test for possible lateral (horizontal) extensions to the gold mineralisation (drill holes HR21-001 to HR21-004) in addition to testing of the northern position of a newly identified hyperspectral anomaly (drill holes HR21-005, 006 and 007) (see Figure 3).

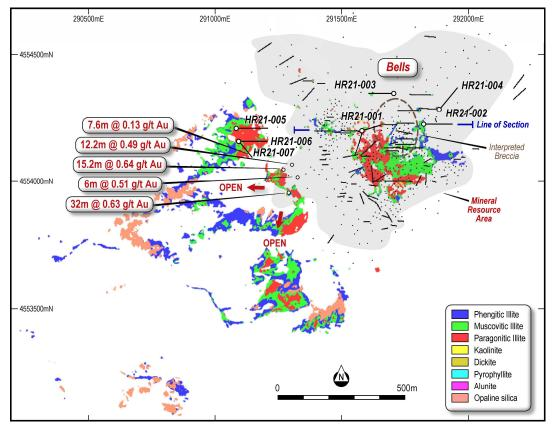


Figure 3: Plan view of the Bells area highlighting the surface area of the current Mineral Resource, the recent drill hole locations and the location of modelled hydrothermal clay minerals based on a regional hyperspectral survey over Hog Ranch.

In tandem with the drilling program in April and May this year, further mapping from internationally experienced epithermal gold experts was undertaken at both Bells and the broader Hog Ranch area.

Key findings from the mapping are that there are several large-scale breccias at both Bells and further afield which appear to have an important influence on the emplacement and location of the gold mineralisation at Hog Ranch.

Both the historical drilling information and recent drilling results support this updated interpretation. This interpretation also opens the possibility for larger-scale and higher-grade gold mineralisation focussed around where these breccias are extending to greater depths beyond the current drilling information (see Figure 4).

There were four drill holes designed to test for horizontal extensions to the gold mineralisation at Bells. All these drill holes have confirmed further gold mineralisation which has dispersed within the host rocks in a horizontal orientation. In addition, and in line with the information obtained from the mapping activities, the drilling results are supportive of a general trend for the gold mineralisation to be higher grade when close to an interpreted breccia (in a vertical orientation) which is considered to be a key conduit for the gold-bearing fluids.



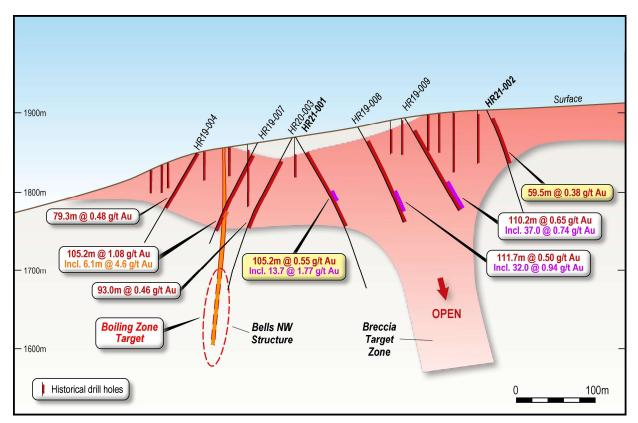


Figure 4: Cross section view at Bells (see Figure 3 for location) highlighting the recent drilling results from holes HR21-001 and HR21-002 relative to the surrounding earlier Rex drilling and historical drilling information.

Away from these vertically orientated breccias, the gold mineralisation is typically found to disperse along a relatively horizontal plane close to the surface with gold grades decreasing away from these controlling breccias. Results from HR21-001 are near an interpreted breccia position and results from HR21-002, 003 and 004 are reflective of gold mineralisation which has dispersed some distance away horizontally from the interpreted breccias.

A further group of drill holes was designed to test a new target area to the south-west of Bells which was recently defined by a hyperspectral survey. The hyperspectral survey has identified the location of specific hydrothermal clay minerals which are typically found associated with epithermal gold deposits such as is observed at Hog Ranch.

The drilling at this target area was focused initially to the north of the hyperspectral anomaly which was a previously untested position. These drilling results did not pick up immediate gold mineralisation except for end-of-hole HR21-007, which intersected 7.6m @ 0.13g/t gold. The results from HR21-007 are interpreted to be leading into the gold position underneath the hyperspectral anomaly which appears to be further south than the location of this initial drill test (see Figure 3).

Some historical drill holes have already shown that the edge of this hyperspectral target area has gold mineralisation close to the surface. It is interpreted that the broad hyperspectral anomaly is representative of a dispersed area of strong hydrothermal clay minerals, and that within this defined area Rex interprets that there exists further breccia bodies and shallow disseminated gold mineralisation.

Drill Hole Number	From (m)	To (m)	Down-hole Length (m)	True Width (m)	Average Gold Assay (g/t)
HR21-001	18.3	123.5	105.2	95	0.55
including	70.1	83.8	13.7	12	1.77
HR21-002	9.1	68.6	59.5	58	0.38
HR21-003	134.1	173.7	39.6	35	0.36
HR21-004	13.7	21.3	7.6	6.6	0.29

Table 2: Summary of composited gold intersections from recent RC drilling at Bells. Estimated true widths are adjusted from the down-hole length based on the difference between the dip of the drill hole intersection and the interpreted geometry of the gold mineralisation.

This announcement has been authorised for release by the Company's Chief Executive Officer.

For more information about the Company and its projects, please visit our website https://www.rexminerals.com.au/ or contact:

Kay Donehue

Company Secretary

- T 1300 822 161 or +61 3 9068 3077
- E 'rex@rexminerals.com.au'

Media and Investor Relations: Gavan Collery

- T +61 419 372 210
- E 'gcollery@rexminerals.com.au'

COMPETENT PERSON'S STATEMENT

The information in this announcement for the Hog Ranch Property that relates to Exploration Results, Exploration Targets or Mineral Resources is based on, and fairly reflects, information compiled by Mr Steven Olsen who is a Member of the Australasian Institute of Mining and Metallurgy and an employee of Rex Minerals Ltd. Mr Olsen has sufficient experience which is relevant to the style of mineralisation and type of deposit under consideration and to the activity which he is undertaking to qualify as a Competent Person as defined in the 2012 Edition of the 'Australasian Code for Reporting of Exploration Results, Mineral Resources and Ore Reserves'. Mr Olsen consents to the inclusion in the report of the matters based on his information in the form and context in which it appears.

Forward-Looking Statements

This announcement contains "forward-looking statements". All statements other than those of historical facts included in this announcement are forward-looking statements. Where the Company expresses or implies an expectation or belief as to future events or results, such expectation or belief is expressed in good faith and believed to have a reasonable basis. However, forward-looking statements are subject to risks, uncertainties and other factors, which could cause actual results to differ materially from future results expressed, projected or implied by such forward-looking statements. Such risks include, but are not limited to, gold and other metals price volatility, currency fluctuations, increased production costs and variances in ore grade or recovery rates from those assumed in mining plans, as well as political and operational risks and governmental regulation and judicial outcomes. The Company does not undertake any obligation to release publicly any revisions to any "forward-looking statement".



JORC Code, 2012 Edition – Table 1 Report

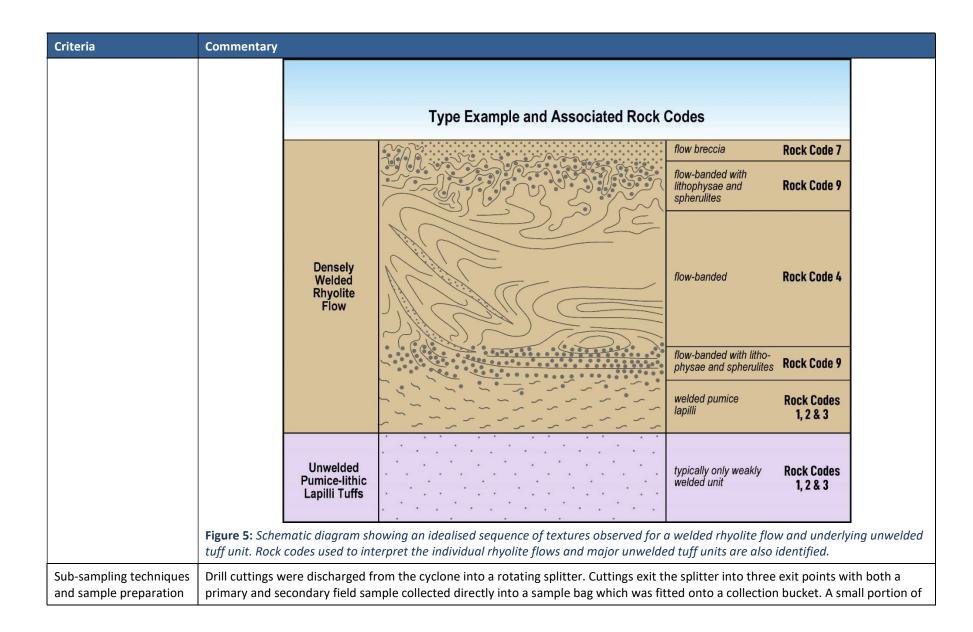
Section 1 Sampling Techniques and Data

Criteria	Commentary
Sampling techniques	Sample intervals were taken over 5-foot intervals (1.52m) which were collected after separation of the sample using a rotary splitter situated at the base of the cyclone. The sample was split into three exit points for the following: primary sample, duplicate sample and remaining rejected material, from which a sample of rock chips were collected for geological logging. Water is injected at the head of the drill string at the hammer to supress dust.
	The individual drill rod length is 10 feet. After the addition of a new drill rod (after the collection of two 5-foot samples) the total return column is flushed to prevent spill over and contamination into subsequent samples down the drill hole. The rods would routinely be held static and flushed for a period of 4 to 5 minutes after the addition of each drill rod. The time taken to flush the return column is considered more than adequate to prevent contamination for subsequent samples given the relatively short total length of all the drilling completed in the reported RC drilling program.
	Regular standards and blanks, including pulp standards and unrecognisable waste rock blanks, were routinely placed throughout the samples for each drill hole. A review of the results from all standards and blanks did not identify any evidence that there was contamination between samples as a result of the sampling techniques conducted at the drill rig. Sample weights collected as the primary sample typically exceeded 2.0kg which were subsequently pulverised to produce a 30g charge for fire assay at the laboratory.
Drilling techniques	Drilling was completed using Reverse Circulation (RC) drilling utilising double wall drill pipe, interchange hammer and 4¾ inch hammer bits to drill and sample the rock formation.
Drill sample recovery	Drill sample recovery was found to be variable which is likely to be due to the effects of clay alteration, and occasionally alternating sections of harder siliceous material. With particular reference to the drill holes referenced in this announcement, approximately 3% of all samples from Bells and 10% of all samples from Airport were considered underweight (<1kg) with poor sample capture. The low weight samples are typically in clay rich zones and spread between lower-grade and some higher-grade intervals, with no defined bias relative to the gold grade.
Logging	The major rock units and alteration characteristics at Hog Ranch were identified from substantial earlier work and technical studies completed largely by Western Mining Corporation (WMC). Based on what was observed from the original paper drilling logs prior to 1986 just prior to the commencement of mining, a standard rock code and alteration code system was established for rock chip and core logging at Hog Ranch (Table 4).
	For the purpose of consistency with this earlier system, the 2021 RC drilling program also adopted the same logging system for entry into the Hog Ranch database.



Criteria	Commentary					
		le legend for drill hole l of the drill hole databa		ecorded from 1986 u	o to 1991 by Wester	n Hog Ranch and WMC, w
	Rock Code	Definition	Alteration Code	Definition	Oxidation Code	Definitioin
	1	Lithic tuff/clastic	1	Silicified	Blank	Oxidised
	2	Pumice rich tuff	2	Bleached silica	0	Unoxidised
	3	Ash fall tuff	3	Argillic	1	Oxidized Breccia
	4	Laminated tuff	4	Opaline	2	Unoxidised Breccia
	5	Tuff/rdd qtz grains	5	Sponge	3	Oxidised qtz sul
	6	Tuff w/quartz eyes	6	Silica rich w/clay	4	Unoxidized qtz sul
	7	Basal bx	7	Clay rich /silica		
	8	Clay	8	Bleached argillic		
	9	Spheroidal tuff	9	Unaltered		
	the major flow The typical tex	v banded units.	lite flow and unweld	ed tuff units from wit	nin the Cañon Rhyoli	ne the broad boundaries b ite can be characterised as identified in Figure 5.

REX





Criteria	Commentary						
	the rock chips for each 5-foot interval was placed into chip trays for record keeping and geological logging. This process was repeated for each interval, with the sample bags replaced after each 1.52m (5 feet) interval.						
	After collection of the samples and drying at the laboratory (American Assay Laboratory ("AAL") in Sparkes, Reno), the samples were initially crushed to 70% passing 2mm before separation of a 250gm sample using a riffle splitter.						
	The crushed 250gm sample was pulverised to better than 85% passing 105 microns and a 30g pulp sub sample was used for the analysis.						
Quality of assay data and laboratory tests	The gold assay information was completed by AAL. AAL are accredited by the Standards Council of Canada (SCC) for specific tests listed in their Scopes of Accreditation to ISO/IEC 17025:2017.						
	The analysis used for all the reported gold assays was fire assay with an ICP-OES finish.						
	American Assay Laboratory (AAL) in Sparkes, Nevada routinely include its own CRM's, blanks and duplicates within each batch of samples. In addition, Rex inserted a large number of its own QA/QC check samples within each batch of samples.						
Verification of sampling and assaying	The RC drilling program included a large number (over 10% of all samples) of QA/QC check samples that were placed throughout the samples. The QA/QC data included a 0.88g/t pulp standard, a 0.41g/t pulp standard, a blank pulp standard and a barren rock (unrecognisable) all spread throughout each sample submission.						
	All QA/QC samples were returned within reasonable error limitations and there was no evidence to suggest that the assay results contained any contamination or systematic errors in either the sampling process or the assaying process at the laboratory.						
Location of data points	Drill hole collar co-ordinates are recorded in UTM NAD83 (Zone 11N) within the Hog Ranch database. After completion of each drill hole, a labelled tag was left at the drill collar position for subsequent survey pick up of the actual collar location.						
	All drill collars from the 2021 drilling program were located using a Trimble ProXRT2 dual frequency L1/L2 GPS receiver capable of 10cm/4in accuracies. Data collected is post processed using GPS data files from the UNAVCO, Vya Nevada base station located approximately 18 miles from the project site. Accuracy based on the distance from the base station is estimated at 20cm.						
Data spacing and distribution	Data spacing down hole is consistent with all the historical RC drilling at 5 feet (1.52m). At Bells, the reported drilling program was at specific locations designed to confirm the extensions of a potential gold mineralisation at with the shallow historical drill hole spacing at typically less than 25m and the deeper drill holes with drill hole spacing ranging from 50m to 100m. At Airport, the drilling was designed to test new features that were 100m to 300m away from the current known gold mineralisation.						
Orientation of data in relation to geological structure	The bulk of the gold mineralisation is interpreted to be horizontal, with some minor vertical structures that act as the "feeder" structures for the gold mineralisation and can also be mineralised. Most of this historical drilling information is based on vertical drill holes which is appropriate for the dominant horizontal and disseminated gold mineralisation, but at a very poor orientation for the occasional vertically orientated gold bearing structures.						



Criteria	Commentary
	The 2021 RC drilling at Airport and Bells reported in this release was completed at an average dip of 60-degree (<u>+</u> 5 degrees) angle to accommodate the presence of largely horizontally dispersed gold mineralisation and occasional gold intersection that relate to a narrow vertical structure.
Sample security	The Hog Ranch Property is in a remote location with no other people present during the drilling program other than the supervising geologist, and the drilling crew. The drill samples were all collected and placed on the ground at each respective drill hole under the supervision of Rex's Geologist. At the end of the program, the samples were collected and placed directly into a sample collection truck under the custody of the independent laboratory, AAL in Sparkes, Nevada.
	Based on the known chain of custody of the samples and generally low-grade nature of the drilling results, there is no evidence to suggest that any of the samples were interfered with.
Audits or reviews	No audits or reviews were commissioned for the reported RC drilling program.



Section 2 Reporting of Exploration Results

Criteria	Commentary							
Mineral tenement and land tenure status	The Project is made up of 1,035 unpatented mining claims located in Washoe County, Nevada. The underlying title is held in Platoro West Incorporated (Platoro) and Nevada Select Royalty Inc. The claims are subject to an underlying agreement between Platoro, Nevada Select Royalty Inc and Hog Ranch Minerals Incorporated. The agreement provides full operational control of the Project to Hog Ranch Minerals Inc., with a series of minimum expenditure and activity commitments required to keep the agreement and the option to acquire 100% of Hog Ranch in good standing.							
	In August 2019, Rex purcha has 100% ownership of the		-	s purchase of the	private company	Hog Ranch Group, which in tu	rn	
	The mining claims at Hog R	anch are located o	n open public land m	anaged by the Bu	reau of Land Man	agement (BLM).		
Exploration done by other parties	and Royal Resources ultimative heap leach methods under After approximately 18 mo 1988. WMC commenced a and further detailed studie rehabilitation commenced production and geological (1996) – see Table 5.	pmpany to actively g proposals. A cons ately provided the the name of West nths of production significant explora s during the life of soon after the min information that w	pursue the gold pote fortium made up of W funding to commence ern Hog Ranch Inc. a, the Project was sub ation effort, drilling of the operation which ing operations cease ras obtained during the the historical produce	ntial at Hog Ranch Vestern Goldfields e gold production sequently sold to ver 1,600 RC holes continued until 19 d, all of which was ne mining operatio	n, leading to some , Geomax (parent at Hog Ranch in 1 WMC, who purch s, a series of addit 991. Residual gold s completed by 19 ons was later sum		arly s	
	Deposit/Resources	Tons (Mt)	Tonnes (Mt)	Gold (oz/ton)	Gold (g/t)	Comments		
	Bells	1.18	1.07	0.041	1.4	Found first, mined last		
	East Deposit	1.00	0.91	0.038	1.3			
	Krista Deposit	4.64	4.21	0.036	1.23	Largest deposit		
	Geib Deposit	1.28	1.16	0.033	1.13			
	139 Deposit	0.23	0.21	0.028	0.96	Local visible gold		
	West Deposit	0.17	0.15	0.045	1.54			
	TOTAL	8.5	7.7	0.036	1.23			



	Post-mining explorers at Hog Banch have had small exploration campaigns relative to the exploration effort that preceded and was								
	Post-mining explorers at Hog Ranch have had small exploration campaigns relative to the exploration effort that preceded and was ongoing during the mining period. Cameco was the first company to look in more detail under the cover rocks to the west towards an earlier discovery called the Airport Zone. Cameco's drilling effort did intersect significant gold mineralisation and proved the evidence for further potential of shallow gold mineralisation at Hog Ranch under the cover rocks on the western side of the property.								
	The next series of exploration efforts changed focus towards the potential for vein hosted gold mineralisation at greater depths underneath the shallow lower-grade gold that was the focus of earlier exploration and mining. This led to a number of companie starting with Seabridge and followed by Romarco and then ICN, all of which completed some further mapping, data compilations subsequent diamond and RC drill testing.								
	The latest exploration effort prior to the acquisition of the Project by Rex was two (2) lines of 2D seismic, completed by Hog Ranch Minerals Inc., which were completed as a precursor to a planned 3D seismic survey, again in an attempt to uncover the location o potential high-grade vein hosted gold mineralisation at depth.								
Geology	The geological setting, alteration and characteristics of the gold mineralisation defined at Hog Ranch all provide strong evidence that Hog Ranch is a low sulphidation epithermal style of deposit which formed close to the surface (Figure 6).								
	GEOTHERMAL SYSTEM SO2, H2, GO2, H2, GO								

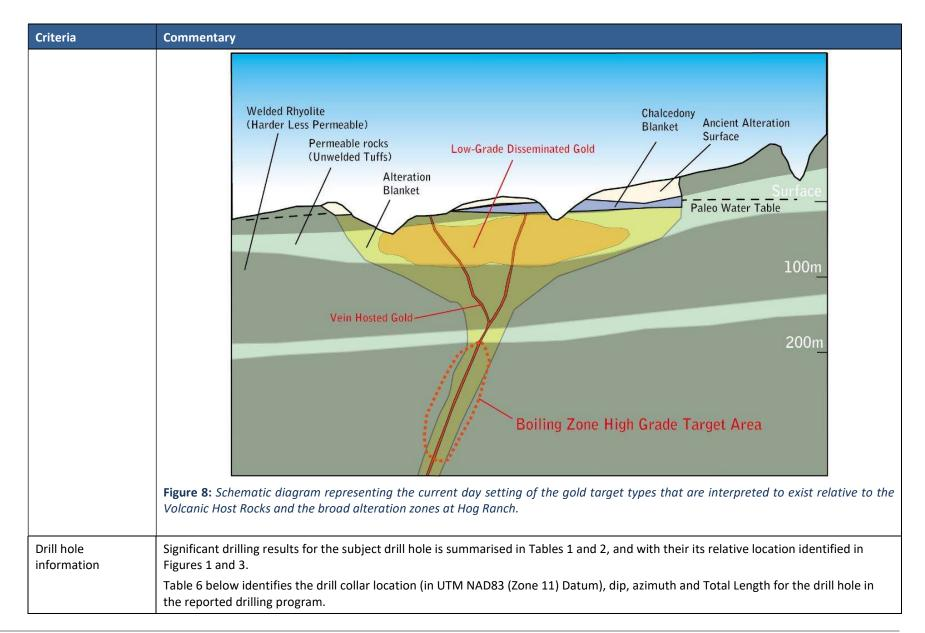


Criteria	Commentary							
	Large zones of advanced argillic alteration, and horizontal layers of quartz ("Chalcedony Blanket") as defined in Bussey, 1996 and which can still be observed in the field today, indicate that the gold deposits were formed very close to a paleo water-table (Figure 7). In addition, evidence from fluid inclusion work indicates that the shallow gold mineralisation at Hog Ranch formed very close to the paleosurface at the time that the gold mineralisation was deposited. The fluid inclusion work also implies a depth of formation to be less than 200m from the paleosurface, with approximately 100m of erosion of the paleosurface to the current topography also implied							
	from modelling of the data obtained from the fluid inclusion work (Bussey, 1996). Within the northern mineralised zone and within the series of historical open pits, it was noted that the alteration and gold mineralisation was more favourably emplaced along more permeable unwelded tuff rocks. The unwelded tuff units, where present close to the historical surface, have created a favourable environment for the formation of an extensive shallow "blanket" of beddir parallel gold mineralisation.							
	Radinite #/- alunite #/- native 5 - opaline dica (steam-hazted alteration) Weter table Chalcedony Binnet Disseminated gold Vein hosted gold Vein hosted gold Vein hosted gold Chiorite-calcite +/- epidoate Chiorite-calcite +/- epidoate							
	Figure 7: (modified after Hedenquist et al., 2000) Schematic representation of the boiling zones within a low sulphidation epithermal deposit of the type interpreted to be similar to how the gold mineralisation formed at the Hog Ranch Property.							



Criteria	Commentary
	The hydrothermal fluids that have resulted in both the alteration and gold mineralisation are interpreted to have been linked to a deep-seated source via a series of faults which acted as the plumbing system required to bring the mineralising fluids up to the paleosurface at Hog Ranch. This model of emplacement and formation for shallow epithermal gold mineralisation is similar to many epithermal deposits worldwide as documented by many authors (ie. White and Hedenquist, 1995; Hedenquist, et al., 2000; Sillitoe; R. H., 1993, Corbett, 2002) (Figure 7).
	Some variations exist at Hog Ranch compared to the genetic model postulated in Figure 5 which is largely due to the physical characteristics of the host rocks. One key feature at Hog Ranch is that the shallow gold mineralisation has permeated more favourably along the unwelded tuff horizons at a position which is within 100m vertically beneath the paleo water-table.
	In addition, a separate target type is interpreted to exist in association with quartz-adularia veins at depth, within an interpreted boiling zone where very high-grade gold mineralisation may have developed. The position for this target type is speculated to exist at a depth of over 200m beneath the paleo water-table and down to a limited, but undetermined depth.
	Since the deposition of gold, surface weathering effects have cut into the current landscape and exposed parts of the large alteration system associated with the gold forming event at Hog Ranch.
	As represented in Figure 8, the geological model for the gold mineralisation types at Hog Ranch details two major deposit types, based on the current level of understanding.
	 Extensive shallow and low-grade gold mineralisation within 100m of the paleo water-table, which has favourably extended along the more porous unwelded tuff units; and
	2. Higher-grade quartz-adularia vein hosted gold mineralisation within feeder structures underneath this large system, which would have most likely developed at over 200m beneath the current day surface over a position known as the boiling zone.







Criteria	Commentary						
	Table 6: Drill	Hole location infor	mation (UTM NAD83 (Zo	one 11N) Co-ordinate S	ystem)		
	Drill Hole Number	Easting	Northing	Elevation (m)	Dip	Azimuth	Total Length
	HR21-001	291585.47	4554196.54	1866.91	-55	70	208.8m (685ft)
	HR21-002	291825.14	4554225.98	1901.77	-62	90	202.7m (665ft)
	HR21-003	291692.76	4554347.12	1876.31	-60	270	201.7m (660ft)
	HR21-004	291873.57	4554288.25	1899.29	-90	40	249.9m (820ft)
	HR21-005	291103.68	4554213.88	1773.92	-50	90	201.7m (660ft)
	HR21-006	291120.28	4554165.11	1778.06	-50	90	210.3m (690ft)
	HR21-007	291119.43	4554163.07	1777.97	-50	135	150.9m (495ft)
	HR21-008	290238.02	4561369.41	1644.07	-60	90	250m (820ft)
	HR21-009	290207.13	4561209.45	1650.87	-60	90	170.7m (560ft)
	HR21-010	290208.95	4561081.66	1654.52	-60	90	224m (735ft)
methods Relationship between mineralisation widths and intercept lengths	grades where geological continuity of the gold mineralisation is interpreted. The drilling information reported has an average dip of 60 degrees. The general orientation of the interpreted gold mineralisation is predominantly horizontal with an estimated true width of approximately 86% of the down hole width. Some structures are also interpreted to have a vertical orientation which has a slightly lower true width of 50% relative to the down hole intercept lengths. Figure 2 shows a representation of the gold mineralisation relative to the dip of the drill holes.						
Diagrams	See Figures 1	to 4 for summary r	epresentation of the drill	ing results pertaining to	o this an	nouncement.	
Balanced reporting	All drilling res	sults have been rep	orted in full.				
Other substantive exploration data	Hog Ranch Property has been the subject of extensive exploration and historical drilling, predominantly over the period from 1981 through to 1997, in addition to a period of historical mining from 1989 to 1991. Rex has reported drilling information from work completed in 2019 and 2020 by the Company in earlier announcements, including a summary of the historical drilling information which was reported in a recent Mineral Resource announcement published on 2 September 2019.						
Further work		-	able drilling information ong strike. Further RC dril				urther gold minerali