

DRILLING IDENTIFIES POTENTIAL EXTENSION TO TITANIUM-RARE EARTH MINERALISATION AT CODA CENTRAL

HIGHLIGHTS:

- Six auger holes completed at CODA Central for a total of 121m, targeting ferruginous (red) kamafugite saprolite
- 107 samples, including QA/QC controls, submitted to SGS Laboratory for geochemical analysis
- Assay results expected by late July 2025
- 270kg composite sample undergoing metallurgical testing
- Magnetic separation and mineral characterisation studies in progress at CIT Senai, Belo Horizonte

Enova Mining Limited (ASX: ENV) (**Enova** or the **Company**) is pleased to announce auger drilling is progressing at its CODA Central Project in Minas Gerais, Brazil, with six holes completed for a total of 121 metres. Drilling reached depths of up to 26 metres and intersected ferruginous kamafugite saprolite, consistent with lithologies known to host titanium and rare earth element (REE) mineralisation in the region. The program aims to define near-surface mineralised zones and generate high-resolution geochemical data to support the next phase of exploration and metallurgical evaluation.

CEO / Executive Director Eric Vesel commented: "Our auger drilling at CODA Central is progressing well and continues to enhance our understanding of the saprolite's potential to host titanium and rare earth mineralisation. The commencement of metallurgical test work at leading laboratories represents an important step in defining low-cost processing options and advancing the project's development potential."

Enova has collected 107 samples, including QA/QC controls, prepared, packed and submitted to SGS Laboratory for chemical analysis. The results will provide critical geochemical insights to support the ongoing evaluation of potential titanium and REE mineralisation at CODA Central, with assays expected by late July 2025.

Metallurgical testing is underway on a 270kg composite sample at Mineral Technologies in Brisbane to assess processing options for REE and titanium minerals. CIT Senai in Belo Horizonte is completing magnetic separation, particle size analysis and mineral characterisation to support process development.



Hole highlights are detailed in Table 1.

Drilling Type	Drill holes	Metreage		
Reverse Circulation	6	297 m		
Auger	6	121 m		
Total	12	418 m		

Table 1: Drilling in CODA central

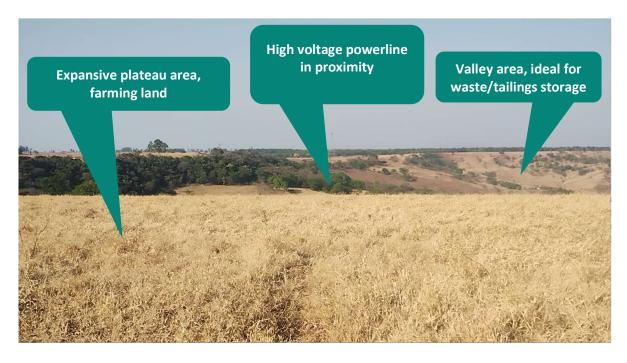


Figure 1: CODA Central tenements: showing pastureland with sub-surface REE and Titanium mineralisation (Photo taken during ENV Senior team visit)

Saprolitised kamafugite profile highlighting potential REE mineralisation

CODA Central has a well-exposed profile of deeply saprolitised kamafugite at CODA Central (Figure 2), characterised by its reddish-brown weathered surface and vertical zoning of clay-rich material. This highly weathered ultramafic rock is a key lithology of interest due to its potential to host near-surface, clay-hosted rare earth element (REE) mineralisation. The visible layering and friable nature of the saprolite suggest favourable conditions for auger drilling and subsequent beneficiation, supporting the project's ongoing geochemical and metallurgical assessment.





Figure 2: Saprolitised outcrop of kamafugite in CODA Central.

Strategic auger drillhole locations targeting REE-bearing saprolite at CODA Central

Auger hole collar locations across the CODA Central Project area highlight the spatial distribution of completed drillholes targeting ferruginous saprolitic kamafugite (Figure 3). The drill sites were strategically positioned to test near-surface rare earth element (REE) mineralisation within the weathered profile of the Patos Formation. The layout reflects a systematic approach to initial sampling, providing valuable lithological and geochemical data to guide further drilling and delineation of high-priority REE zones across this emerging exploration frontier.



MINING LIMITED



Figure 3: Exploration team drilling at CODA Central. Auger hole CDC-AD-0001.



Figure 4: Auger drilling in CODA Central. Auger drill site over kamafugite saprolite - CDC-AD-0002



Figure 5. Kamafugite red saprolite with REE an TiO₂ mineralisation in CODA Central - CDC-AD-0002



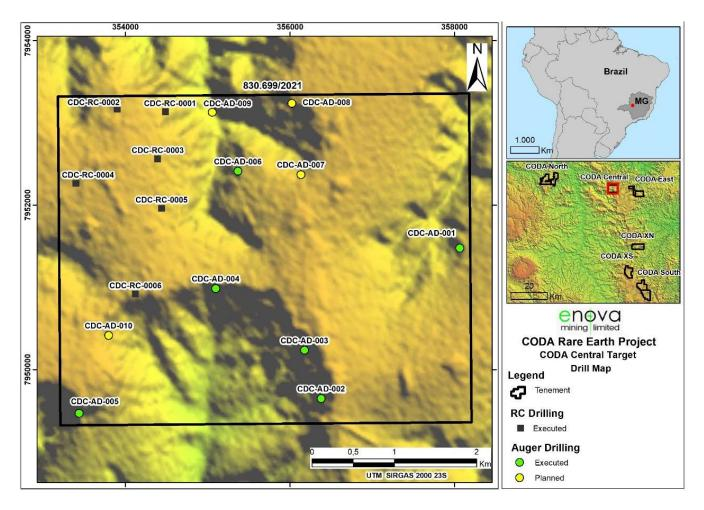


Figure 6: CODA Central drilling map

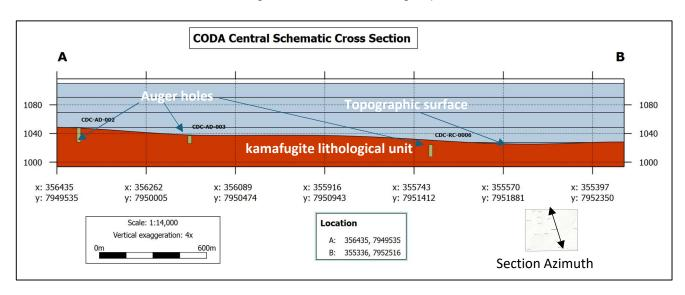


Figure 7: Schematic Cross Section CODA Central Auger Holes (NNW-SSE)



In Figure 7, a schematic cross section shows auger holes ended in kamafugite lithostratigraphic unit. This signifies potential mineralisation is open in depth upto the underlying lithological unit and along strike.

Next steps

Drilling will continue to expand near-surface coverage and refine geological understanding.

Assay results will be interpreted alongside lithological data to evaluate REE distribution and target highpriority zones. Additional metallurgical test work will refine processing strategies for the ferruginous kamafugite saprolite.

Tenements/Permits

The CODA tenements are currently registered to RBM Consultoria Minera Ltda. Applications for transfer to Enova are in progress with ANM, with completion expected soon. A summary of the CODA tenements is provided in Table 2.

Project Area	Licence ID	Area (ha)	Status	Ownership
CODA South	830691/2021	1,992.75	EXPLORATION LICENSE	RBM CONSULTORIA MINERAL LTDA
CODA South	830698/2021	1,997.40	EXPLORATION LICENSE	RBM CONSULTORIA MINERAL LTDA
CODA Central	830699/2021	1,999.80	EXPLORATION LICENSE	RBM CONSULTORIA MINERAL LTDA
CODA East	830737/2021	1,999.51	EXPLORATION LICENSE	RBM CONSULTORIA MINERAL LTDA
CODA North	831369/2020	1,997.69	EXPLORATION LICENSE	RBM CONSULTORIA MINERAL LTDA
CODA North	831381/2020	1,537.62	EXPLORATION LICENSE	RBM CONSULTORIA MINERAL LTDA
CODA XS	831388/2020	1,999.64	EXPLORATION LICENSE	RBM CONSULTORIA MINERAL LTDA
CODA XN	831598/2020	1,796.84	EXPLORATION LICENSE	RBM CONSULTORIA MINERAL LTDA
	Total	15,321.25		

Table 2: CODA project group tenements Minas Gerais, Brazil



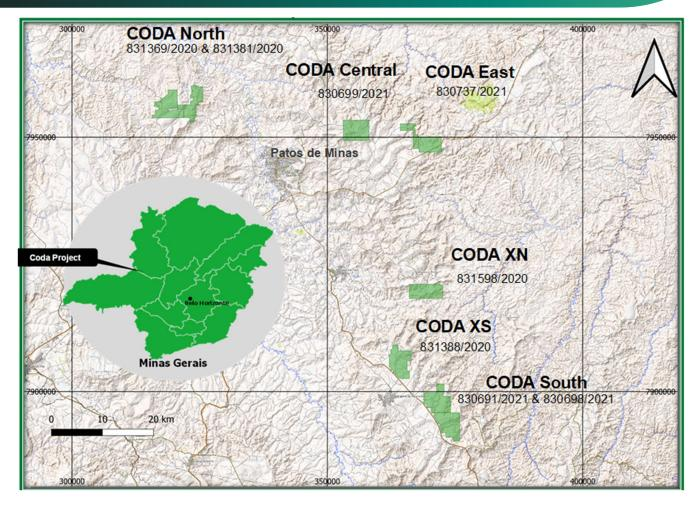


Figure 8: The CODA REE project tenements (100% ENV) Minas Gerais, Brazil

Brazil: A tier-one mining jurisdiction supporting long-term growth

Brazil offers a stable, low-risk environment for mining investment, underpinned by a well-established and globally competitive resources sector. As a top exporter of iron ore, gold, bauxite, lithium, rare earths and more, Brazil and particularly the states of Minas Gerais and São Paulo recognise mining as a cornerstone of economic development.

The country boasts investor-friendly policies, with no government ownership mandates, minimal interference, and a progressive regulatory framework encouraging exploration and new project development. Brazil's attractive cost structure, highly skilled workforce, advanced mining services sector, and robust infrastructure including proximity to key cities further enhance its status as a prime destination for resource investment.

Other projects

Enova is currently working on mineral characterisation, REE and titanium beneficiation test work for the CODA project (Minas Gerais).

Enova plans further geological investigation programme at East Salinas, as follow up on high-grade rareearth rock chip samples areas of Naked Hill and Bald Hill outcrop areas, which had been recently



announced in June. Petrographic analysis of the samples is in progress at the Geosciences Institute of University of São Paulo. "Sighter" metallurgical test work has commenced using rock chip samples at CIT Senai laboratory in Belo Horizonte. Test work includes comminution, assessing work-index and heavy mineral liberation, heavy liquid separation and heavy mineral concentration upgrading. This will provide insight of metallurgical process in advance of drilling.

The Charley Creek project process plant optimisation test work is complete. The Company and IHC Brisbane are assessing the results, recommendations and next steps. Further field exploration for the project awaits permit approvals.

The Company is actively reviewing new projects and business opportunities as they arise.

The market will be kept appraised of developments, as required under ASX Listing Rules and in accord with continuous disclosure requirements.

ENDS

The announcement was authorised for release by the Board of Enova Mining Limited.

For more information, please contact:

Eric Vesel

Enova Mining Limited *CEO / Executive Director*

eric@enovamining.com

Kristin Rowe

NWR Communications

kristin@nwrcommunications.com.au



About Enova Mining

Enova Mining is a critical minerals exploration and development company with a strategic portfolio of projects across Brazil and Australia, targeting the growing global demand for rare earth elements and battery metals.

The Company's key projects include:

- The Coda Group of Projects prospective for clay-hosted rare earth elements (REE).
- The Poços de Caldas Project a promising ionic adsorption clay REE opportunity.
- The Charley Creek Project prospective for alluvial rare earths, rubidium, and uranium.
- **The Lithium Valley Projects** including East Salinas, Caraí, Santo Antônio do Jacinto, and Resplendor, all considered prospective for lithium and rare earth elements.

Enova is focused on advancing these high-potential assets through systematic exploration and development to support the global transition to clean energy technologies.

Competent Person Statement

The information related to Exploration Targets and Exploration Results is based on data compiled by Subhajit Deb Roy, a Competent Person and Chartered Member of The Australasian Institute of Mining and Metallurgy. Mr Deb Roy is currently working as Exploration Manager with Enova Mining. Subhajit has sufficient experience that is relevant to the style of mineralisation and type of deposits under consideration and to the activity being undertaken to qualify as a Competent Person as defined in the 2012 Edition of the Australasian Code for Reporting of Exploration Results, Mineral Resources and Ore Reserves. Subhajit consents to the inclusion in presenting the matters based on his information in the form.

Forward-looking statements

This announcement contains forward-looking statements which involve several risks and uncertainties. These forward-looking statements are expressed in good faith and believed to have a reasonable basis. These statements reflect current expectations, intentions or strategies regarding the future and assumptions based on currently available information. Should one or more of the risks or uncertainties materialise, or should underlying assumptions prove incorrect, actual results may vary from the expectations, intentions and strategies described in this announcement. No obligation is assumed to update forward looking statements if these beliefs, opinions and estimates should change or to reflect other future developments.

Precautionary Statement

The exploration results for the CODA Group of Projects are preliminary in nature and based on surface geochemical sampling, mapping, and early-stage geological interpretation. While initial data indicate the presence of anomalous mineralisation, there has been insufficient exploration to define a Mineral Resource, and it is uncertain if further exploration will result in the delineation of a Mineral Resource. All forward-looking statements, including plans for future exploration and drilling, are subject to various risks, uncertainties, and assumptions. Investors are cautioned not to place undue reliance on these early results, as actual outcomes may differ materially from those anticipated. Resource estimates remain speculative and subject to revision.

Disclaimer

This ASX announcement (Announcement) has been prepared by Enova Mining Limited ("Enova" or "the Company"). It should not be considered as an offer or invitation to subscribe for or purchase any securities in the Company or as an inducement to make an offer or invitation with respect to those securities. No agreement to subscribe for securities in the Company will be entered into on the basis of this Announcement.

This Announcement contains summary information about Enova, its subsidiaries, and their activities, which is current as at the date of this Announcement. The information in this Announcement is of a general nature and does not purport to be complete nor does it contain all the information which a prospective investor may require in evaluating a possible investment in Enova.



By its very nature exploration for minerals is a high-risk business and is not suitable for certain investors. Enova's securities are speculative. Potential investors should consult their stockbroker or financial advisor. There are many risks, both specific to Enova and of a general nature which may affect the future operating and financial performance of Enova and the value of an investment in Enova including but not limited to economic conditions, stock market fluctuations, commodity price movements, regional infrastructure constraints, timing of approvals from relevant authorities, regulatory risks, operational risks and reliance on key personnel.

Certain statements contained in this announcement, including information as to the future financial or operating performance of Enova and its projects, are forward-looking statements that: may include, among other things, statements regarding targets, estimates and assumptions in respect of mineral reserves and mineral resources and anticipated grades and recovery rates, production and prices, recovery costs and results, capital expenditures, and are or may be based on assumptions and estimates related to future technical, economic, market, political, social and other conditions; are necessarily based upon a number of estimates and assumptions that, while considered reasonable by Enova, are inherently subject to significant technical, business, economic, competitive, political and social uncertainties and contingencies; and, involve known and unknown risks and uncertainties that could cause actual events or results to differ materially from estimated or anticipated events or results reflected in such forward-looking statements.

Enova disclaims any intent or obligation to update publicly any forward-looking statements, whether because of new information, future events, or results or otherwise. The words 'believe', 'expect', 'anticipate', 'indicate', 'contemplate', 'target', 'plan', 'intends', 'continue', 'budget', 'estimate', 'may', 'will', 'schedule' and similar expressions identify forward-looking statements. All forward-looking statements made in this announcement are qualified by the foregoing cautionary statements. Investors are cautioned that forward-looking statements are not guarantee of future performance and accordingly investors are cautioned not to put undue reliance on forward-looking statements due to the inherent uncertainty therein. No verification: although all reasonable care has been undertaken to ensure that the facts and opinions given in this Announcement are accurate, the information provided in this Announcement has not been independently verified



APPENDIX A

JORC TABLE 1

Section 1 - Sampling Techniques and Data

Criteria	JORC Code explanation	Commentary
Sampling techniques	 Nature and quality of sampling (e.g. cut channels, random chips, or specific specialised industry standard measurement tools appropriate to the minerals under investigation, such as down hole gamma sondes, or handheld XRF instruments, etc). These examples should not be taken as limiting the broad meaning of sampling. Include reference to measures taken to ensure sample representivity and the appropriate calibration of any measurement tools or systems used. Aspects of the determination of mineralisation that are Material to the Public Report. In cases where 'industry standard' work has been done this would be relatively simple (e.g. 'reverse circulation drilling was used to obtain 1 m samples from which 3 kg was pulverised to produce a 30 g charge for fire assay'). In other cases, more explanation may be required, such as where there is coarse gold that has inherent sampling problems. Unusual commodities or mineralisation types (e.g. submarine nodules) may warrant disclosure of detailed 	CODA Central Project CODA Central Project site consisting of 830699/2021 tenement was sampled using a Reverse Circulation drilling. Auger Holes In Auger holes, sample was collected at 2m or 4m or longer in the unmineralised or less mineralised overburden litho-stratigraphic unit (Tertiary Sedimentary Cover) which is tertiary undifferentiated detritus and/or lateritised cover. Samples were collected at every 1m for underlying mineralised zone in Patos formation. All samples were sent for preparation to the contracted laboratory, SGS Geosol in Vespasiano, MG, Brazil. The sample was homogeneously reduced by using riffle splitter and one part is sent for assaying; other part is stored and retained or returned to Patos De Minas as umpire sample. The tertiary undifferentiated detritus cover layer (Tertiary Sedimentary Cover; Refer Table 3) has been visually differentiated from kamafugite of Patos formation by professional geologist and additionally, magnetic susceptibility test carried out by Terraplus KT10-V2 device to differentiate the ferromagnetic iron bearing kamafugite litho-unit within Patos formation from overlying and underlying formations.
Drilling	information. • Drill type (e.g. core, reverse	Auger Hole
techniques	circulation, open-hole hammer, rotary air blast, auger, Bangka, sonic, etc) and details (e.g. core diameter, triple or standard tube, depth of diamond tails, face-sampling bit or other type, whether core is oriented and if so, by what method, etc).	Auger drilling at CODA Central has been carried out using lightweight rigs designed for rapid, shallow sampling, targeting near-surface REE mineralisation within saprolitic kamafugite. Drill sites were prepared by clearing and levelling to ensure safe and efficient operations. Auger holes were typically terminated upon reaching maximum depth it can drill, ensuring focus on the mineralised saprolite horizon. This method complements deeper drilling techniques and provides high-resolution geochemical data to guide future RC and diamond drilling aimed at testing



		continuity and depth extent of mineralisation.				
 Method of recording and assessing core and chip sample recoveries and results assessed. Measures taken to maximise sample recovery and ensure representative nature of the samples. Whether a relationship exists between sample recovery and grade and whether sample bias may have occurred due to preferential loss/gain of fine/coarse material. 		Recovery in Auger Hole Every 1m sample in the mineralised strata is collected in plastic bags and weighed. Each sample averages approximately 3-5kg, which is considered given the hole diameter, material loss sticky clay content in the lithological units and the specific density of the material. The sample recovery was around 80% due to high clay content in the strata, loss of cuttings. The recovery has been estimated by visual inspection. Any sample bias due to low recovery will be determined after the assay and mineral characterisation are completed.				
Logging	 Whether core and chip samples have been geologically and geotechnically logged to a level of detail to support appropriate Mineral Resource estimation, mining studies and metallurgical studies. Whether logging is qualitative or quantitative in nature. Core (or costean, channel, etc) photography. The total length and percentage of the relevant intersections logged. 	Auger Hole Exploration A professional geologist logs the material at the project site or in the Enova's warehouse facility, describing broadly about the tertiary sedimentary cover, saprolite (upper and lower), kamafugite lithology and other relevant the lithological contacts. Other parameters including grain size, texture, and colour will be logged in detail in due course. A preliminary lithology is included in Table 4.				
Sub-sampling techniques and sample preparation	 If core, whether cut or sawn and whether quarter, half or all cores taken. If non-core, whether riffled, tube sampled, rotary split, etc and whether sampled wet or dry. For all sample types, the nature, quality, and appropriateness of the sample preparation technique. Quality control procedures adopted for all sub-sampling stages to maximise representivity of samples. Measures taken to ensure that the sampling is representative of the insitu material collected, including for instance results for field duplicate/second-half sampling. Whether sample sizes are appropriate to the grain size of the material being sampled. 	Sample Preparation Samples are weighed. Wet samples are dried for several days on rubber mats. Dried samples are screened (5mm). Samples were prepared by using riffle splitter/coning and quartering method and homogeneously reduced. Finally, a 1-2 kg sample was sent to the lab, SGS Geosol laboratory in Minas Gerais. OREAS 460 Standard Reference Material, Blanks and Duplicates were used for QA/QC purposes are inserted approximately every 20 samples using quarter core for QA/QC procedures The samples were placed in labelled plastic bags and in the process of dispatching to SGS Geosol laboratory in Vespasiano. Sample Preparation in SGS Laboratory At the lab, SGS-Geosol commercial laboratory, in Vespasiano, the samples are dried at 60° or 105° C, 75% material crushed to a nominal 3mm using a jaw crusher before being split using Jones riffle splitter for pulverising. The aliquots are pulverised to a nominal >95% of 300g passing 150 micron for which a 100g sample is then selected for analysis. A spatula is used to sample from the pulverised sample for digestion. Quality Control The laboratory follows strict quality control procedures, ensuring the accuracy and precision of the assay data. Internally, the laboratory uses duplicate assays, standards, and				



		blanks to maintain quality.				
Quality of assay data and laboratory tests	 The nature, quality and appropriateness of the assaying and laboratory procedures used and whether the technique is considered partial or total. For geophysical tools, spectrometers, handheld XRF instruments, etc, the parameters used in determining the analysis including instrument make and model, reading times, calibrations factors applied and their derivation, etc. Nature of quality control procedures adopted (e.g. standards, blanks, duplicates, external laboratory checks) and whether acceptable levels of accuracy (i.e. lack of bias) and precision have been established. 	Samples are analysed at the SGS Geosol laboratory in batches of approximately 50 samples including control samples (duplicate, blank, and standards). Industry standard protocols are used by SGS-Geosol to prepare samples for analysis. Samples are dried, and a sub sample of 300g was pulverised. For rare earth element analysis, samples are prepared with lithium/Metaborate fusion and are analysed by Inductively Coupled Plasma Mass Spectrometry (ICP-MS) or Inductively Coupled Plasma Optical Emission Spectrometry (ICP-OES). SGS Geosol detection limits of major oxides and minor and trace elements are given below 3.1) ICPBSA Determinação por Fusão com Metaborato de Litio - ICP OES AZOS 30:1-75 (%) Rão 10:1-20 (%) P2OS 001-20 (%) MgQ 001-100 (%) Mg 000-100 (%) Mg 0				
Verification of	• The verification of significant	Enova's professional geologist team led by Fernando Moya, has				
sampling and	intersections by either independent	reviewed the data collated and compared it with electronic copies				
assaying	or alternative company personnel.The use of twinned holes.	to verify the accuracy. Assay data, in electronic form, is checked to verify the data files are correctly handled in spreadsheets where				
	 Documentation of primary data, 	calculations are needed.				
	data entry procedures, data	Field geological data was recorded in the field notebook and then				
	verification, data storage (physical	are being typed into a spreadsheet for subsequent import to a				
	and electronic) protocols.	database.				
	 Discuss any adjustment to assay data. 	Samples were submitted to SGS laboratory and assay results are expected by third week of July 2025.				
Location of data points	 Accuracy and quality of surveys used to locate drill holes (collar and down-hole surveys), trenches, mine workings and other locations used 	The Auger hole point locations were picked up using a Garmin handheld GPS. Datum for all sitework is considered SIRGAS 2000, Zone 23 South or WGS 84 UTM Zone 23J (Appendix 1, Table 3). The error in the handheld GPS is around ±3m.				
	in Mineral Resource estimation. • Specification of the arid system	This universal grid system facilitates consistent data interpretation				
	 Specification of the grid system 	and integration with other geospatial datasets.				



Data spacing and distribution	 Used. Quality and adequacy of topographic control. Data spacing for reporting of Exploration Results. Whether the data spacing and distribution is sufficient to establish the degree of geological and grade continuity appropriate for the Mineral Resource and Ore Reserve estimation procedure(s) and classifications applied. Whether sample compositing has been applied. 	The locations of collar of Auger hole points are listed in the Appendix -B Table 3 and shown in Figure 6. Topographic Control: No topographic survey was conducted so far. The average spacing between adjacent sample points are variable, varied according to the location of nearest contact of the patos formation from the topographic surface. The spacing is appropriate to the scale of tenements and variation in geology of zoned complex. No Mineral Resource and Ore Reserve Estimation was undertaken. Compositing: The samples have been prepared for every 1m within potential mineralised zone based on visual estimation. In the unmineralized zone samples have been composited for 2-4 meters. No assay data has been received. Hence no data compositing is applied.
Orientation of data in relation to geological structure	 Whether the orientation of sampling achieves unbiased sampling of possible structures and the extent to which this is known, considering the deposit type. If the relationship between the drilling orientation and the orientation of key mineralised structures is considered to have introduced a sampling bias, this should be assessed and reported if material. 	Mineralisation is moderately flat lying. The drillholes are vertical, which is closely perpendicular to mineralised horizons. Vertical drillholes are considered appropriate due to the characteristics of the deposit. The deposit is saprolitised resulting in supergene enrichment. This kind of deposit is typically extended horizontally with a relatively less variable thickness and stratabound. There is no evidence that the drilling orientation has introduced any sampling bias regarding the critical mineralised structures. The drilling orientation is well-aligned with the known geology of the deposit, ensuring accurate representation and unbiased sampling of the mineralised zones. Any potential bias due to drilling orientation is considered negligible in this context.
Sample security	The measures taken to ensure sample security.	All samples collected by field technicians were meticulously packed in labelled plastic bags. They were then transported directly to the SGS-GEOSOL, Vespasiano in Minas Gerais, Brazil. The samples were secured during transit to prevent tampering, contamination, or loss. A chain of custody was maintained from the field to the laboratory, with proper documentation accompanying each batch to ensure transparency and traceability throughout the sampling process. Utilising a reputable laboratory further ensures the security and integrity of the assay results.
Audits or reviews	 The results of any audits or reviews of sampling techniques and data. 	The site is attended by Enova's Brazilian Professional Geologists team to inspect drilling and sampling procedures, verify survey methods, inspect the storage shed, verification geological records, review QAQC procedures and review the geologic model. The competent person visited CODA project sites on 15-17 September 2024.



Section 2 - Reporting of Exploration Results

Criteria	JORC Code explanation	Commentary
Mineral	• Type, reference name/number,	The tenements are currently owned by RBM Consultoria Minera
tenement and	location and ownership including	Ltda, which have transfer application of all tenements to Enova.
land tenure	agreements or material issues	The transfer requests are being processed by ANM and Enova expects to be completed soon. A summary of the CODA
status	with third parties such as joint	tenements is provided in the table 2. Details of the CODA
	ventures, partnerships, overriding	tenements are provided in the Figure8.
	royalties, native title interests,	The drilling is completed in CODA Central area consisting of tenements 830699/2021.
	historical sites, wilderness or	All exploration licenses extensions of CODA project are currently
	national park and environmental	approved by ANM.
	settings.	
	The security of the tenure held at	
	the time of reporting along with	
	any known impediments to	
	obtaining a licence to operate in	
	the area.	
Exploration done	Acknowledgment and appraisal of	No other party drilled CODA central earlier. Enova published the
by other parties	exploration by other parties.	drill results of 6 RC holes in a previous ASX announcement dated 2 April 2025.
Geology	Deposit type, geological setting	The prospective geological unit present in the CODA project
	and style of mineralisation.	areas including CODA North and CODA Central, is composed of the Patos formation. It formed during the Upper Cretaceous
		period, when a massive volcanic event occurred in the western
		part of Minas Gerais state. The volcanic activity exhibited both
		effusive (lava flows) and explosive (pyroclastic deposits)
		eruptions. The predominant rock type in this formation is kamafugite, which is classified as an alkaline-ultramafic rock.
		High-grade REE are also further enriched in this formation by
		saprolitisation.
		The prospective unit consists of a horizontal bed of kamafugite,
		which is 40 metres thick on an average, overlain by overburden that varies from 0 to 50 metres. Weathering processes with thick
		clay zones are prevalent throughout this profile, leading to the
		accumulation of REE closer to the upper part of the formation.
		The rocks within this formation are predominantly soft and
		friable, with an extremely fine particle size. These characteristics are considered advantageous for the exploration of Clay hosted
		REE deposits.
		The data and information of about the drillholes are given below,
		Total number of Auger holes completed 6 nos in CODA Central (Table 3).



Drill hole Information

- A summary of all information material to the understanding of the exploration results including a tabulation of the following information for all Material drill holes:
- easting and northing of the drill hole collar
- elevation or RL (Reduced Level elevation above sea level in metres) of the drill hole collar
- dip and azimuth of the hole
- down hole length and interception depth
- hole length.
- If the exclusion of this information is justified on the basis that the information is not Material and this exclusion does not detract from the understanding of the report, the Competent Person should clearly explain why this is the case.

The data and information of about the Auger hole points are including easting, northing, elevation and dip, azimuth, downhole length of the collar points are given in the Appendix B Table 3 A preliminary litholog is listed in Table 4

The assay results have not been received yet.

Data aggregation methods

- In reporting Exploration Results,
 weighting averaging techniques,
 maximum and/or minimum grade
 truncations (eg cutting of high
 grades) and cut-off grades are
 usually Material and should be
 stated.
- Where aggregate intercepts
 incorporate short lengths of high grade results and longer lengths
 of low-grade results, the
 procedure used for such
 aggregation should be stated and
 some typical examples of such

The database of has been compiled as per industry standard practices and for the use of resource modelling in the next stage.

There is no aggregate intercept reported as the assay results have not been received yet.



	aggregations should be shown in						
	detail.						
	• The assumptions used for any						
	reporting of metal equivalent						
	values should be clearly stated.						
Relationship	 These relationships are 	Due to the geometry of the mineralisation, the vertical orientation					
between	particularly important in the	of the drill holes, the downhole lengths are likely to be close approximations of the true widths of the mineralised zones. In instances where discrepancies between downhole lengths and					
mineralisation	reporting of Exploration Results.						
widths and	• If the geometry of the	true widths may occur, it should be noted as "downhole thickness					
intercept lengths	mineralisation with respect to the	or length, not the true width".					
	drill hole angle is known, its	Although, there was no downhole survey done, the drill holes were penetrating vertically through soft clay strata, hence any					
	nature should be reported.	potential bias due to drilling orientation is considered negligible					
	• If it is not known and only the	in this context					
	down hole lengths are reported,						
	there should be a clear statement						
	to this effect (eg 'down hole						
	length, true width not known').						
Diagrams	Appropriate maps and sections	The data provided in this report aids readers in comprehending the information more effectively. The document includes various					
	(with scales) and tabulations of						
	intercepts should be included for	diagrams and supplementary details, which enhance the clarity and accessibility of the geological findings and exploration					
	any significant discovery being	results. Please refer to the Figure 1 to 8 for CODA Cent					
	reported These should include but	tenement area and activities. In Figure 7, a schematic cross					
	not be limited to a plan view of	section shows auger holes ended in kamafugite lithostratigraphic unit. This signifies potential mineralisation is open in depth upto					
	drill hole collar locations and	the underlying lithological unit and along strike.					
	appropriate sectional views.						
Balanced	Where comprehensive reporting	The data presented in this report aims to offer a transparent and					
reporting	of all Exploration Results is not	comprehensive overview of the exploration activities and					
	practicable, representative	findings. It thoroughly covers information on sampling techniques, geological context, prior exploration work, and assay					
	reporting of both low and high	results. Relevant cross-references to previous announcements are					
	grades and/or widths should be	included to ensure continuity and clarity. Diagrams, such as					
	practiced to avoid misleading	drillhole plan and tenements maps and tables, are provided to					
	reporting of Exploration Results.	facilitate a deeper understanding of the data. Additionally, the report distinctly mentions the source of the					
	-pg of Experience moderns	samples, whether from saprolitic clays, kamafugite lithounits under Patos formation, to ensure a balanced perspective. This report represents the exploration activities and findings without					
		any undue bias or omission.					



Other
substantive
exploration data

• Other exploration data, if
meaningful and material, should
be reported including (but not
limited to): geological
observations; geophysical survey
results; geochemical survey
results; bulk samples – size and
method of treatment;
metallurgical test results; bulk
density, groundwater,
geotechnical and rock
characteristics; potential
deleterious or contaminating
substances.

There is no additional substantive, relevant and significant exploration data to report currently.

Further assay data will be disclosed after receiving from laboratory and followed by evaluation.

Further work

- The nature and scale of planned further work (eg tests for lateral extensions or depth extensions or large-scale step-out drilling).
- Diagrams clearly highlighting the areas of possible extensions, including the main geological interpretations and future drilling areas, provided this information is not commercially sensitive

In the current stage, resource delineation drilling is focused on systematically mapping the extent and continuity of the mineralised zones identified during initial exploration. This involves both infill and step-out drilling to provide detailed information on the grade and distribution of the mineralised zones, reducing geological uncertainty and will improve the confidence and accuracy of the resource interpretation in the next stage.

As Enova moves to the next stage, evaluation of all assay data and multivariate correlation, leading to a resource delineation and resource definition drilling.

Diagrams and figures in the current document entail the future resource delineation drilling requirement in the gaps to enhance the confidence on geological, grade continuity.



Appendix B: The location of Auger holepoints and lithologs presented in the current release

Project	Target	DrillType	Hole_ID	Easting_UTM	Northing_UTM	Elevation	Datum	Zone	DIP	EOH (m)	Tenement
CODA	Central	AD	CDC-AD-001	358062	7951476	1020.62	WGS84	23S	-90	25.00	830.699/2021
CODA	Central	AD	CDC-AD-002	356379	7949646	1047.75	WGS84	23S	-90	20.00	830.699/2021
CODA	Central	AD	CDC-AD-003	356176	7950233	1037.88	WGS84	23S	-90	12.00	830.699/2021
CODA	Central	AD	CDC-AD-004	355097	7950983	1046.41	WGS84	23S	-90	23.00	830.699/2021
CODA	Central	AD	CDC-AD-005	353436	7949464	1043.45	WGS84	23S	-90	15.00	830.699/2021
CODA	Central	AD	CDC-AD-006	355367	7952410	1028.05	WGS85	23S	-90	26.00	830.699/2021

Table 3: Collar location of Auger holepoint, CODA Central, Minas Gerais

Hole_ID	From	То	Litho	Zone
CDC-AD-001	0	4	TSC	TSC
CDC-AD-001	4	7	LAT	LAT
CDC-AD-001	7	17	KMF	USP
CDC-AD-001	17	25	KMF	LSP
CDC-AD-002	0	14	KMF	USP
CDC-AD-002	14	20	KMF	LSP
CDC-AD-003	1	6	KMF	USP
CDC-AD-003	6	12	KMF	LSP
CDC-AD-004	1	9	KMF	USP
CDC-AD-004	9	23	KMF	LSP
CDC-AD-005	0	12	KMF	USP
CDC-AD-006	0	24	KMF	USP
CDC-AD-006	24	26	KMF	LSP

Table 4: Preliminary litholog of Auger holes, CODA Central, Minas Gerais

Appendix C: References:

1. ASX Announcement: Major High-Grade Titanium Find at Coda Central dated 2 April 2025.

Abbreviations & Legend

CREO = Critical Rare Earth Element Oxide Lithocodes

HREO = Heavy Rare Earth Element Oxide TSC=Tertiary Sedimentary Cover

IAC = Ion Adsorption Clay LAT-Laterite

LREO = Light Rare Earth Element Oxide KMF=Kamafugite

REE = Rare Earth Element LSP=Lower Saprolite

REO = Rare Earth Element Oxide USP-Upper Saprolite

TREO = Total Rare Earth Element Oxides including Yttrium TI=Titanium

Oxide

NdPr% = Percentage amount of neodymium and

praseodymium oxides as a proportion of the total amount of

rare earth oxide (TREO)

DyTb = Dysprosium-Terbium

wt% = Weight percent

CN= Chondrite Normalised