### Australia's Leading Explorer in Mexico

ASX: AZS

21 AUGUST 2014

# GOLD MINERALISATION EXTENDED AT CASCADA

### Hole 110 intersects 187.25m @ 1.06g/t Gold

**Azure Minerals Limited** ("Azure" or "the Company") is pleased to report that it has completed its exploration drilling program at the Company's 100%-owned Cascada deposit. Encouraging initial assay results have been received.

#### **HIGHLIGHTS**

- Drill program of 11 holes totaling 1,541m completed
- Five holes (including one hole extension) tested the breccia zone adjacent to the Cascada deposit
- Breccia-hosted gold mineralisation in Hole 110 extended to:
  - o <u>187.25m @ 1.06g/t Gold</u>
- Six holes tested along-strike extensions of the Cascada deposit
- Visible copper sulphide and fine-grained native copper mineralisation identified in several holes
- If confirmed by assays, the Cascada strike length will have been extended to 250m, while remaining open in all directions
- JORC compliant Mineral Resource estimation to commence upon receipt of all assays

#### KEY OBJECTIVES

The drilling program was designed to achieve three key objectives:

- 1. Extend the mineralised zone of the high grade Cascada copper-gold-silver deposit to the northeast and southwest
- 2. Finalise data requirements for the maiden Cascada mineral resource estimate
- 3. Determine the extent of, and follow-up, the breccia-hosted gold mineralisation previously intersected to the west and south of Cascada

### Australia's Leading Explorer in Mexico

#### **RESULTS**

Results to date are encouraging. Hole APR-DD-110, when initially drilled earlier in 2014, intersected **153.45m @ 1.09g/t Au including 41.70m @ 2.48g/t Au** at the bottom of the hole<sup>1</sup>. This hole was extended by an additional 41m to determine the width of the breccia body, and has intersected a further 33m of gold-mineralised breccia before passing into an underlying volcanic rock.

The intersection of mineralised breccia now stands at an exceptional:

187.25m @ 1.06g/t Au from 21.55m, including:

43.28m @ 2.48g/t Au from 133.30m; and

11.55m @ 2.20g/t Au from 197.25m.

The following four holes of the program (APR-DD-114 to 117) tested the breccia along strike to the southeast (see Figure 2). This drilling confirmed the northwest-southeast strike indicated by mapping and sampling of the sparse breccia outcrops in this area, along the similarly orientated structure identified in the ground magnetics survey (see Figure 3) and regional geological mapping (see Figure 4). Assays for these holes are expected within the next week.

The final six holes tested the northeast (four holes) and southwest (two holes) strike extensions of the high grade central zone of the Cascada deposit. Visible copper oxide, sulphide and fine-grained native copper mineralisation were intersected in several holes. If confirmed by assays, these holes will have extended the total strike length of the Cascada deposit to approximately 250m, with the mineralised zone remaining open along strike to the southwest and northeast and down dip to the northwest.

Native copper (see Figure 1), copper oxide and copper sulphide mineralisation are present in the core of the two holes drilled on the southwest strike extension of Cascada (APR-DD-118 and 119). This is encouraging as it demonstrates the potential for mineralised expansions in this direction.

Following receipt of the assays and completion of the follow-up density measurements of the drill core, the Company will commence the estimation of a JORC-compliant Mineral Resource for the Cascada deposit.

-ENDS-

<sup>&</sup>lt;sup>1</sup> Refer ASX announcement dated 12 February 2014


### Australia's Leading Explorer in Mexico

For further information, please contact:

**Tony Rovira** Managing Director Azure Minerals Limited Ph: +61 8 9481 2555 Media & Investor Relations Rupert Dearden MAGNUS Investor Relations Ph:+61 8 6160 4903 Mob: +61 422 209 889

or visit www.azureminerals.com.au

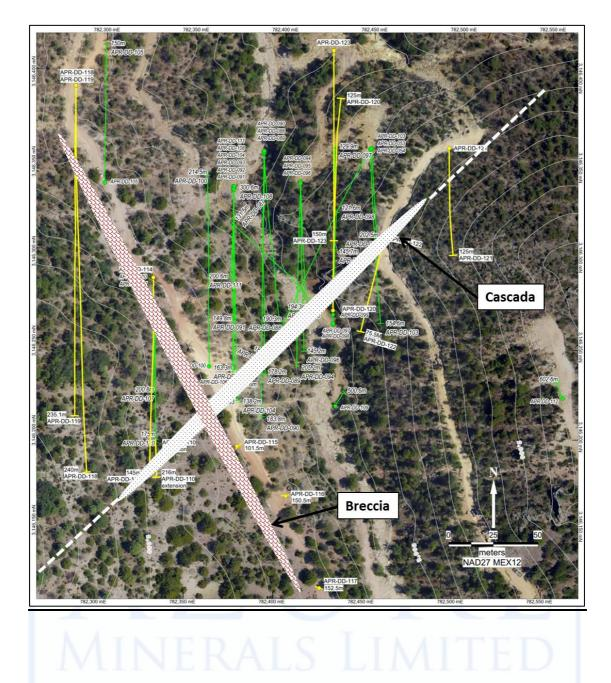
#### Figure 1: Native copper occurrences at Cascada



# MINERALS LIMITED


### Australia's Leading Explorer in Mexico

#### Figure 2: Drill hole locations at Cascada



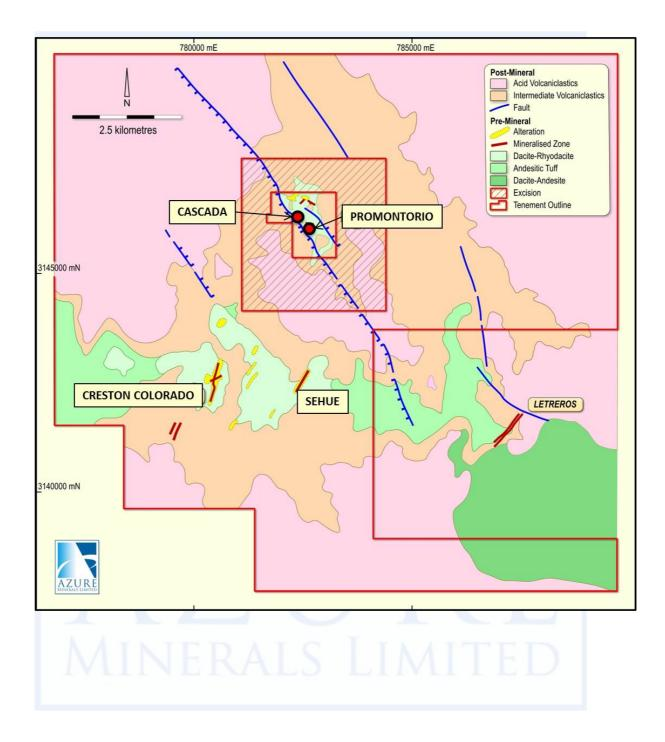
## Australia's Leading Explorer in Mexico

# Figure 3: Deposits and targets in central Promontorio, overlying image of ground magnetics



## Australia's Leading Explorer in Mexico

#### Figure 4: Geology of Greater Promontorio Project Area



## Australia's Leading Explorer in Mexico

#### <u>APPENDIX</u>

HOLE No.	NORTH (mN)	EAST (mE)	ELEVATION (mASL)	AZIMUTH	DIP	TOTAL DEPTH	COMMENTS
							Hole extended
APR-DD-110	3,146,285	782,329	2,028	180	-58	41.0	from 175.0m to
							216.0m
APR-DD-114	3,146,285	782,329	2,028	180	-40	145.0	Central breccia
APR-DD-115	3,146,192	782,378	2,020	000	-90	101.5	SE breccia
APR-DD-116	3,146,165	782,406	2,014	000	-90	150.5	SE breccia
APR-DD-117	3,146,114	782,426	2,013	000	-90	152.5	SE breccia
APR-DD-118	3,146,391	782,283	2,008	180	-25	240.0	SW Cascada
APR-DD-119	3,146,391	782,283	2,008	180	-40	235.1	SW Cascada
APR-DD-120	3,146,266	782,430	1,984	360	-20	125.0	NE Cascada
APR-DD-121	3,146,361	782,493	2,022	180	-60	125.0	NE Cascada
APR-DD-122	3,146,310	782,457	2,019	195	-45	75.5	NE Cascada
APR-DD-123	3,146,414	782,427	1,970	190	-45	150.0	NE Cascada

#### **TABLE 1: Drill Hole Information**

#### TABLE 2: Significant Gold Mineralised Drill Intercepts from Cascada

HOLE	FROM	то	INTERCEPT LENGTH (m)	Au (ppm)
APR-DD-110	21.55	208.8	187.25	1.06
which includes	133.30	176.58	43.28	2.48
and	197.25	208.80	11.55	2.20

#### Competent Person Statement:

Information in this report that relates to Exploration Results for the Promontorio Project is based on information compiled by Mr Tony Rovira, who is a Member of The Australasian Institute of Mining and Metallurgy and fairly represents this information. Mr Rovira has sufficient experience relevant to the style of mineralisation and type of deposit under consideration, and to the activities undertaken, to qualify as a Competent Person as defined in the 2012 Edition of the Joint Ore Reserves Committee (JORC) Australasian Code for Reporting of Exploration Results, Mineral Resources and Ore Reserves. Mr Rovira is a full-time employee and Managing Director of Azure Minerals Limited and consents to the inclusion in the report of the matters based on his information in the form and context in which it appears.

### Australia's Leading Explorer in Mexico

### JORC Code, 2012 Edition – Table 1

#### Section 1: Sampling Techniques and Data

Criteria	JORC Code explanation	Commentary
Sampling	Nature and quality of sampling (eg cut channels,	Targets were sampled by diamond core drilling.
techniques	random chips, or specific specialised industry	Drill core was sampled at 0.15m to 1.5m intervals
	standard measurement tools appropriate to the	guided by changes in geology.
	minerals under investigation, such as down hole	Drill hole collar locations were determined by
	gamma sondes, or handheld XRF instruments, etc).	hand-held GPS.
	These examples should not be taken as limiting the	All drill holes were surveyed for down-hole
	broad meaning of sampling.	deviation, with surveys undertaken at 30m
	Include reference to measures taken to ensure sample	intervals and at bottom of hole.
	representivity and the appropriate calibration of any	Drill core was saw-cut longitudinally and 1/2 core
	measurement tools or systems used.	samples were collected and sent for assay.
	Aspects of the determination of mineralisation that are	Samples were prepared at Acme Laboratories (a
	Material to the Public Report. In cases where	Bureau Veritas Group company) in either
	'industry standard' work has been done this would be	Hermosillo or Chihuahua, Mexico. Samples were
	relatively simple (eg 'reverse circulation drilling was	weighed, assigned a unique bar code and logged
	used to obtain 1 m samples from which 3 kg was	into the Acme tracking system. The sample was
	pulverised to produce a 30 g charge for fire assay'). In	dried and the entire sample was fine crushed to $70\%$ massing a 2 mm screen. A 250g aplit was
	other cases more explanation may be required, such as where there is coarse gold that has inherent	>70% passing a 2 mm screen. A 250g split was
	sampling problems. Unusual commodities or	pulverised using a ring and puck system to >85% passing 75 micron screen.
	mineralisation types (eg submarine nodules) may	Envelopes containing the 250g sample pulps were
	warrant disclosure of detailed information.	sent via courier to the Acme laboratory in
	warrani disclosure of actanea information.	Vancouver, Canada for analysis. Samples were
		dissolved by four-acid digest and analytical
		methods used were MA300 (for silver and base
		metals) and Fire Assay method FA430 for gold.
Drilling	Drill type (eg core, reverse circulation, open-hole	Drilling technique for all holes was diamond
techniques	hammer, rotary air blast, auger, Bangka, sonic, etc)	drilling with HQ-size (63.5mm diameter) core.
	and details (eg core diameter, triple or standard tube,	Drill core was not orientated.
	depth of diamond tails, face-sampling bit or other	
	type, whether core is oriented and if so, by what	
	method, etc).	
Drill sample	Method of recording and assessing core and chip	All samples came from diamond core drilling.
recovery	sample recoveries and results assessed.	Core was reconstructed into continuous runs.
	Measures taken to maximise sample recovery and	Depths were measured from the core barrel and
	ensure representative nature of the samples.	checked against marked depths on the core
	Whether a relationship exists between sample	blocks. Core recoveries were logged and recorded
	recovery and grade and whether sample bias may	in the database.
	have occurred due to preferential loss/gain of	Sample recoveries were high with $>85\%$ of the drill core baying recoveries of $>0.0\%$
	fine/coarse material.	drill core having recoveries of >90%. There is no discernable relationship between
		recovery and grade, and therefore no sample bias.
Logging	Whether core and chip samples have been	Detailed core logging was carried out with
2055115	geologically and geotechnically logged to a level of	recording of weathering, lithology, alteration,
	detail to support appropriate Mineral Resource	veining, mineralisation, structure, mineralogy,
	estimation, mining studies and metallurgical studies.	RQD and core recovery.
	Whether logging is qualitative or quantitative in	Drill core was photographed, wet and without
	nature. Core (or costean, channel, etc) photography.	flash, in core trays prior to sampling. Each
	The total length and percentage of the relevant	photograph includes an annotated board detailing
	intersections logged.	hole number and depth interval.
	INTEDATO	All holes were logged in full.
Sub-sampling	If core, whether cut or sawn and whether quarter, half	Drill core was sawn in half using a core saw. All
techniques and	or all core taken.	samples were half core and were collected from
sample	If non-core, whether riffled, tube sampled, rotary split,	the same side of the core.
preparation	etc and whether sampled wet or dry.	No non-core samples were collected.
	For all sample types, the nature, quality and	The sample preparation followed industry best
	appropriateness of the sample preparation technique.	practice. Samples were prepared at the Acme
	Quality control procedures adopted for all sub-	laboratories in Hermosillo or Chihuahua, Mexico.
	sampling stages to maximise representivity of samples.	Samples were weighed, assigned a unique bar
	Measures taken to ensure that the sampling is	code and logged into the Acme tracking system.
	representative of the in situ material collected,	The sample was dried and the entire sample was

## Australia's Leading Explorer in Mexico

	including for instance results for field duplicate/second-half sampling. Whether sample sizes are appropriate to the grain size of the material being sampled.	fine crushed to >70% passing a 2 mm screen. A 250g split was pulverised using a ring and puck system to >85% passing 75 micron screen. Envelopes containing the 250g pulps were sent via courier to the Acme laboratory in Vancouver. Certified Reference Standards and blank check samples were routinely inserted at 20m intervals and also immediately following visually identified mineralised intercepts to provide assay quality checks. Review of the standards and blanks are within acceptable limits. Pulp duplicate samples are randomly selected and submitted for analysis. The sample sizes are considered appropriate to the grain size of the material being sampled.
Quality of assay data and laboratory tests	The nature, quality and appropriateness of the assaying and laboratory procedures used and whether the technique is considered partial or total. For geophysical tools, spectrometers, handheld XRF instruments, etc, the parameters used in determining the analysis including instrument make and model, reading times, calibrations factors applied and their derivation, etc. Nature of quality control procedures adopted (eg standards, blanks, duplicates, external laboratory checks) and whether acceptable levels of accuracy (ie lack of bias) and precision have been established.	The analytical techniques for all elements (other than gold) involved a four-acid digest followed by multi-element ICP-ES analysis. This technique is considered a total digest for all relevant minerals. No geophysical or portable analysis tools were used to determine assay values. Internal laboratory control procedures comprised duplicate sampling of randomly selected assay pulps, as well as internal laboratory standards and blanks.
Verification of sampling and assaying	The verification of significant intersections by either independent or alternative company personnel. The use of twinned holes. Documentation of primary data, data entry procedures, data verification, data storage (physical and electronic) protocols. Discuss any adjustment to assay data.	Senior technical personnel from the Company (Project Geologists and Exploration Manager) have inspected the drill core. No drill holes were twinned as this was deemed unnecessary at this stage of exploration. Primary data was collected by employees of the Company at the project site. All measurements and observations were recorded onto hard copy templates and later transcribed into the Company's digital database. Digital data storage, verification and validation are managed by an independent data management company. No adjustments or calibrations have been made to any assay data.
Location of data points	Accuracy and quality of surveys used to locate drill holes (collar and down-hole surveys), trenches, mine workings and other locations used in Mineral Resource estimation. Specification of the grid system used. Quality and adequacy of topographic control.	Drill hole collar locations were determined by hand-held GPS. Final drill hole collar locations will be surveyed by a licensed surveyor using a two frequency differential GPS with accuracy of +/-3cm. All drill holes were surveyed for down-hole deviation. Surveys were undertaken at 30m intervals and at bottom of hole. The grid system used is NAD27 Mexico UTM Zone 12 for easting, northing and RL. A photogrammetric company collected high resolution stereo aerial photos over the project area in June 2011 to create a 2m interval contour map and a colour orthophoto with 20 cm pixels. Both the contour map and orthophoto provided a base for geologic mapping that was completed at 1:2000 over the project. The geology of selected areas was later mapped at a scale of 1:1000.
Data spacing and distribution	Data spacing for reporting of Exploration Results. Whether the data spacing and distribution is sufficient to establish the degree of geological and grade continuity appropriate for the Mineral Resource and Ore Reserve estimation procedure(s) and classifications applied. Whether sample compositing has been applied.	Overall intersection density of mineralisation by the diamond drilling was approximately 20m to 40m spacing. Mineralisation and geology showed good continuity from hole to hole. No sample compositing has been applied.

### Australia's Leading Explorer in Mexico

Orientation of data in relation to geological structure	Whether the orientation of sampling achieves unbiased sampling of possible structures and the extent to which this is known, considering the deposit type. If the relationship between the drilling orientation and the orientation of key mineralised structures is considered to have introduced a sampling bias, this should be assessed and reported if material.	Geological controls and orientations of the mineralised zone are unknown at this time and therefore all mineralised intersections are reported as "intercept length" and may not reflect true width. No sampling bias is believed to have been introduced.
Sample security	The measures taken to ensure sample security.	Assay samples were placed in poly sample bags, each with a uniquely numbered ticket stub from a sample ticket book. Sample bags were marked with the same sample number and sealed with a plastic cable tie. Samples were placed in woven polypropylene "rice bags" and a numbered tamper-proof plastic cable tie was used to close each bag. The rice bags were delivered by company personnel directly to the Acme laboratory for sample preparation. The numbers on the seals were recorded for each shipment. Acme audited the arriving samples and reported any discrepancies back to the Company. No such discrepancies occurred.
Audits or reviews	The results of any audits or reviews of sampling techniques and data.	All digital data is subject to audit by the independent data manager.

#### Section 2: Reporting of Exploration Results

Criteria	JORC Code explanation	Commentary
Mineral tenement	Type, reference name/number, location and ownership	Drill targets are located within the Mineral
and land tenure	including agreements or material issues with third	Concessions T-235269 (Promontorio), T-235270
status	parties such as joint ventures, partnerships, overriding	(Hidalgo) and T-218881 (Magistral). Azure
	royalties, native title interests, historical sites,	Minerals has 100% ownership of the Promontorio
	wilderness or national park and environmental	and Magistral tenements with no residual
	settings.	royalties payable to the vendors.
		Azure Minerals has an Option to Purchase the
		Hidalgo tenement, which is held by a local
		Mexican syndicate. Upon exercise of the Option,
		Azure will have 100% ownership of the tenement
	The security of the tenure held at the time of reporting	with no residual royalties payable to the vendors.
	along with any known impediments to obtaining a	The tenements are in good standing. There are no
	licence to operate in the area.	known impediments to obtaining a licence to
		operate in the area.
Exploration done	Acknowledgment and appraisal of exploration by	The project area has a history of small-scale
by other parties	other parties.	artisanal mining dating back to the 19th century.
		Between 1993 and 2008 the property was
A		explored by several companies.
		From 1993 to 1994, Empresa Minera CanMex
		conducted exploration and RC drilling.
		From 1995 to 1997 Sierra Nevada Gold
		established a local grid, drilled 63 diamond core
		holes, rehabilitated, mapped and sampled old
		underground mine workings, carried out
		metallurgical test work and produced a Mineral
		Resource estimate.
		From 2004 to 2005 Dia Bras Exploration
		undertook geological mapping, prospecting,
		diamond drilling, geophysics, and prepared a
		NI43-101 compliant technical report.
		Azure Minerals acquired the rights to the project
		in April 2008 through its fully owned Mexican
		subsidiary company Minera Piedra Azul SA de CV.
Geology	Deposit type, geological setting and style of	Mineralisation is high-sulphidation, epithermal
Geology	Deposit type, geological setting and style of mineralisation.	
	minerausauon.	and hydrothermal breccias comprising massive, semi-massive and disseminated copper sulphides
		11 1
		hosted in vuggy silica and silicified host rocks.

### Australia's Leading Explorer in Mexico

Drill hole information	A summary of all information material to the understanding of the exploration results including a tabulation of the following information for all Material drill holes: easting and northing of the drill hole collar elevation or RL (Reduced Level – elevation above sea level in metres) of the drill hole collar	Refer to tables in the report and notes attached thereto which provide all relevant details.
	dip and azimuth of the hole down hole length and interception depth hole length. If the exclusion of this information is justified on the basis that the information is not Material and this exclusion does not detract from the understanding of the report, the Competent Person should clearly explain why this is the case.	
Data aggregation methods	In reporting Exploration Results, weighting averaging techniques, maximum and/or minimum grade truncations (eg cutting of high grades) and cut-off grades are usually Material and should be stated. Where aggregate intercepts incorporate short lengths of high grade results and longer lengths of low grade results, the procedure used for such aggregation should be stated and some typical examples of such aggregations should be shown in detail. The assumptions used for any reporting of metal equivalent values should be clearly stated.	All reported mineralised intervals have been length-weighted. No top cuts have been applied. High grade intervals internal to broader mineralised zones are reported as included zones - refer to drill intercept Tables. Reported copper mineralised intersections are based on intercepts using a nominal 0.2% copper grade cut-off and a 0.5% Copper Equivalent cut-off. Reported gold mineralised intersections are based on intercepts using a nominal 0.2g/t gold cut-off. Copper Equivalent values have been used in this report - refer to Copper Equivalency Statement for relevant details.
Relationship between mineralisation widths and intercept lengths	These relationships are particularly important in the reporting of Exploration Results. If the geometry of the mineralisation with respect to the drill hole angle is known, its nature should be reported. If it is not known and only the down hole lengths are reported, there should be a clear statement to this effect (e.g. 'down hole length, true width not known').	Geological controls and orientations of the mineralised zone are unknown at this time and therefore all mineralised intersections are reported as "intercept length" and may not reflect true width.
Diagrams	Appropriate maps and sections (with scales) and tabulations of intercepts should be included for any significant discovery being reported. These should include, but not be limited to a plan view of drill hole collar locations and appropriate sectional views.	Refer to Figures in attached report
Balanced reporting	Where comprehensive reporting of all Exploration Results is not practicable, representative reporting of both low and high grades and/or widths should be practiced to avoid misleading reporting of Exploration Results.	The Company believes that the ASX announcement is a balanced report with all material results reported.
Other substantive exploration data	Other exploration data, if meaningful and material, should be reported including (but not limited to): geological observations; geophysical survey results; geochemical survey results; bulk samples – size and method of treatment; metallurgical test results; bulk density, groundwater, geotechnical and rock characteristics; potential deleterious or contaminating substances.	This announcement refers to previous exploration results including geophysics, geochemistry and geology.
Further work	The nature and scale of planned further work (e.g. tests for lateral extensions or depth extensions or large-scale step-out drilling). Diagrams clearly highlighting the areas of possible extensions, including the main geological interpretations and future drilling areas, provided this information is not commercially sensitive	Further work to better understand the mineralisation systems in the project area will be determined upon a full analysis and interpretation of results