

### **ASX ANNOUNCEMENT**

### 15 October 2020

### HIGH GRADE SULPHIDE COPPER-NICKEL POTENTIAL AT STARK

#### **HIGHLIGHTS**

- Cyprium is analysing the potential of the sulphide copper-nickel mineralisation at the Stark Copper-Nickel Prospect, 1km to the east of the Nanadie Well Copper-Gold Project
- Sulphide mineralisation has been intersected in drill holes over a strike length of 1.1km,
   remaining open along strike and at depth
- Sulphide intersections include:
  - 5.4m @ 1.25% Cu, 0.26% Ni, 0.08 g/t Au, 2.51 g/t Ag from 257.7m in NDD17002
  - o 2m @ 1.04% Cu, 0.18% Ni, 0.06 g/t Au, 1.85 g/t Ag from 152m in NRC14003
  - o 4m @ 1.91% Cu, 0.18% Ni, 0.32 g/t Au, 4.60 g/t Ag from 194m in NRC14008
  - 0.60m @ 3.81% Cu, 0.05% Ni, 0.31 g/t Au, 19.1 g/t Ag from 246.35m and
     0.70m @ 1.50% Cu, 0.70% Ni, 0.16 g/t Au, 3.25 g/t Ag from 213.43m in NDD15001
  - 2m @ 1.32% Cu, 0.02% Ni, 0.18 g/t Au, 6.40 g/t Ag from 76m in NRC14007
  - o 2m @ 3.27% Cu, 0.10% Ni, 0.55 g/t Au, 10.9 g/t Ag from 157m in NRC15001
  - 4m @ 2.03% Cu, 0.37% Ni, 0.04 g/t Au, 2.75 g/t Ag from 155m in NRC15002
- The Stark Copper-Nickel Prospect is ~76km ENE of the Cue Copper-Gold deposits, that includes significant copper-nickel mineralisation and other high priority drill ready targets, which is an excellent addition to Cyprium's Murchison portfolio

Executive Director Barry Cahill commented "We are pleased to announce the preliminary results of the geological analysis that we have undertaken at the Stark Copper-Nickel prospect. There is significant potential for high grade sulphide copper-nickel mineralisation underneath the gossan samples recently taken by Cyprium. The sulphide mineralisation has been intersected at depths of up to 320 metres below the surface at Stark from previous drilling programmes in 2014, 2015 and 2017.

The sulphide mineralisation at the Stark prospect is an exciting addition to the Cyprium portfolio, which already includes the Cue and Nanadie Well Copper-Gold projects, and the exceptional metallurgical test-work results that have been achieved on the sulphide material from the Hollandaire mineral resource which forms part of a scoping study.

Cyprium has been undertaking geological interpretation activities which are used in the planning of the upcoming geophysical and drilling programmes to continue expanding our resource base in the Murchison region. There is excellent potential to rapidly expand the resource base which provides an opportunity to advance the Murchison Copper-Gold projects into a feasibility study."



Cyprium Metals Limited ("CYM", "Cyprium" or "the Company") has commenced analysing the Sulphide potential of the Stark prospect, which combined with the Nanadie Well Copper-Gold project are both very suitable inclusions into the ongoing Murchison scoping study. The excess acid that is generated from the treatment of Hollandaire copper mineralisation will be used to leach copper from the near surface supergene mineralisation at the nearby Nanadie Well tenements. Geophysics and drilling activities will be conducted at the Nanadie Well tenements to increase the size of the mineralisation for inclusion into a Murchison Copper feasibility study.

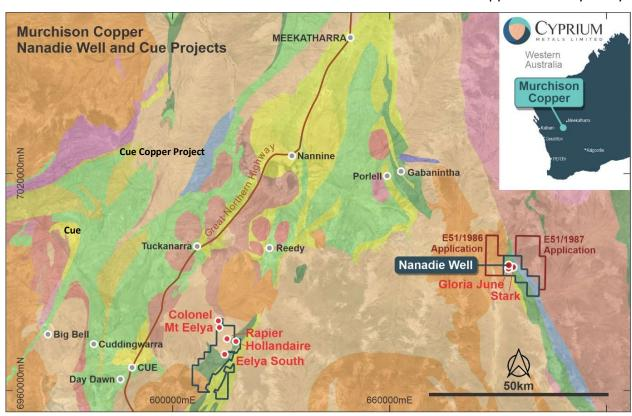


Figure 1 | Location of Cue Copper Project and Stark prospect

Copper-nickel-gold-silver sulphide mineralisation has been intersected in the deepest drill hole completed to date (NDD15002) at a depth of 320m from surface, below the gossan mineralisation at Stark, which are detailed in Tables 1 and 2, Figure 2 and 3, Sections 1 and 2, images 1 and 2, and remains open along strike and at depth (also refer CYM announcement dated 6 October 2020, <a href="https://cypriummetals.com/high-grade-cu-ni-co-potential-from-surface-at-stark/">https://cypriummetals.com/high-grade-cu-ni-co-potential-from-surface-at-stark/</a>).

Hole_ID	Section	m From	m To	Total m	Cu%	Ni%	Co%	Au ppm	Ag ppm
NRC14007	4970N	23	27	4	0.28	0.08	0.00	0.03	0.70
NKC14007	4970IN	76	78	2	1.32	0.02	0.00	0.18	6.40
NRC15002	4200N	151	155	4	2.05	0.37	0.03	0.04	2.75
NRC14003		152	154	2	1.04	0.18	0.02	0.06	1.85
NRC14008	4110N	194	198	4	1.91	0.18	0.02	0.32	4.60
NDD15001		213.43	214.13	0.70	1.50	0.70	0.04	0.16	3.25
NDD13001		246.35	246.95	0.60	3.81	0.05	0.00	0.31	19.10
NRC15001	4020N	157	159	2	3.27	0.10	0.01	0.55	10.90
NDD17002	3950N	257.70	263.10	5.40	1.25	0.26	0.02	0.08	2.51

Table 1 / Stark sulphide drilling intersections



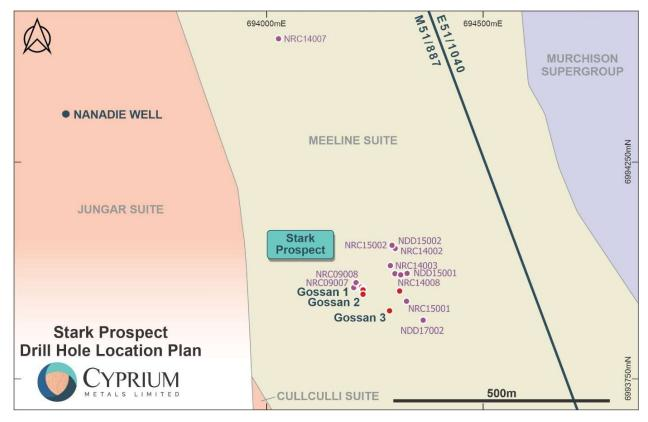


Figure 2 | Nanadie Well - Stark location plan

The Stark layered mafic magmatic intrusion hosts disseminated/stringer to semi-massive sulphide mineralisation consisting of pyrrhotite, pyrite with chalcopyrite as the dominant copper sulphide. It is very similar in lithology and mineralogy to the adjacent Nanadie Well deposit and most likely has come from the same source at depth, with the intrusions being separated by a sequence of metasediments and metagranites.



Image 1 / Stark stringer sulphides (chalcopyrite/pyrrhotite/pyrite) 260.3m to 263.1m in NDD17002



The orientation of the Stark magmatic sulphide deposit is vertical to steeply east dipping and has potential for the development of basal intrusion massive sulphides as the Stark intrusion appears to contact basement metasediments and metagranites along the 1.1 km of strike drilled to date.



Image 2 / Stark chalcopyrite/pyrrhotite in RC chips, 76-80m NRC14007

Cyprium continues to analyse the available data and then intends to undertake geophysical programmes that are currently being designed to better define existing Stark sulphide targets and to identify new targets, particularly focussing on areas where the mineralisation on the contact is likely to have thickened. The geophysical programmes will then be followed with drilling and assaying of the intersections. The mineralisation contains copper and nickel along with gold, silver and cobalt (refer to Table 1 which includes intersections of up to 0.55 g/t Au, 19.1 g/t Ag and 0.04% Co) as well as potential for PGEs which were inconsistently assayed at both Stark and the Nanadie Well Copper-Gold project.

Cyprium will conduct a full suite element analysis of the material from drilling for analysis to provide a better understanding of the range of payable metals that are contained in the mineralised zones of the prospect, especially in the sulphide zones adjacent to the contact.

The material obtained from the drilling will also allow metallurgical test-work to be undertaken to test for the best extraction method for the payable metals that are contained in the mineralisation.



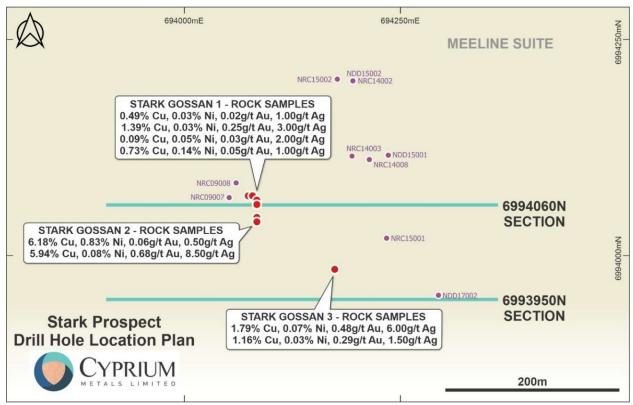


Figure 3 | Stark drill collar locations

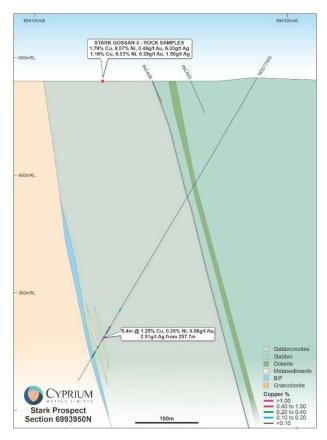
These programmes are expected to be underway by 2021 depending on contractor availability. Subsequent drilling programmes to test the targets will be designed which are expected to commence shortly afterwards.

				MGA 94 Zone 50					
Hole ID	Section	Hole Type	Survey Type	East	North	RL m	Dip °	Azimuth °	Depth
NRC14007	4940N	RC	GPS	693,762.00	6,994,936.00	481.00	-60.0	263	99
NRC15002	111111	RC	GPS	694,173.00	6,994,200.00	488.00	-58.7	256	176
NRD14002	4200N	RC	GPS	694,191.00	6,994,198.00	487.00	-69.0	261	304
NDD15002		DD	GPS	694,191.00	6,994,198.00	487.00	-75.0	257	350.5
NRC14003		RC	GPS	694,190.00	6,994,111.00	486.00	-58.0	253	186
NRC14008	4110N	RC	GPS	694,210.00	6,994,107.00	486.00	-58.8	255	219
NDD15001		DD	GPS	694,232.00	6,994,112.00	484.00	-60.2	264	273.6
NRC15001	4020N	RC	GPS	694,230.00	6,994,016.00	488.00	-60.4	254	242
NDD17002	3950N	DD	GPS	694,290.00	6,993,950.00	484.00	-59.1	260	302.4

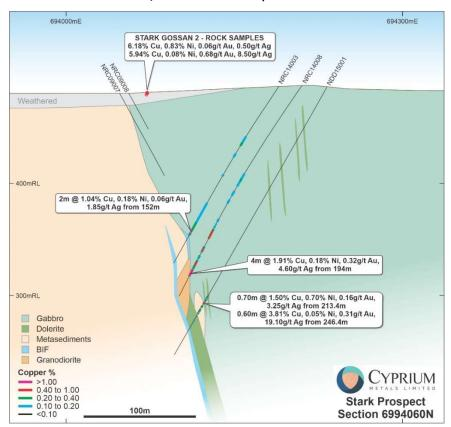
Table 2 / Stark sulphide drillhole collar locations

It is intended that any mineralisation identified by these programmes will be included in the ongoing Murchison Copper-Gold scoping study which will then be included into a Murchison Copper-Gold feasibility study.





Section 1 / 6993950N Stark Prospect cross section



Section 2 / 6994060N Stark Prospect cross section



### **About Cyprium Metals Limited**

Cyprium Metals Limited (ASX: CYM) is an ASX listed company with projects in Australia. The Company has a highly credentialed management team that is experienced in successfully developing sulphide heap leach copper projects in challenging locations. The Company's strategy is to acquire, develop and operate mineral resource projects in Australia which are optimised by innovative processing solutions to produce copper metal on-site to maximise value.

The Company has projects in the Murchison region of Western Australia, that is host to a number of base metals deposits with copper and gold mineralisation. The Cue and Nanadie Well Copper-Gold projects are included in an ongoing scoping study, to determine the parameters required to develop a copper project in the region, which provides direction for resource expansion work.

### **Cue Copper-Gold Project**

Cyprium has a joint venture with Musgrave Minerals Limited (ASX: MGV) at the Cue Copper-Gold Project, which is located ~20km to the east of Cue, in the Murchison region of Western Australia. Cyprium has an 80% attributable joint venture interest in the project's copper, gold and silver mineralisation however MGV has a 100% interest in primary gold deposits that are not associated with a copper-gold deposit.

The Cue Copper-Gold Project includes the Hollandaire Copper-Gold Mineral Resource (<a href="https://cypriummetals.com/hollandaire-copper-gold-mineral-resource-estimate/">https://cypriummetals.com/hollandaire-copper-gold-mineral-resource-estimate/</a>), which is open at depth. Metallurgical test-work has been undertaken to determine the optimal copper extraction methodology, which resulted in rapid leaching times (refer to 9 March 2020 CYM announcement, "Copper Metal Plated", <a href="https://cypriummetals.com/copper-metal-plated/">https://cypriummetals.com/copper-metal-plated/</a>).

Resource category	Material type	Volume	Tonnes	Cu %	Cu Tonnes	Au g/t	Au Ounces	Ag g/t	Ag Ounces
	Oxide	5,000	10,000	1.20	100	0.09	0	4.16	1,300
Indicated	Transitional	95,000	275,000	1.80	5,000	0.24	2,100	5.06	44,700
	Fresh	638,000	1,894,000	2.00	37,100	0.31	18,900	6.64	404,400
Sub Total		738,000	2,179,000	2.00	42,200	0.30	21,000	6.43	450,400
1-51	Transitional	4,000	12,000	0.40	0	0.02	0	0.98	400
Inferred	Fresh	194,000	593,000	1.60	9,300	0.41	7,800	6.46	123,200
Sub Total		198,000	605,000	1.60	9,300	0.40	7,800	6.35	123,600
TOTAL		936,000	2,784,000	1.90	51,500	0.32	28,800	6.41	574,000

### Hollandaire 2012 JORC Mineral Resource Estimate (values are rounded)

Notes: Differences in sum totals of tonnages and grades may occur due to rounding

Nominal cut-off at 0.3% Cu

Cyprium has an 80% attributable interest in the copper, gold and silver

Gold mineralisation not associated with the copper resource that is 100% attributable to MGV, has not been modelled or

reported in the Hollandaire 2012 JORC Mineral Resource estimate

### **Nanadie Well Copper-Gold Project**

The Nanadie Well Project is located ~650km north east of Perth and ~75 km south east of Meekatharra in the Murchison District of Western Australia, within mining lease M51/1040.

Nanadie Wells' basement geology consists of Meeline Suite layered igneous intrusive rocks and amphibolites which are part of the GSWA mapped Murchison Supergroup. Details of the Nanadie Well Copper-Gold Project are available in the announcement made on the Company's ASX platform (ASX: CYM) on 14 July 2020, ("Nanadie Well Copper Project Acquisition", <a href="https://cypriummetals.com/nanadie-well-copper-project-acquisition/">https://cypriummetals.com/nanadie-well-copper-project-acquisition/</a>).



### **Announcements**

Also refer to the following recent announcements (available at <a href="www.cypriummetals.com">www.cypriummetals.com</a>) that have been made by Cyprium Metals Limited in relation to the Nanadie Well Copper-Gold Project and Stark Copper-Nickel Prospect:

- 14 July 2020 Nanadie Well Copper Project Acquisition https://cypriummetals.com/nanadie-well-copper-project-acquisition/
- 15 September 2020 Nanadie Well Copper Project Acquisition Completion https://cypriummetals.com/nanadie-well-copper-project-acquisition-completion/
- 6 October 2020 High Grade Copper-Nickel-Cobalt Potential From Surface at Stark https://cypriummetals.com/high-grade-cu-ni-co-potential-from-surface-at-stark/
- 9 October 2020 High Grade Copper-Gold Supergene Potential at Nanadie Well <a href="https://cypriummetals.com/high-grade-cu-au-supergene-potential-at-nanadie-well-amended/">https://cypriummetals.com/high-grade-cu-au-supergene-potential-at-nanadie-well-amended/</a>
- 13 October 2020 High Grade Copper-Gold Sulphide Potential at Nanadie Well <a href="https://cypriummetals.com/high-grade-copper-gold-sulphide-potential-at-nanadie-well/">https://cypriummetals.com/high-grade-copper-gold-sulphide-potential-at-nanadie-well/</a>

This ASX announcement was approved and authorised by the Board.

#### For further information:

Barry Cahill
Executive Director

Wayne Apted Chief Financial Officer and Company Secretary

T +61 8 6169 3050 E info@cypriummetals.com

### **Competent Person**

The information in this report that relates to Exploration Targets, Exploration Results and the estimation and reporting of the Hollandaire Mineral Resource Estimate is an accurate representation of the available data and is based on information compiled by external consultants and Mr. Peter van Luyt who is a member of the Australian Institute of Geoscientists (2582). Mr. van Luyt is the Chief Geologist of Cyprium Metals Limited, in which he is also a shareholder. Mr. van Luyt has sufficient experience which is relevant to the style of mineralisation and type of deposit under consideration and to the activity which he is undertaking to qualify as a Competent Person (CP). Mr. van Luyt consents to the inclusion in the report of the matters based on his information in the form and context in which it appears.

Follow the Company developments through our website and social media channels:

https://twitter.com/CypriumMetals https://www.linkedin.com/company/cyprium-metals/



# JORC Code, 2012 Edition – Table 1 report

# Section 1 Sampling Techniques and Data

(Criteria in this section apply to all succeeding sections.)

Criteria	JORC Code explanation	Commentary
Sampling techniques	Nature and quality of sampling (e.g. cut channels, random chips, or specific specialised industry standard measurement tools appropriate to the minerals under investigation, such as down hole gamma sondes, or handheld XRF instruments, etc). These examples should not be taken as limiting the broad meaning of sampling.	RC drilling undertaken by Intermin Resources over the period 2004 – 2005 and 2011 - 2012 was sampled as follows:  4m composite RC drill samples were taken by using a PVC spear (75mm diameter) being thrust to the bottom of the green plastic RC bag with 1 scoop per sample taken.  Additionally, 1m single splits were taken off the rig mounted cyclone/splitter unit. These were placed on top of the green plastic RC drill bags and ultimately gathered and sent to the laboratory after the 4m composite results were known. Single samples deemed to have little Cu or Au were not assayed. The splitter/cyclone was routinely cleaned to avoid sample contamination.
		Mithril resampled Intermin's RC drill holes in 2013 using an aluminium scoop of drill cuttings from the original green plastic RC bags. Mithril believed that material stored in the plastic bags had maintained its integrity and that the resulting samples were representative and suitable for laboratory analysis.
		Mithril drilled a single NQ diamond drillhole in 2017. Half core samples were based on geological intervals varying from 0.25 to 1.0m.
		Horizon Minerals 2019 RC drilling was initially sampled by 4m composite samples taken with a metallic scoop being thrust through the chip pile. 1m single splits taken using cone splitter off rig. Average sample weights were 1.5 to 2kg.
	Include reference to measures taken to ensure sample representivity and the appropriate calibration of any measurement tools or systems used.	For all RC drilling programmes regular air and manual cleaning of cyclone was carried out to remove wet material as and when they were present.
		The Horizon 2019 RC drilling programme utilised laboratory standards & replicate assays only. Statistical analysis of these results by Horizon Minerals indicates that the samples are representative and measurement systems are properly calibrated.
	Aspects of the determination of mineralisation that are Material to the Public Report. In cases where 'industry standard' work has been done this would be relatively simple (e.g. 'reverse circulation drilling was used to obtain 1	Intermin 2004 – 2005 and 2011 – 2012 RC drilling programmes obtained 1m samples from which approximately 1.5 to 2kg was pulverised by the analytical laboratory to produce a 50 g charge for fire assay or 4 acid digestion/ICP analysis.
	m samples from which 3 kg was pulverised to produce a 30 g charge for	RC drill chips were geologically logged by Horizon Minerals and Intermin in 1m intervals.



explanation may be required, such as where there is coarse gold that has inherent sampling problems. Unusual commodities or mineralisation types (e.g. submarine nodules) may warrant disclosure of detailed information.  The Mithril 2017 NQ dia obtained half core sample based on geological interest. Samples of 1.0 to 3 geochemical analysis by Perth, WA.  Intermin's 2011 – 2012 submitted to Aurum Labor for sample preparation and Following sample preparation and Following sample preparation analysis by Aqua Regia Detection limit for Cu was also taken to check the analytical results. Standard with satisfactory results on For Mithril's 2013 resampling in each case, a 500-10 collected for geochemical submitted to MinAnalytical Ltd in Perth for sample pre Samples were dried and produce a representative for analysis.  Au, Pt and Pd were analysed Digestion (hydrofluoric, hydrochloric acids) with an — MA4010).  Horizon Minerals stated to determined by 50g fire ass acid digest and hydrochlor Pb, Zn, Ni, Co and As at Ai	
commodities or mineralisation types (e.g. submarine nodules) may warrant disclosure of detailed information.  Interminis 2017 NQ displayed based on geological intermetre. Samples of 1.0 to 3 geochemical analysis by Perth, WA.  Interminis 2011 – 2012 submitted to Aurum Labor for sample preparation and Following sample preparation and Following sample was submanalysis by Aqua Regia Detection limit for Cu was submanalysis by Aqua Regia Detection limit for Cu was submitted to check the analytical results. Standard with satisfactory results on For Mithril's 2013 resampling In each case, a 500-10 collected for geochemical submitted to MinAnalytical Ltd in Perth for sample pre Samples were dried and produce a representative for analysis.  Au, Pt and Pd were analysis ICPMS finish (method elements were analysis Digestion (hydrofluoric, hydrochloric acids) with an – MA4010).  Horizon Minerals stated the determined by 50g fire as acid digest and hydrochlorb, Zn, Ni, Co and As at Air Air and Air	l was initially sampled in 4m tes and anomalous intervals n lengths.
submitted to Aurum Labor for sample preparation and Following sample preparation and Following sample preparation submitted to Manalysis by Aqua Regia Detection limit for Cu was a Random 50g Fire Assays (also taken to check the analytical results. Standard with satisfactory results on For Mithril's 2013 resampli In each case, a 500-100 collected for geochemical submitted to MinAnalytical Ltd in Perth for sample pre Samples were dried and produce a representative for analysis.  Au, Pt and Pd were analysed CPMS finish (method elements were analysed Digestion (hydrofluoric, hydrochloric acids) with an — MA4010).  Horizon Minerals stated to determined by 50g fire ass acid digest and hydrochlor Pb, Zn, Ni, Co and As at Air Air Manalysis.	NQ diamond drill programme samples which were collected ral intervals from 0.25 to 1.0 1.0 to 3.0kg were collected for rais by ALS Laboratories in
50g sub-sample was submanalysis by Aqua Regia Detection limit for Cu was submanalysis by Aqua Regia Detection limit for Cu was submanalytical results. Standard with satisfactory results on For Mithril's 2013 resampling In each case, a 500-100 collected for geochemical submitted to MinAnalytical Ltd in Perth for sample presume Samples were dried and produce a representative for analysis.  Au, Pt and Pd were analyses ICPMS finish (method elements were analyses Digestion (hydrofluoric, hydrochloric acids) with an MA4010).  Horizon Minerals stated to determined by 50g fire ass acid digest and hydrochlope, Zn, Ni, Co and As at Augent Samples was submitted to Check the intervention of the standard with satisfactory results on the sample submitted to the sample submitted	2012 RC drill samples were Laboratories Pty Ltd in Perth ion and analysis.
also taken to check the analytical results. Standard with satisfactory results on For Mithril's 2013 resampling In each case, a 500-100 collected for geochemical submitted to MinAnalytical Ltd in Perth for sample presults and produce a representative for analysis.  Au, Pt and Pd were analysed ICPMS finish (method elements were analysed Digestion (hydrofluoric, hydrochloric acids) with an — MA4010).  Horizon Minerals stated to determined by 50g fire ass acid digest and hydrochlor Pb, Zn, Ni, Co and As at All	preparation, a representative s submitted for copper and gold Regia with an ICPMS finish. u was 5ppm, Au 0.01 ppm.
In each case, a 500-100 collected for geochemical submitted to MinAnalytical Ltd in Perth for sample pre Samples were dried and produce a representative for analysis.  Au, Pt and Pd were analysed ICPMS finish (method elements were analysed Digestion (hydrofluoric, hydrochloric acids) with an — MA4010).  Horizon Minerals stated to determined by 50g fire ass acid digest and hydrochlor Pb, Zn, Ni, Co and As at All	ssays (with ICPMS finish) were the the initial Aqua Regia gold tandards and Blanks were used tults on all elements.
collected for geochemical submitted to MinAnalytical Ltd in Perth for sample pre Samples were dried and produce a representative for analysis.  Au, Pt and Pd were analyse ICPMS finish (method elements were analysed Digestion (hydrofluoric, hydrochloric acids) with an — MA4010).  Horizon Minerals stated to determined by 50g fire ass acid digest and hydrochlor Pb, Zn, Ni, Co and As at All	sampling the following applies:
produce a representative for analysis.  Au, Pt and Pd were analysed ICPMS finish (method elements were analysed Digestion (hydrofluoric, hydrochloric acids) with an — MA4010).  Horizon Minerals stated to determined by 50g fire associd digest and hydrochlor Pb, Zn, Ni, Co and As at All	500-1000g grab sample was emical analysis. Samples were alytical Laboratory Services Pty ple preparation and analysis.
ICPMS finish (method - elements were analysed Digestion (hydrofluoric, hydrochloric acids) with an — MA4010).  Horizon Minerals stated to determined by 50g fire associd digest and hydrochloopb, Zn, Ni, Co and As at Alexandra (method - elements were analysed by the state of the	ed and pulverised (75µm) to ntative 25g or 50g sub-sample
determined by 50g fire ass acid digest and hydrochlo Pb, Zn, Ni, Co and As at A	analysed by Fire Assay with an thod - FA25MS3). All other nalysed using a Four Acid uoric, nitric, perchloric and with an ICPOES finish (method
with regular laboratory QA/	stated that 2019 assays were fire assay for Au and BM3AG 3 drochloric acid solution for Cu, As at Aurum laboratories Perth, ory QA/QC checks.
techniques open-hole hammer, rotary air blast, hammer bit. Drill rig details	ut with a 133 mm face sampling details unknown.
	as 47.6mm/NQ diameter core estcore Boart Longyear LF90D eters not available.



Criteria	JORC Code explanation	Commentary
Drill sample recovery	Method of recording and assessing core and chip sample recoveries and	RC programme drill sample recovery details not recorded to 2012.
	results assessed.	2019 RC drill programme recovery was assessed by comparing drill chip volumes (piles) for individual meters. Estimates of sample recoveries were recorded by the Horizon field staff. Routine checks for correct sample depths are undertaken every RC rod (6m). RC sample recoveries were visually checked for recovery, moisture and contamination.
		Horizon stated that the 2019 RC programme drilling conditions were generally good and that sampled intervals were dry. Horizon believed that the samples were representative, though some bias may occur in areas of poor sample recovery which was logged where rarely encountered. At depth there were some wet samples and these were recorded as and when they occurred.
		2017 diamond drill programme core recoveries were recorded by the Westcore driller and checked by Mithril field staff.
	Measures taken to maximise sample recovery and ensure representative nature of the samples.	RC programme drill sample recovery details not recorded to 2012.
		The 2017 diamond drill programme utilised HQ drilling and split sets to maximise core recovery in near surface weathered and broken ground.
		Horizon noted that the 2019 RC programme drilling conditions were good and sampled intervals were generally dry. Horizon believed that the samples were representative, though some bias may occur in areas of poor sample recovery which was logged where rarely encountered. At depth there were some wet samples, these were recorded as and when they occurred.
	Whether a relationship exists between sample recovery and grade and whether sample bias may have occurred due to preferential loss/gain of fine/coarse material.	No sample bias has been identified by Intermin, Mithril or Horizon to date.
Logging	Whether core and chip samples have been geologically and geotechnically logged to a level of detail to support	2004-2005 RC drill programmes logging was completed by Intermin to a level of detail sufficient to support inferred resources only.
	appropriate Mineral Resource estimation, mining studies and metallurgical studies.	2011-2012 RC drill programme detailed logging was completed by Mithril Resources geological staff.
		2017 diamond programme was logged in detail by Mithril geological staff for collar, drilling, lithology, sample, survey and magnetic susceptibility.
		2019 Drill chip logging was completed on one metre intervals at the rig by the Horizon Minerals



Criteria	JORC Code explanation	Commentary
		geologist. The log was made to standard logging sheets and then transferred to Micromine database files for storage and analysis.
	Whether logging is qualitative or quantitative in nature. Core (or costean, channel, etc) photography.	RC drilling programme logging was stated to be qualitative in nature by Intermin and Mithril. Mithril photographed 2011-2012 RC drill chips.
		2017 Diamond core logging was stated to be qualitative in nature by Mithril. All core was photographed by Mithril.
	The total length and percentage of the relevant intersections logged.	Intermin, Mithril and Horizon state that all RC and diamond drilling intervals were logged.
Sub- sampling techniques	If core, whether cut or sawn and whether quarter, half or all core taken.	2017 diamond drilling programme 0.25m to 1.0m NQ core samples cut by Mithril and despatched to ALS Perth for analysis.
and sample preparation	If non-core, whether riffled, tube	Intermin RC drilling samples to 2012:
	sampled, rotary split, etc and whether sampled wet or dry.	4m composite RC drill samples were taken by using a PVC spear (75mm diameter) being thrust to the bottom of the green plastic RC bag with 1 scoop per sample taken.  1m single splits were taken off the rig mounted cyclone/splitter unit. These were placed on top of
		the green plastic RC drill bags and ultimately gathered and sent to the laboratory after the 4m composite results were known. Single samples deemed to have little Cu or Au were not assayed. The splitter/cyclone was routinely cleaned to avoid sample contamination
		Horizon 2019 RC drilling programme:
		4m composite and 1m RC samples taken.
		RC samples were collected from the drill rig by scooping each 1m collection bag and compiling a 4m composite sample. Single splits were automatically taken off the rig cyclone splitter and despatched to the assay laboratory when anomalous grades were returned in 4m composites.
		No wet samples intersecting mineralisation were noted by Horizon.
	For all sample types, the nature, quality and appropriateness of the sample	Intermin RC drilling to 2012, Mithril 2013 resampling, Horizon 2019 RC drilling:
	preparation technique.	Sample preparation techniques were industry standard practice. Oven dried at 110°C before crushing and pulverizing 80% passing <75µm.
		Mithril diamond drilling 2017:



Criteria	JORC Code explanation	Commentary
		Sample preparation techniques were industry standard practice. Oven dried at 110°C before crushing and pulverizing 90% passing <75µm.
	Quality control procedures adopted for all sub-sampling stages to maximise representivity of samples.	Intermin and Horizon RC drilling programmes was completed using professional drilling contractors under the supervision of Intermin and Horizon geological personnel to ensure that quality control procedures such as cleaning the drill rig splitter / cyclones and maintaining consistent sample weights was maintained.  Mithril 2017 diamond drilling samples were industry standard ½ cores cut from the NQ diameter diamond core samples.
	Measures taken to ensure that the	Intermin RC drilling to 2012: unknown
	sampling is representative of the in-situ material collected, including for instance results for field duplicate/second-half sampling.	Mithril 2013: No field duplicates taken. Samples were <1kg to ensure the full sample was crushed and pulverised.
	, , , , , ,	Mithril 2017 diamond programme: ½ NQ core retained and available for further analysis if required.
		Horizon 2019: No field duplicates. Laboratory duplicate testing results provided to Horizon.
	Whether sample sizes are appropriate to the grain size of the material being	Intermin RC drilling to 2012 and Mithril 2013 resampling: unknown
	sampled.	Mithril 2017 diamond drilling: Industry standard sample sizes considered appropriate by Mithril for the mineralisation style.
		Horizon 2019 RC drilling:
		Sample sizes were considered appropriate by Horizon for the exploration method and produce results to indicate degree and extent of mineralisation.
Quality of assay data	The nature, quality and appropriateness of the assaying and	Intermin RC drilling to 2012 and Mithril 2013 resampling:
and laboratory tests	laboratory procedures used and whether the technique is considered partial or total.	Mithril considered that four acid digests, aqua regia digests and Fire Assay for selected elements was appropriate for the type of exploration undertaken. Four acid and aqua regia digests are considered partial techniques and Fire Assay is considered a total technique.
		Mithril 2017 diamond drilling:
		Fire Assay and a four-acid digest are considered near total digest and are appropriate for the type of exploration undertaken.
		Horizon 2019 RC drilling:
		1m RC samples were assayed for gold by Fire Assay (FA50) and base metals by BM3AG / AAS by Aurum Labs (Perth). The method is equivalent to a 4-acid digest industry standard total analysis.



Criteria	JORC Code explanation	Commentary		
	For geophysical tools, spectrometers, handheld XRF instruments, etc, the parameters used in determining the	No geophysical tools or methods were used by Intermin or Horizon in their RC drilling programmes.		
	analysis including instrument make and model, reading times, calibrations factors applied and their derivation, etc.	Mithril utilised a handheld XRF instrument (NITON) during the 2017 diamond drilling programme to assist with identifying anomalous base metal zones. Magnetic susceptibility readings were also taken of each sample prior to despatch to the assay laboratory.		
	Nature of quality control procedures	Intermin RC drilling to 2012:		
	adopted (e.g. standards, blanks, duplicates, external laboratory checks)	Mithril 2013 stated that standards and Blanks were used with satisfactory results on all elements.		
	and whether acceptable levels of accuracy (i.e. lack of bias) and	Mithril resampling 2013:		
	precision have been established.	Mithril stated that 1 in 8 samples were repeated and regular standards and blanks were inserted. Results showed an acceptable level of accuracy, precision and repeatability.		
		Horizon 2019:		
		Laboratory QA/QC utilised only. QC results (blanks, duplicates, standards) were reported to Horizon who believed them to be acceptable.		
Verification	The verification of significant	Intermin RC drilling to 2012:		
of sampling and assaying	intersections by either independent or alternative company personnel.	Mithril personnel reviewed Intermin's original results.		
		Mithril resampling 2013:		
		Resampling results were reviewed and verified by Mithril's Geology Manager. Where the same elements have been analysed for, Mithril's newly obtained results were compared to those originally obtained by Intermin.		
		Horizon 2019:		
		Not undertaken.		
	The use of twinned holes.	Intermin RC drilling to 2012:		
		None drilled.		
		Mithril resampling 2013:		
		None drilled.		
		Horizon 2019:		
		None drilled		
	Documentation of primary data, data	Intermin RC drilling to 2012:		
	entry procedures, data verification, data storage (physical and electronic) protocols.	Primary data (i.e. geological description and location information) was entered into field note books by Intermin personnel and digitised in Microsoft Excel.		



Criteria	JORC Code explanation	Commentary
		Mithril resampling 2013:
		Primary data (i.e. geological description and location information) was entered into field note books and digitised in Microsoft Excel.
		Horizon 2019:
		Field data was entered notebooks or Excel spreadsheets then transferred to Micromine database files.
	Discuss any adjustment to assay data.	All previous operators state that no data was adjusted.
Location of	Accuracy and quality of surveys used to	Intermin RC drilling to 2012:
data points	locate drill holes (collar and down-hole surveys), trenches, mine workings and other locations used in Mineral	Collar locations recorded with a handheld GPS with an accuracy of +/- 5m.
	Resource estimation.	Mithril resampling 2013:
		Mithril confirmed the location of a number of drill holes within the Nanadie Well Deposit area with a DGPS, accuracy +/- 0.5m. These are noted in the collar location tables.
		Horizon 2019:
		Drillhole collars surveyed with an RTK-DGPS, accuracy +/-0.5m.
	Specification of the grid system used.	GDA94, zone 50.
	Quality and adequacy of topographic	Intermin RC drilling to 2012:
	control.	Not undertaken.
		Mithril resampling 2013:
		Not undertaken.
		Horizon 2019:
		Not undertaken – stated low relief topography would not materially affect the interpretation of mineralisation widths.
		Cyprium 2020:
		Digital terrain model constructed from existing drillhole surveys and adjusted where low accuracy GPS pickups created obvious anomalies in the low relief project area. Drone terrain survey proposed for late 2020/early 2021.
Data spacing and distribution	Data spacing for reporting of Exploration Results.	Drillholes are evenly spaced as detailed on the plans and sections in the body of the announcement. They are suitable for 2004 JORC inferred resource estimation. Infill drilling is required to define a 2012 JORC compliant resource.



Criteria	JORC Code explanation	Commentary
	Whether the data spacing, and distribution is sufficient to establish the degree of geological and grade continuity appropriate for the Mineral Resource and Ore Reserve estimation procedure(s) and classifications applied.	Intermin considered the data spacing to be sufficient to define mineralisation to a 2004 JORC inferred standard.
	Whether sample compositing has been applied.	As detailed previously 4m RC drill sample composites were taken by Intermin for first pass assaying.
Orientation of data in relation to geological structure	Whether the orientation of sampling achieves unbiased sampling of possible structures and the extent to which this is known, considering the deposit type.	The strike of the Nanadie Well supergene mineralisation is North to North-northwest and drilling is well aligned to achieve unbiased sampling along the strike of the deposit. The supergene mineralisation is flat lying and has been tested by drillholes dipping -60° with 090 and 270 azimuths. These drillholes will return samples at 70 to 80% true width of the supergene mineralisation and given their even spacing will not introduce sample bias.
	If the relationship between the drilling orientation and the orientation of key mineralised structures is considered to have introduced a sampling bias, this should be assessed and reported if material.	Not applicable, no sample bias introduced.
Sample security	The measures taken to ensure sample security.	Samples were collected on site under supervision of the responsible Intermin, Mithril or Horizon geologist. The project is remote and visitors need permission to visit site. Once collected samples were bagged and transported to Meekatharra and then Perth for analysis. Dispatch and consignment notes were delivered and checked for discrepancies, none were noted by the analytical labs, Intermin, Mithril or Horizon.
Audits or reviews	The results of any audits or reviews of sampling techniques and data.	Mithril conducted a detailed review of the data returned from Intermin drilling programmes to 2012 and no discrepancies were noted.  Mithril procedures and results to 2019 were reviewed by the Geology Manager and Managing
		Director and no discrepancies were noted.  Horizon 2019 results have not been reviewed or audited.



# Section 2 Reporting of Exploration Results

(Criteria listed in the preceding section also apply to this section.)

0.11	10000	
Criteria	JORC Code explanation	Commentary
Mineral tenement and land tenure status	Type, reference name/number, location and ownership including agreements or material issues with third parties such as joint ventures, partnerships, overriding royalties, native title interests, historical sites, wilderness or national park and environmental settings.	<ul> <li>E51/1040 and MLA 51/887, Cyprium Metals 100% ownership.</li> <li>Royalties payable to a syndicated comprising of WS Hitch, KW Wolzak, PW Askins, Tyson Resources PL of:         <ul> <li>0.735% of the revenue received from the sale of copper metal or concentrate from the tenement,</li> <li>0.49% for the revenue received from the sale of any other metal, mineral or ore from the tenement.</li> </ul> </li> </ul>
	The security of the tenure held at the time of reporting along with any known impediments to obtaining a licence to operate in the area.	The tenement is in good standing.
Exploration done by other	Acknowledgment and appraisal of exploration by other parties.	1970 Kia Ora Gold Corporation – regional reconnaissance exploration.
parties		1976-1977 BHP Ltd. Mapping, surface sampling, 72 RAB drillholes and geophysical surveys.
		1987-1993 Dominion Mining Ltd. Mapping. Surface, rock chip and lag sampling, 126 RAB drillholes, 9 RC drillholes.
		1995-1996 Newcrest Mining Ltd. Lag sampling, 63 RAB drillholes.
		1999 Dominion Mining Ltd. 14 RAB drillholes.
		2004-2013 Intermin Resources Ltd. 185 RC drillholes. 2004 JORC inferred mineral resource estimate of 36.07Mt @ 0.42% Cu in September 2013.
		Mithril Ltd 2013-2019. Ground geophysical surveys. 36 RC drillholes. 1 diamond drillhole.
		Intermin Resources Ltd / Horizon Minerals Ltd 2019. 14 RC drillholes and mining lease application M/51/887
Geology	Deposit type, geological setting and style of mineralisation.	Magmatic Cu/Au/Ni/PGE deposit hosted in structurally deformed archaean gabbros norites and metagabbros with 1 to 25m of quaternary alluvial and aeolian barren cover.
		Flat lying supergene Cu/Au mineralisation occurs at the top of the current and paleo water table levels.



Criteria	JORC Code explanation	Commentary
Drill hole Information	A summary of all information material to the understanding of the exploration results including a tabulation of the following information for all Material drill holes:	Refer to Tables 1 and 2 in the body of this announcement
	easting and northing of the drill hole collar	
	elevation or RL (Reduced Level – elevation above sea level in metres) of the drill hole collar	
	dip and azimuth of the hole	
	down hole length and interception depth	
	hole length.	
	If the exclusion of this information is justified on the basis that the information is not Material and this exclusion does not detract from the understanding of the report, the Competent Person should clearly explain why this is the case.	No information is excluded.
Data aggregation methods	In reporting Exploration Results, weighting averaging techniques, maximum and/or minimum grade truncations (e.g. cutting of high grades) and cut-off grades are usually Material and should be stated.	No weighting, averaging or cut-off calculations apply to this announcement.
	Where aggregate intercepts incorporate short lengths of high-grade results and longer lengths of low-grade results, the procedure used for such aggregation should be stated and some typical examples of such aggregations should be shown in detail.	All aggregate assay intervals reported in Table 1 are comprised of 1m split or 4m composite downhole intervals. Intercept selection is detailed in the notes accompanying Table 1 in the body of the announcement.
	The assumptions used for any reporting of metal equivalent values should be clearly stated.	No metal equivalent calculations were applied.
Relationship between mineralisation widths and	These relationships are particularly important in the reporting of Exploration Results.	The supergene mineralisation is flat lying and true mineralisation widths are 70% to 80% of downhole widths where drillholes have -60° dip.



Criteria	JORC Code explanation	Commentary
intercept lengths	If the geometry of the mineralisation with respect to the drill hole angle is known, its nature should be reported.	As above.
	If it is not known and only the down hole lengths are reported, there should be a clear statement to this effect (e.g. 'down hole length, true width not known').	Downhole lengths reported.
Diagrams	Appropriate maps and sections (with scales) and tabulations of intercepts should be included for any significant discovery being reported These should include, but not be limited to a plan view of drill hole collar locations and appropriate sectional views.	Included in the body of the report.
Balanced reporting	Where comprehensive reporting of all Exploration Results is not practicable, representative reporting of both low and high grades and/or widths should be practiced to avoid misleading reporting of Exploration Results.	Included in Table 1 for the Nanadie Well supergene mineralisation as interpreted by Cyprium Metals Ltd.
Other substantive exploration data	Other exploration data, if meaningful and material, should be reported including (but not limited to): geological observations; geophysical survey results; geochemical survey results; bulk samples – size and method of treatment; metallurgical test results; bulk density, groundwater, geotechnical and rock characteristics; potential deleterious or contaminating substances.	All previous material geological work pertaining to the Nanadie Well supergene mineralisation is reported in this announcement.
		Other geological and geophysical work relating to Nanadie Well has been reported by previous operators - see ASX releases from Intermin Resources Limited (IRC), Mithril Ltd (MTH) and Horizon Minerals (HRZ). These can be accessed by their respective codes on the ASX web site, announcement section.
		Other modifying factors such as metallurgical, environmental, hydrological and geotechnical factors have not been investigated at Nanadie Well.
Further work	The nature and scale of planned further work (e.g. tests for lateral extensions or depth extensions or large-scale stepout drilling).	Further definition and extension drilling programmes are currently being planned.
		The applicability of geophysical programmes are currently being investigated.
		Proposed work programme details will be announced when complete.
	Diagrams clearly highlighting the areas of possible extensions, including the main geological interpretations and future drilling areas, provided this information is not commercially sensitive.	Undergoing compilation and review – to be released when available.