

20 November 2020

Jaguar Central Deposit continues to grow with more outstanding wide, shallow nickel sulphide intercepts

Drilling delineates a +500m long sub-horizontal high-grade shoot with low strip ratio potential

> In-fill diamond drilling continues to intersect significant thick semi-massive to massive nickel sulphides at the <u>Jaguar Central Deposit</u>, with new assays including:

- **3.3m at 1.72% Ni**, 0.12% Cu and 0.04% Co from 57.0m in hole JAG-DD-20-075;
- 47.1m at 1.37% Ni, 0.08% Cu and 0.03% Co from 65.9m in hole JAG-DD-20-075, including
 13.1m at 2.34% Ni, 0.15% Cu and 0.05% Co from 65.9m; and
- <u>53.0m at 0.94% Ni</u>, 0.03% Cu and 0.03% Co from 25.0m in hole JAG-DD-20-080, including:
 <u>12.7m at 1.99% Ni</u>, 0.02% Cu and 0.08% Co from 50.0m
- Since the June 2020 JORC Mineral Resource Estimate (MRE), the Jaguar Central Deposit has consistently delivered thick semi-massive to massive nickel sulphides intersections and remains open at depth and along strike to the east.
- > Significant assays received since the June 2020 MRE (and previously released to the market) include:
 - > 33.7m at 2.23% Ni, from 45.6m in drill hole JAG-DD-20-056, including
 - **10.4m at 3.35% Ni**, from 45.6m; and
 - o **15.5m at 2.53% Ni**, from 63.8m;
 - 15.0m at 2.42% Ni, from 69.0m in drill hole JAG-DD-20-057, including
 6.0m at 3.34% Ni, from 78.0m;
 - 8.2m at 1.22% Ni, from 91.8m in drill hole JAG-DD-20-057
 - > 44.9m at 1.36% Ni, from 128.0m in drill hole JAG-DD-20-070, including:
 - 10.2m at 2.22% Ni, from 148.6m in JAG-DD-20-070; and
 - o **7.8m at 2.01% Ni**, from 165.0m in JAG-DD-20-070;
 - > **11.2m at 1.35% Ni**, from 54.7m in drill hole JAG-DD-20-051;
 - 59.6m at 0.95% Ni, from 83.0m in drill hole JAG-DD-20-051;
 - 44.9m at 1.07% Ni, from 13.5m in drill hole JAG-DD-20-074;
 - 30.0m at 0.93% Ni, from 19.0m in drill hole JAG-DD-20-073;
 - 11.3m at 1.96% Ni, from 188.0m in drill hole JAG-DD-20-065;
 - > 27.6m at 0.90% Ni, from 28.0m in drill hole JAG-DD-20-059; and
 - > 24.3m at 0.83% Ni, from 105.8m in drill hole JAG-DD-20-059.
- Five rigs on site operating on double-shift four diamond rigs focused on resource development and growth (in-fill and step-out drilling) and one RC rig focused on high-impact greenfields exploration drilling.
- Strong cash position of over \$25 million to drive ongoing exploration and project development with a JORC MRE update and Scoping Study to be delivered in Q1 2021.

Centaurus Metals (ASX Code: **CTM**) is pleased to report further outstanding high-grade nickel sulphide results from ongoing resource in-fill, extensional and step-out drilling at the Jaguar Central Deposit, part of its 100%-owned **Jaguar Nickel Sulphide Project** in the Carajás Mineral Province of northern Brazil.

Australian Office Centaurus Metals Limited Level 3, 10 Outram St West Perth WA 6005 AUSTRALIA **Brazilian Office** Centaurus Brasil Mineração Ltda Avenida Barão Homem de Melo, 4391 Salas 606 e 607 - Estoril CEP: 30.494.275, Belo Horizonte MG BRAZIL ASX: CTM ACN 009 468 099 office@centaurus.com.au T: +61 8 6424 8420



Centaurus' Managing Director, Mr Darren Gordon, said recent drilling continued to validate the potential of the Jaguar Central Deposit to provide low strip ratio, high-grade ore in the early part of the proposed mine plan for the Jaguar Project.

"We have intersected significant wide zones of high-grade mineralisation in a flat-lying shoot extending over approximately 500 metres of strike at the Jaguar Central Deposit, and the favourable geometry of the mineralisation is expected to be advantageous in providing early project payback under any development scenario.

"Much of the recent successful drilling at Jaguar Central sits outside the existing Mineral Resource and we remain confident that we should be able to lift the overall Jaguar Central contribution to the Mineral Resource Estimate as part of the Resource upgrade due in early 2021.

"We believe that the intersections generated from drilling at Jaguar Central over the last couple of months represent some of the best near surface nickel sulphide intersections seen in the market for some time and the results continue to support our view that the Jaguar Project is well on its way to being one of the few nickel sulphide projects to be developed over the next 2-3 years.

"The Scoping Study work is progressing well and we remain on track to deliver the Scoping Study results to the market in Q1 2021, after we have delivered our planned Mineral Resource upgrade.

"Four diamond rigs and one RC rig are on site drilling double-shift with a significant portion of the current drilling targeted at upgrading Inferred Resources into the Indicated category while also allowing the Company to drill some significant step-out holes into a number of the deeper prospective targets at the known mineral deposit areas."

The Jaguar Central Deposit

The Company's maiden JORC MRE for the Jaguar Nickel Sulphide Project, released in June 2020, of **48.0Mt at 1.08% Ni for 517,500 tonnes of contained nickel** (see Table 2), included 7.4Mt at 1.13% Ni for more than 80kt of contained nickel for the Jaguar Central deposit. The **high grade MRE of 20.6Mt at 1.56% Ni for 321,400 tonnes of contained nickel** included a near-surface component at the Jaguar Central Deposit of 4.1Mt at 1.44% Ni for ~60kt of contained nickel (see Table 2).

Successful step-out and extensional drilling continues to demonstrate the outstanding potential to increase the global Jaguar JORC MRE, while shallow in-fill and extensional drill holes – such as those seen in the latest drilling from Jaguar Central – are expected to help build on the high-grade component of the MRE.

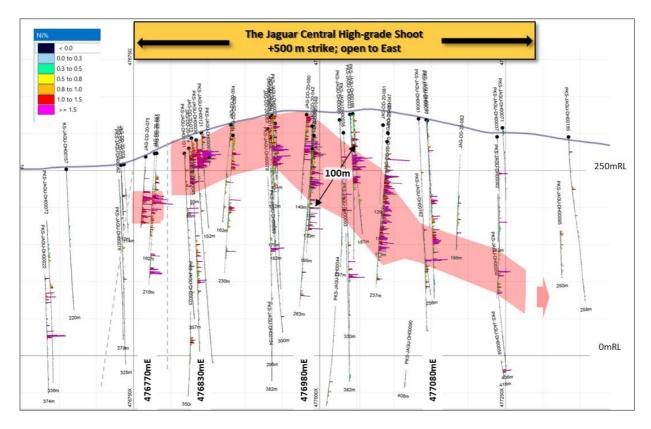
The Jaguar Central Deposit currently represents 16% of the global June 2020 MRE. The results reported in this announcement, together with the consistent thick high-grade results that have been generated from the Jaguar Central drilling subsequent to the delivery of the maiden MRE, continue to demonstrate that the Deposit is likely to grow and play an important role in the early stages of the mining schedule of the Jaguar Project given its outstanding potential to deliver low-strip ratio, high-grade mineralisation.

New drilling at Jaguar Central since the June 2020 MRE has consistently intersected a thick, shallow high-grade mineralised shoot that that starts from close to surface at the western end of the Deposit on section 476770mE (Figure 1) and plunges sub-horizontally to the east across nine drill sections and more than 500m of strike. The mineralised shoot is up to 70m wide and over 100m deep on some sections, as can be seen in the Long-Section in Figure 1 and Cross-Sections in Figures 2 to 3.

Nickel grades within the mineralised shoot are consistently over 1.0% nickel with outstanding continuous downhole intersections such as **33.7m at 2.23% Ni (**JAG-DD-20-056), **31.4m at 2.47% Ni (**PKS-JAGU-DH00030) and **67.3m at 1.20% Ni** (JAG-DD-20-047). The in-fill assay results reported in this announcement, combined with visual observations of sulphide mineralisation in recent step-out drilling, continue to confirm this interpretation.



Figure 1 – The Jaguar Central Deposit Long-Section looking north showing the high-grade mineralisation shoot (red) with the location of the Cross-Sections in Figures 2-3 shown.



A flat-lying high-grade shoot with this favourable geometry lends itself extremely well to a low-strip ratio starter pit. An optimum scheduling scenario has the potential to deliver low cost high-grade material to the plant during the project payback period.

Highlights of the new assay results from the Jaguar Central Deposit include the following down-hole intervals (see Table 1 for complete results and cross-sections in Figures 2 and 3 and drill-hole locations in Figure 5):

Hole JAG-DD-20-075

- > 3.3m at 1.72% Ni, 0.12% Cu and 0.04% Co from 57.0m
- > 47.1m at 1.37% Ni, 0.08% Cu and 0.03% Co from 65.9m, including
 - o **13.1m at 2.34% Ni**, 0.15% Cu and 0.05% Co from 65.9m

Hole JAG-DD-20-080

- > 25.0m at 1.02% Ni, 0.15% Cu and 0.02% Co from surface¹
- > 53.0m at 0.94% Ni, 0.03% Cu and 0.03% Co from 25.0m
 - o **12.7m at 1.99% Ni,** 0.02% Cu and 0.08% Co from 50.0m

The Jaguar Central Deposit is hosted in a strongly sheared felsic dacite with the primary high-grade zone extending over 500m of strike. Multiple zones of sub-vertical semi-massive and massive sulphides up to 30m wide within broader mylonite zones that host medium to low-grade stringer sulphides extend from surface to more than 300m depth and remain open at depth and along strike to the east (see Figures 1 - 3 & 5).

¹ This intersection is an oxide interval



Figure 2 – The Jaguar Central Deposit: Cross-Sections 476770mE (left) and 476830mE (right) showing the drill intersections with DHEM conductor plates in dark blue and FLEM in light blue.

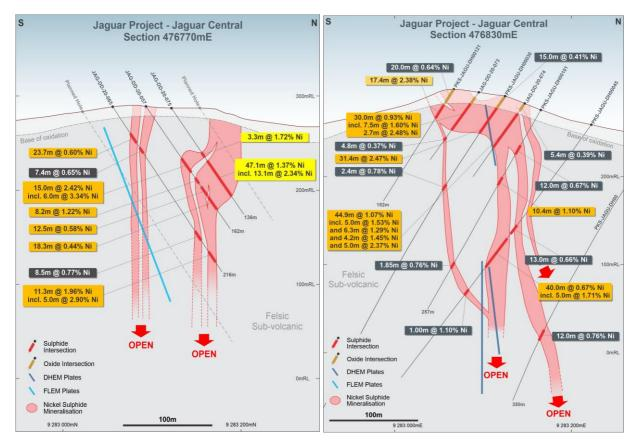
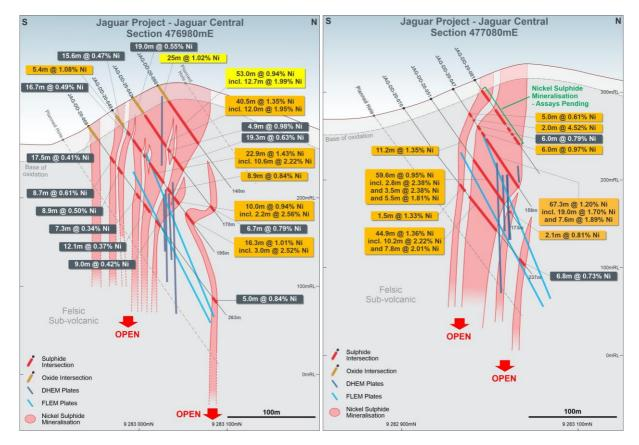


Figure 3 – The Jaguar Central Deposit: Cross-Sections 476980mE (left) and 477080mE (right) showing the drill intersections with DHEM conductor plates in dark blue and FLEM plates in light blue.





The Jaguar host rocks (mylonitic dacites and more competent granites) are highly resistive which, combined with the semi-massive to massive nickel sulphide mineralisation (see Figure 4 below), makes for an ideal targeting environment for electromagnetic surveys.

Both Down-Hole EM (DHEM) and surface Fixed-Loop EM (FLEM) surveys, have proven to be highly effective in identifying the semi-massive and massive sulphides and continue to generate new targets. Importantly, the DHEM and FLEM plates on the Jaguar Central sections above (shown in blue), and multiple adjacent sections, continue to show that the semi-massive and massive sulphide mineralisation remains open at depth and along strike to the east.

Additional drilling is already underway to test the electromagnetic conductor plates.

Figure 4 – Core photo from drill hole JAG-DD-20-075 (Jaguar Central); 65.9m to 79.0m down-hole: Stringer to semi-massive and massive sulphides (metallic bronze/yellow colour) with magnetite (black colour) mineralisation hosted in altered dacite. 15-20% sulphide content comprising pyrite, millerite, pentlandite and minor chalcopyrite – This interval returned 13.1m at 2.34% Ni, 0.15% Cu and 0.05% Co.





Eighteen drill holes have been completed at the Jaguar Central Deposit since the June 2020 MRE with only one drill hole not intersecting significant nickel sulphide mineralisation.

Results from drilling received since the June 2020 MRE include² (see Figure 5 for drill hole locations):

- > 33.7m at 2.23% Ni, from 45.6m in drill hole JAG-DD-20-056, including
 - o **10.4m at 3.35% Ni**, from 45.6m; and
 - **15.5m at 2.53% Ni**, from 63.8m;
- > 15.0m at 2.42% Ni, from 69.0m in drill hole JAG-DD-20-057, including
 - o **6.0m at 3.34% Ni**, from 78.0m;
- > 8.2m at 1.22% Ni, from 91.8m in drill hole JAG-DD-20-057
- > 44.9m at 1.36% Ni, from 128.0m in drill hole JAG-DD-20-070, including:
 - o **10.2m at 2.22% Ni**, from 148.6m in JAG-DD-20-070; and
 - **7.8m at 2.01% Ni**, from 165.0m in JAG-DD-20-070;
- 11.2m at 1.35% Ni, from 54.7m in drill hole JAG-DD-20-051;
- 59.6m at 0.95% Ni, from 83.0m in drill hole JAG-DD-20-051;
- 44.9m at 1.07% Ni, from 13.5m in drill hole JAG-DD-20-074;
- 30.0m at 0.93% Ni, from 19.0m in drill hole JAG-DD-20-073;
- > **11.3m at 1.96% Ni**, from 188.0m in drill hole JAG-DD-20-065;
- > 27.6m at 0.90% Ni, from 28.0m in drill hole JAG-DD-20-059; and
- > 24.3m at 0.83% Ni, from 105.8m in drill hole JAG-DD-20-059.

The new results also continue to correlate very well with the Company's initial drilling at Jaguar Central along with the historical results that underpinned the June 2020 MRE that included (see Figure 5 for drill hole locations):

- > 31.4m at 2.47% Ni from 15.3m in drill hole PKS-JAGU-DH00030;
- 67.3m at 1.20% Ni from 67.0m in drill hole JAG-DD-20-047;
- 26.0m at 2.13% Ni from 66.0m in drill hole PKS-JAGU-DH00033;
- 40.5m at 1.35% Ni, from 20.0m in drill hole JAG-DD-20-042;
- > **12.5m at 3.15% Ni** from 28.7m in drill hole PKS-JAGU-DH00121.
- 22.9m at 1.43% Ni, from 72.0m in drill hole JAG-DD-20-049, including
 - o **10.6m at 2.22% Ni**, from 72.0m; and
- > **16.3m at 1.01% Ni**, from 140.8m in drill hole JAG-DD-20-049.

There are currently four diamond rigs on site working double-shift.

With in-fill drilling nearing completion for the pending JORC MRE upgrade (expected to be complete in early 2021), one rig is continuing to drill the Jaguar Central Deposit with a focus on extending the strike length of the flat-lying high-grade mineralised shoot. EM conductor plates at Jaguar Central continue to generate further extensional and step-out drill targets.

Two rigs are drilling at Jaguar South focusing on in-fill and extensional drilling of the near-surface high-grade mineralisation to ensure the upgrade of resource classification to Indicated for the next resource update can occur in a timely manner to underpin the planned release of the Jaguar Scoping Study in Q1 2021.

The fourth diamond rig is carrying out resource growth focused step-out drilling at both Jaguar South and the Onça Rosa Deposits. This rig is targeting a number of high-quality deeper targets, beyond the current Mineral Resource limits, where strong down-hole EM conductors remain untested and open at depth.

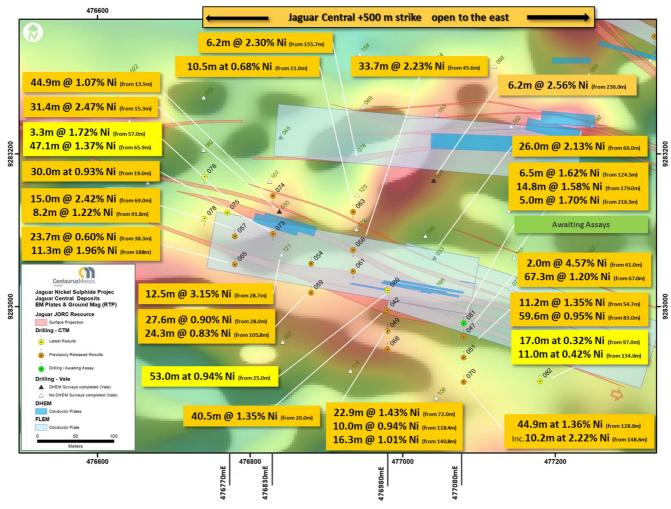
² Refer to ASX Announcements 11 June 2020, 6 August 2020, 12 October 2020 for CTM drill intersections results and 6 August 2019 for historical drill intersections results.



A Reverse Circulation (RC) rig is also on site carrying out greenfields exploration drilling at the Filhote Prospect, before moving to the Tigre and Leão Prospects (see Figure 6). Initial RC drilling productivity has been poor, hindered by equipment issues.

As a result, the drilling contractor has mobilised a replacement RC rig that will arrive on site in the coming days.

Figure 5 – The Jaguar Central Deposit with DHEM conductor plates (blue) and FLEM plates (light blue) overlaid on the Ground Magnetics Survey results (RTP) with location of the Cross-Sections in Figures 2-3 shown.



-ENDS-

For further enquiries please contact:

Nicholas Read

Read Corporate M: +61 419 929 046 T: +61 8 9388 1474 Authorised for release by:

Darren Gordon

Managing Director Centaurus Metals Ltd T: +61 8 6424 8420



Competent Persons Statement

The information in this report that relates to Exploration Results is based on information compiled by Mr Roger Fitzhardinge who is a Member of the Australasia Institute of Mining and Metallurgy. Mr Fitzhardinge is a permanent employee and shareholder of Centaurus Metals Limited. Mr Fitzhardinge has sufficient experience which is relevant to the style of mineralisation and type of deposit under consideration and to the activity which he is undertaking to qualify as a Competent Person as defined in the 2012 Edition of the 'Australasian Code for Reporting of Exploration Results, Mineral Resources and Ore Reserves'. Mr Fitzhardinge consents to the inclusion in the report of the matters based on his information in the form and context in which it appears.

The information in this report that relates to the new June 2020 Jaguar Mineral Resources is based on information compiled by Mr Lauritz Barnes (consultant with Trepanier Pty Ltd) and Mr Roger Fitzhardinge (a permanent employee and shareholder of Centaurus Metals Limited). Mr Barnes and Mr Fitzhardinge are both members of the Australasian Institute of Mining and Metallurgy. Mr Barnes and Mr Fitzhardinge have sufficient experience of relevance to the styles of mineralisation and types of deposits under consideration, and to the activities undertaken to qualify as Competent Persons as defined in the 2012 Edition of the Joint Ore Reserves Committee (JORC) Australasian Code for Reporting of Exploration Results, Mineral Resources and Ore Reserves. Specifically, Mr Fitzhardinge is the Competent Person for the database (including all drilling information), the geological and mineralisation models plus completed the site visits. Mr Barnes is the Competent Person for the construction of the 3-D geology / mineralisation model plus the estimation. Mr Barnes and Mr Fitzhardinge consent to the inclusion in this report of the matters based on their information in the form and context in which they appear.

Hole ID	Target	Easting	Northing	mRL	Azi	Dip	EOH Depth	From (m)	To (m)	Interval (m)	Ni %	Cu %	Со %
JAG-DD-20-075	Jaguar Central	476770	9283123	269	0	-55	136.45	57.00	60.25	3.25	1.72	0.12	0.04
								65.90	113.00	47.10	1.37	0.08	0.03
							Including	65.90	79.00	13.10	2.34	0.15	0.05
JAG-DD-20-076	Jaguar Central	476740	9283169	257	180	-55	110.00	50.50	53.00	2.50	0.57	0.02	0.02
JAG-DD-20-077	Onça Rosa	475690	9284976	239	180	-55	61.30	48.35	49.00	0.65	2.53	0.10	0.07
JAG-DD-20-078	Jaguar Central	476740	9283115	258	180	-55	113.50			No Significan	t Intersection		
JAG-DD-20-079	Jaguar South	477990	9282476	310	180	-55	191.70	48.30	52.15	3.85	0.64	0.02	0.01
								111.00	116.00	5.00	0.86	0.06	0.03
								128.45	133.00	4.55	0.37	0.04	0.02
								139.85	145.90	6.05	0.68	0.03	0.01
								156.00	158.00	2.00	0.73	0.02	0.02
JAG-DD-20-080	Jaguar Central	476980	9283023	326	0	-55	140.20	0.00	25.00	25.00*	1.02	0.15	0.02
								25.00	78.00	53.00	0.94	0.03	0.03
							Including	50.00	62.65	12.65	1.99	0.02	0.08
JAG-DD-20-081	Jaguar Central	477080	9282982	311	0	-55	129.30	Assays Pending					
JAG-DD-20-082	Jaguar Central	477180	9282904	295	0	-55	185.75	97.00	114.00	17.00	0.32	0.16	0.01
								134.00	145.00	11.00	0.42	0.02	0.02
								157.00	160.30	3.30	0.67	0.01	0.03
JAG-DD-20-083	Jaguar South	478040	9282348	350	180	-55	91.00	Assays Pending					
JAG-DD-20-084	Jaguar South	477888	9282189	372	0	-50	212.55			Assays	Pending		
JAG-DD-20-085	Jaguar South	478040	9282375	348	180	-55	161.60			Assays	Pending		
JAG-DD-20-086	Jaguar South	477940	9282330	347	180	-55	103.40	Assays Pending					
JAG-DD-20-087	Jaguar South	477980	9282389	324	180	-55	161.75	Assays Pending					
JAG-DD-20-088	Jaguar South	477839	9282209	374	0	-55	244.75	Assays Pending					
JAG-DD-20-089	Jaguar South	478090	9282573	316	0	-55	78.75	Assays Pending					
JAG-DD-20-090	Jaguar South	477980	9282349	337	180	-55	109.75	Assays Pending					
JAG-DD-20-091	Jaguar South	478090	9282453	315	180	-55	280.05	Assays Pending					
JAG-DD-20-092	Jaguar South	477685	9282435	327	0	-55	155.10	Assays Pending					
JAG-DD-20-093	Jaguar Central	476880	9282982	284	0	-55	282.60	Assays Pending					

Table 1 – Jaguar Nickel Sulphide Project – New Significant Intersection (Weighted averaging of grade/thickness; A minimum cutoff grade of 0.3% Ni; A maximum of 3.0 continuous metres of internal dilution (<0.3% Ni)). * Indicates oxide interval;



Table 2 – The Jaguar JORC Mineral Resource Estimate by Deposit

		Tonnes		Grade		Contained Metal Tonnes		
Deposit	Classification	Mt	Ni %	Cu %	Co ppm	Ni	Cu	Со
	Indicated	4.5	1.38	0.07	270	62,700	3,100	1,200
Jaguar South	Inferred	10.9	0.99	0.04	204	108,000	4,600	2,200
	Total	15.5	1.10	0.05	223	170,700	7,800	3,500
	Indicated	3.3	1.11	0.07	328	36,400	2,100	1,100
Jaguar Central	Inferred	4.1	1.14	0.06	267	47,000	2,700	1,100
	Total	7.4	1.13	0.06	294	83,400	4,800	2,200
	Indicated	1.8	1.15	0.16	344	20,200	2,700	600
Jaguar North	Inferred	1.1	1.13	0.29	327	12,100	3,100	400
	Total	2.8	1.14	0.21	338	32,300	5,800	1,000
Jaguar Central North	Inferred / Total	5.1	0.85	0.05	219	43,100	2,800	1,100
Jaguar Northeast	Inferred / Total	7.0	0.85	0.10	274	59,500	6,800	1,900
Jaguar West	Inferred / Total	4.5	0.90	0.04	169	41,000	2,000	800
	Indicated	9.6	1.25	0.08	303	119,300	8,000	2,900
Jaguar Deposits	Inferred	32.8	0.95	0.07	228	310,700	22,000	7,800
	Total	42.3	1.02	0.07	250	429,900	30,000	10,700
	Indicated	2.0	1.47	0.12	831	29,200	2,500	1,700
Onça Preta	Inferred	1.6	1.75	0.07	333	27,400	1,100	600
	Total	3.6	1.59	0.10	612	56,600	3,600	2,200
Onça Rosa	Inferred / Total	2.1	1.49	0.10	392	30,900	2,000	800
	Indicated	11.5	1.29	0.09	394	148,500	10,500	4,600
Jaguar MRE Total	Inferred	36.4	1.01	0.07	242	369,000	25,100	9,200
	Grand Total	48.0	1.08	0.07	288	517,500	35,600	13,800

* Within 200m of surface cut-off grade 0.5% Ni; more than 200m from surface cut-off grade 1.0% Ni; Totals are rounded to reflect acceptable precision, subtotals may not reflect global totals.

Table 3 – The Jaguar High-Grade JORC Mineral Resource Estimate (High-Grade MRE)

		Tonnes		Grade		Cont	ained Metal To	nnes
Classification	Ore Type	Mt	Ni %	Cu %	Co ppm	Ni	Cu	Со
	Transition Sulphide	0.2	1.45	0.10	380	2,300	200	100
Indicated	Fresh Sulphide	7.0	1.62	0.10	477	113,000	7,100	3,300
	Total Indicated	7.1	1.61	0.10	474	115,200	7,200	3,400
	Transition Sulphide	0.2	1.69	0.15	457	4,200	400	100
Inferred	Fresh Sulphide	13.2	1.53	0.10	369	201,900	12,800	4,900
	Total Inferred	13.4	1.54	0.10	372	206,100	13,200	5,000
Total		20.6	1.56	0.10	407	321,400	20,500	8,400

* Cut-off grade 1.0% Ni; Totals are rounded to reflect acceptable precision, subtotals may not reflect global totals.



Figure 6 – Jaguar Nickel Project showing the various Deposits (yellow) and Prospects (grey) locations overlain on Ground Magnetics (Analytic Signal).

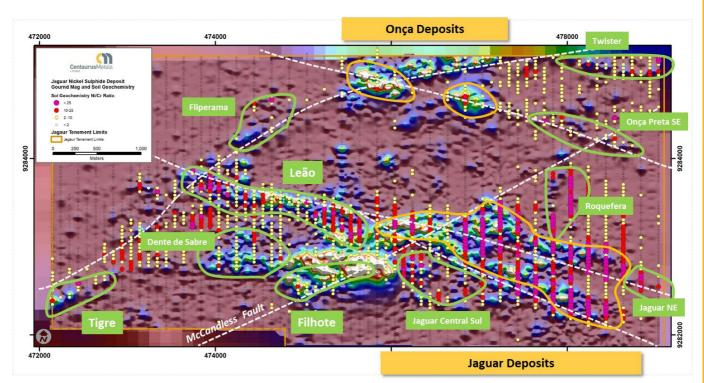




Figure 7 – Core photo from drill hole JAG-DD-20-080 (Jaguar Central); 50.0m to 62.65m down-hole: Stringer to semi-massive sulphides (metallic bronze/yellow colour) with magnetite (black colour) mineralisation hosted in altered dacite. 5-10% sulphide content comprising pyrite, millerite, pentlandite and minor chalcopyrite – This interval returned 12.7m at 1.99% Ni, 0.02% Cu and 0.08% Co from 50.0m.





Figure 8 – Core photo from drill hole JAG-DD-20-081 (Jaguar Central); 44.5m to 57.9m down-hole: Stringer to semi-massive sulphides (metallic bronze/yellow colour) with magnetite (black colour) mineralisation hosted in altered dacite. 5-10% sulphide content comprising pyrite, millerite, pentlandite and minor chalcopyrite – assays pending.

JAG-DD-20-081 44 5 46. 57.9m



APPENDIX A – Compliance Statements for the Jaguar Project

The following Tables are provided for compliance with the JORC Code (2012 Edition) requirements for the reporting of Exploration Results and Mineral Resources at the Jaguar Project.

SECTION 1 - SAMPLING TECHNIQUES AND DATA

(Criteria in this section apply to all succeeding sections).

Criteria	Commentary
Sampling techniques	 Historical soil sampling was completed by Vale. Samples were taken at 50m intervals along 200m
	spaced north-south grid lines.
	 Surface material was first removed, and sample holes were dug to roughly 20cm depth. A 5kg sample was taken from the subsoil. The sample was placed in a plastic sample bag with a sample
	tag before being sent to the lab.
	• Surface rock chip/soil samples were collected from in situ outcrops and rolled boulders and
	submitted for chemical analysis.
	• The historical drilling is all diamond drilling. Drill sections are spaced 100m apart and generally there is 50 to 100m spacing between drill holes on sections.
	• Core was cut and ¼ core sampled and sent to commercial laboratories for physical preparation and chemical assay.
	 At the laboratories, samples were dried (up to 105°C), crushed to 95% less than 4mm,
	homogenized, split and pulverized to 0.105mm. A pulverized aliquot was separated for analytical procedure.
	 Sample length along core varies between 0.3 to 4.0m, with an average of 1.48m; sampling was done
	according to lithological contacts and generally by 1m intervals within the alteration zones and 2m intervals along waste rock.
	• Current drilling is being completed on spacing of 100m x 50m or 50m x 50m. Sample length along
	core varies between 0.5 to 1.5m
	 Core is cut and ¼ core sampled and sent to accredited independent laboratory (ALS).
	• For metallurgical test work continuous downhole composites are selected to represent the
Duilling to the location	metallurgical domain and ¼ core is sampled and sent to ALS Metallurgy, Balcatta, Perth.
Drilling techniques	 Historical drilling was carried out between 2006 to 2010 by multiple drilling companies (Rede and Geosol), using wire-line hydraulic diamond rigs, drilling NQ and HQ core.
	 Vale drilled 169 drill holes for a total of 56,592m of drilling in the resource area. All drill holes were
	drilled at 55°-60° towards either 180° or 360°. Centaurus has completed 93 drill holes for a total of
	19,310 m of drilling. All drill holes were drilled at 55°-75° towards either 180° or 360°.
	• Current drilling is a combination of HQ and NQ core (Servdrill).
Drill sample recovery	Diamond Drilling recovery rates are being calculated at each drilling run.
	• For all diamond drilling, core recoveries were logged and recorded in the database for all historical
	and current diamond holes. To date overall recoveries are >98% and there are no core loss issues or
	significant sample recovery problems.
	 To ensure adequate sample recovery and representativity a Centaurus geologist or field technician is present during drilling and monitors the sampling process.
	is present during drilling and monitors the sampling process.No relationship between sample recovery and grade has been demonstrated. No bias to material
	size has been demonstrated.
Logging	 Historical outcrop and soil sample points were registered and logged in the Vale geological mapping
- 33 - 3	point database.
	• All drill holes have been logged geologically and geotechnically by Vale or Centaurus geologists.
	• Drill samples are logged for lithology, weathering, structure, mineralisation and alteration among
	other features. Logging is carried out to industry standard and is audited by Centaurus CP.
	 Logging for drilling is qualitative and quantitative in nature.
	All historical and new diamond core has been photographed.
Sub-sampling techniques and	 Diamond Core (HQ/NQ) was cut using a core saw, ¼ core was sampled. Sample length along core
sample preparation	varies between 0.3 to 4.0m, with an average of 1.48m; sampling was done according to lithological
	contacts and generally by 1m intervals within the alteration zones and 2m intervals along the waste rock.
	 There is no non-core sample within the historical drill database.
	 QAQC: Standards (multiple standards are used on a rotating basis) are inserted every 20 samples.
	Blanks have been inserted every 20 samples. Field duplicates are completed every 30 samples.
	Additionally, there are laboratory standards and duplicates that have been inserted.
	• Centaurus has adopted the same sampling QAQC procedures which are in line with industry
	standards and Centaurus's current operating procedures.



Criteria	Commentary
Quality of assay data and laboratory tests	 Sample sizes are appropriate for the nature of the mineralisation. All historical geological samples were received and prepared by SGS Geosol or ALS Laboratories as 0.5-5.0kg samples. They were dried at 105°C until the sample was completely dry (6-12hrs), crushed to 90% passing 4mm and reduced to 400g. The samples were pulverised to 95% passing 150µm and split further to 50g aliquots for chemical analysis. New samples are being sent to ALS Laboratories. The samples are dried, crushed and pulverised to 85% passing 75µm and split further to 250g aliquots for chemical analysis. During the preparation process grain size control was completed by the laboratories (1 per 20 samples). Metallurgical samples are crushed to 3.35mm and homogenised. Samples are then split to 1kg sub-samples. Sub-samples are ground to specific sizes fractions (53-106µm) for flotation testwork. Chemical analysis for drill core and soil samples was completed by multi element using Inductively Coupled Plasma ICPAES (multi-acid digestion); ore grade analysis was completed with Atomic Absorption (multi-acid digestion); sulphur analysis was completed with Leco, and Au and PGEs completed via Fire Assay. New samples are being analysed for 48 elements by multi element using ME-MS61 (multi-acid digestion); sulphur analysis was completed with ICP-AES (multi-acid
Location of data points	 on Excel Spreadsheet, validated and then sent to independent database administrator (MRG) for storage (DataShed). No adjustments have been made to the assay data.
Location of data points	 All historical collars were picked up using DGPS or Total Station units. Centaurus has checked multiple collars in the field and has confirmed their location. All field sample and mapping points were collected using a Garmin handheld GPS. An aerial survey was completed by Esteio Topografia and has produced a detailed surface DTM at (1:1000 scale). The survey grid system used is SAD-69 22S. This is in line with Brazilian Mines Department requirements. New drill holes are sighted with handheld GPS and after completion picked-up by an independent survey consultant periodically. Downhole survey for all the historical drill holes and up to the recent hole JAG-DD-19-012 used Maxibor equipment. All new drill holes are being downhole surveyed using Reflex digital down-hole tool, with readings every metre.
Data spacing and distribution	 Soil samples were collected on 40m spacing on section with distance between sections of 200m and 400m depending on location. Sample spacing was deemed appropriate for geochemical studies. The historical drilling is all diamond drilling. Drill sections are spaced 100m apart and generally there is 50 to 100m spacing between drill holes on sections. Centaurus is generally closing the drill spacing to 50m x 50m. No sample compositing was applied to the drilling Metallurgical samples to date have been taken from Jaguar South and Onça Preta.
Orientation of data in relation to geological structure	 Historical drilling was oriented at 55°-60° to either 180° or 360°. This orientation is generally perpendicular to the main geological sequence along which broad scale mineralisation exists. Mineralisation is sub-vertical; the majority of the drilling is at low angle (55-60°) in order to achieve intersections at the most optimal angle.



Criteria	Commentary
Sample security	 All historical and current samples are placed in pre-numbered plastic sample bags and then a sample ticket was placed within the bag as a check. Bags are sealed and then transported by courier to the ALS laboratories in Vespasiano, MG. All remnant Vale diamond core has now been relocated to the Company's own core storage facility in Tucumã, PA.
Audits or reviews	• The Company is not aware of any audit or review that has been conducted on the project to date.

SECTION 2 - REPORTING OF EXPLORATION RESULTS

(Criteria listed in the preceding Section also apply to this section).

Criteria	Commentary
Mineral tenement and land tenure status	 The Jaguar project includes one exploration licence (856392/1996) for a total of circa 30km². A Mining Lease Application has been lodged that allows for ongoing exploration and project development ahead of project implementation. The tenement is part of a Sale & Purchase Agreement (SPA) with Vale SA. Two deferred consideration payments totalling US\$6.75M (US\$1.75 million on commencement of BFS or 3 years and US\$5 million on commencement of commercial production) and a production royalty of 0.75% are to follow. Centaurus has taken on the original obligation of Vale to BNDES for 1.8% Net Operating Revenue royalty. Mining projects in Brazil are subject to a CFEM royalty, a government royalty of 2% on base metal revenue. Landowner royalty is 50% of the CFEM royalty. The project is covered by a mix of cleared farm land and natural vegetation. The project is not located within any environmental protection zones and exploration and mining is permitted with appropriate environmental licences.
Exploration done by other	Historically the Jaguar Project was explored for nickel sulphides by Vale from 2005 to 2010.
parties Geology	 Jaguar Nickel Sulphide is a hydrothermal nickel sulphide deposit located near Tucumã in the Carajás Mineral Province of Brazil. Jaguar is located at the intersection of the WSW-trending Canaã Fault and the ENE-trending McCandless Fault, immediately south of the NeoArchean Puma Layered Mafic-Ultramafic Complex. Iron rich fluids were drawn up the mylonite zone causing alteration of the host felsic volcanic and granite units and generating hydrothermal mineral assemblage. Late stage brittle-ductile conditions triggered renewed hydrothermal fluid ingress and resulted in local formation of high-grade nickel sulphide zones within the mylonite and as tabular bodies within the granite.
Drill hole Information	 Refer to Figures 1 to 5 and Figures 7 & 8 Refer to previous ASX Announcements for significant intersections previously intersected in Centaurus drilling. Refer to ASX Announcement 6 August 2019 for all significant intersections from historical drilling.
Data aggregation methods Relationship between mineralisation widths and	 Continuous sample intervals are calculated via weighted average using a 0.3 % Ni cut-off grade with 3m minimum intercept width. There are no metal equivalents reported. Mineralisation is sub-vertical; the majority of the drilling is at low angle (55-60°) in order to achieve intersections at the most optimal angle.
intercept lengths	• The results in ASX Announcement 6 August 2019 reflect individual down hole sample intervals and no mineralised widths were assumed or stated.
Diagrams	Refer to Figures 1 to 8.
Balanced reporting Other substantive exploration data	 All exploration results received by the Company to date are included in this or previous releases to the ASX. The Company has received geophysical data from Vale that is being processed by an independent consultant Southern Geoscience. Refer to ASX Announcements for geophysical information.
Further work	 Electro-magnetic (EM) geophysical surveys (DHEM and FLEM) are ongoing. In-fill and extensional drilling within the known deposits to test the continuity of high-grade zones is ongoing. Resource samples are being sent in batches of 150-300 samples and will be reported once the batches are completed.



SECTION 3 - ESTIMATION AND REPORTING OF MINERAL RESOURCES

(Criteria listed in Section 1, and where relevant in Section 2, also apply to this Section.)

Criteria	Commentary
Database integrity	 The drilling database was originally held by Vale and received from them as csv exports. The drilling data have been imported into a relational SQL server database using Datashed[™] (Industry standard drill hole database management software) by Mitchell River Group. All of the available drilling data has been imported into 3D mining and modelling software packages (Surpac[™] and Leapfrog[™]), which allow visual interrogation of the data integrity and continuity All of the resource interpretations have been carried out using these software packages. During the interpretation process it is possible to highlight drilling data that does not conform to the geological interpretation for further validation. Data validation checks were completed on import to the SQL database. Data validation has been carried out by visually checking the positions and orientations of dril holes.
Site visits	 The Competent Person responsible for Sampling Techniques and Data and Exploration Results, M Roger Fitzhardinge, has visited the site multiple times and overseen exploration activity and assumes responsibility for the sampling and data management procedures. No visits to the Jaguar site have been undertaken by the Competent Person responsible for the Mineral Resource Estimate (MRE), Mr Lauritz Barnes, due to travel restrictions (COVID-19).
Geological interpretation	 Sufficient drilling has been conducted to reasonably interpret the geology and the mineralisation The mineralisation is traceable between multiple drill holes and drill sections. Interpretation of the deposit was based on the current understanding of the deposit geology Centaurus field geologist supplied an interpretation that was validated and revised by the independent resource geologist. Drill hole data, including assays, geological logging, structural logging, lithochemistry, core photos and geophysics have been used to guide the geological interpretation. Extrapolation of mineralisation beyond the deepest drilling has been assumed up to a maximum o 100m where the mineralisation is open. Alternative interpretations could materially impact on the Mineral Resource estimate on a local but not global basis. No alternative interpretations were adopted at this stage of the project. Geological logging in conjunction with assays has been used to interpret the mineralisation. The interpretation honoured modelled fault planes and interpretation of the main geologica structures. Mineralization at Jaguar occurs as veins and breccia bodies set in extensively altered and sheared host rocks. Continuity of the alteration and sulphide mineralisation zones is good, continuity o local zones of semi-massive to massive sulphide is not always apparent. Mineralization at the Onça Preta and Onça Rosa deposits predominantly forms tabular semi continuous to continuous bodies both along strike and down dip. Post-mineralisation faulting may offset mineralisation at a smaller scale than that which can be reliably modelled using the current drill hole data.
Dimensions	 Jaguar South (primary mineralisation) has a strike length of 600m by up to 20m wide by 300m deep trending ESE-WNW. Jaguar Central (primary mineralisation) has a strike length of 400m by up to 30m wide by 300m deep trending ESE-WNW. Jaguar North (primary mineralisation) has a strike length of 400m by up to 25m wide by 200m deep trending SE-NW Jaguar Central North (primary mineralisation) has a strike length of 200m by up to 20m wide by 200m deep trending E-W Jaguar Northeast (primary mineralisation) has a strike length of 800m by up to 10m wide by 200m deep trending ESE-WNW Jaguar Central North (primary mineralisation) has a strike length of 800m by up to 20m wide by 200m deep trending E-W Jaguar Central North (primary mineralisation) has a strike length of 200m by up to 20m wide by 200m deep trending ESE-WNW Jaguar Central North (primary mineralisation) has a strike length of 200m by up to 20m wide by 200m deep trending ESE-WNW Jaguar Central North (primary mineralisation) has a strike length of 200m by up to 20m wide by 200m deep trending ESE-WNW Jaguar Central North (primary mineralisation) has a strike length of 500m by up to 20m wide by 200m deep trending E-W Jaguar West (primary mineralisation) has a strike length of 500m by up to 10m wide by 200m deep trending E-W Onça Preta (primary mineralisation) has a strike length of 250m by up to 15m wide by 300m deep trending E-W Onça Rosa (primary mineralisation) has a strike length of 500m by up to 10m wide by 300m deep trending E-W
Estimation and modelling	trending ESE-WNW • Grade estimation using Ordinary Kriging (OK) was completed using Geovia Surpac [™] software for
techniques	Ni, Cu, Co, Fe, Mg, Zn and As.



Criteria	Commentary
	 Drill hole samples were flagged with wire framed domain codes. Sample data were composited to 1m using a using fixed length option and a low percentage inclusion threshold to include all samples. Most samples (80%) are around 1m intervals in the raw assay data. Top-cuts were decided by completing an outlier analysis using a combination of methods including grade histograms, log probability plots and other statistical tools. Based on this statistical analysis of the data population, no top-cuts were applied. Directional variograms were modelled by domain using traditional variograms. Nugget values are low to moderate (around 15-25%) and structure ranges up to 200 in the primary zones. Variograms for domains with lesser numbers of samples were poorly formed and hence variography was applied from the higher sampled domains. Block model was constructed with parent blocks for 10m (E) by 2m (N) by 10m (RL). All estimation was completed to the parent cell size. Three estimation passes were used. The first pass had a limit of 75m, the second pass 150m and the third pass searching a large distance to fill the blocks within the wire framed zones. Each pass used a maximum of 12 samples, a minimum of 6 samples and maximum per hole of 4 samples. Search ellipse sizes were based primarily on a combination of the variography and the trends of the wire framed mineralized zones. Hard boundaries were applied between all estimation domains. Validation of the block model included a volumetric comparison of the resource wireframes to the block model volumes. Validation of the grade estimate included comparison by easting and elevation. Visual comparisons of input composite grades vs. block model grades were also completed.
Moisture	 The tonnages were estimated on an in-situ dry bulk density basis which includes natural moisture. Moisture content was not estimated but is assumed to be low as the core is not visibly porous.
Cut-off parameters	• Potential mining methods include a combination of open pit and underground. As such a 0.5% Ni cut-off grade has been applied to material less than 200m vertical depth from surface to reflect potential open cut mining opportunities. A Ni cut-off grade of 1.0% Ni was applied below 200m from surface to reflect higher cut-offs expected with potential underground mining.
Mining factors or assumptions	 It is assumed that the Jaguar deposits will be mined by a combination of open pit and underground mining methods. Conceptual pit optimisation studies have been completed by Entech to ensure that there are reasonable prospects for the eventual economic extraction of the mineralisation by these methods. Input parameters were benchmarked from similar base-metal operations in Brazil and Australia.
Metallurgical factors or assumptions	 Metallurgical test work has been undertaken on multiple composite samples sourced from the Jaguar South and Onça Preta deposits. Material selection for test work was focused on providing a good spatial representation of mineralisation for the deposits. Bench scale test work to date has demonstrated that a conventional crushing, grinding and flotation circuit will produce good concentrate grades and metal recoveries, see ASX Announcements of 18 February 2020 and 31 March 2020 for more detail.
Environmental factors or assumptions	 Tailings analysis and acid drainages tests have been completed which underpin the preliminary tailing storage facility design (TSF), which is in progress. Waste rock will be stockpiled into waste dumps adjacent to the mining operation. The TSF and waste dumps will include containment requirements for the management of contaminated waters and sediment generation in line with Brazilian environmental regulations.
Bulk density	 On the new drilling, bulk densities were determined on 15 to 30 cm drill core pieces every 1m in ore and every 10m in waste. On the historical drilling the bulk densities were determined on drill core at each sample submitted for chemical analysis. Bulk density determinations adopted the weight in air /weight in water method using a suspended or hanging scale. The mineralized material is not significantly porous, nor is the waste rock. A total of 34,411 bulk density measurements have been completed. Of these, 4,040 are within the defined mineralised domains – and 4,031 are from fresh or transitional material leaving only 9 measurements from saprolite or oxide material. More measurements are required from saprolite and oxide material, and assumed values were assigned to this material in the model. Oxide and saprolite material are excluded from the reported resource. Fresh and transitional measurements from within the mineralised domains we analysed statistically by domain and depth from surface and compared to Ni, Fe and S. A reasonable correlation was defined against Fe due to the magnetite in the system.



Criteria	Commentary
	 The bulk density values assigned the mineralised domains by oxidation were as follows: Oxide: 2.0 Saprolite: 2.3 Transition: 2.6 Fresh: by regression against estimated Fe using: BD = (fe_ok*(0.0323)) + 2.6276
Classification	 The Mineral Resource has been classified on the basis of confidence in the geological model, continuity of mineralised zones, drilling density, confidence in the underlying database, a combination of search volume and number of data used for the estimation plus availability of bulk density information. Indicated Mineral Resources are defined nominally on 50mE x 40mN spaced drilling and Inferred Mineral Resources nominally 100mE x 100mN with consideration given for the confidence of the continuity of geology and mineralisation. Oxide and saprolite material are excluded from the Mineral Resource. The Jaguar Mineral Resource in part has been classified as Indicated with the remainder as Inferred according to JORC 2012.
Audits or reviews	This is the maiden Jaguar Mineral Resource estimate. The current model has not been audited by an independent third party but has been subject to Trepanier and Centaurus's internal peer review processes.
Discussion of relative accuracy/ confidence	 The relative accuracy of the Mineral Resource estimate is reflected in the reporting of the Mineral Resource as per the guidelines of the 2012 JORC Code. The statement relates to global estimates of tonnes and grade.