

HIGH GRADE COPPER-GOLD MINERALISATION INTERSECTED AT HASTIES

UP TO 2.90% Cu and 17.40 g/t Au

HIGHLIGHTS

- Assay Results received for <u>first five</u> (5) holes at Hasties Prospect, as part of the 27-hole (4,944m) maiden Reverse Circulation (RC) drill program completed in August.
- Drilling intersected shallow high-grade copper-gold mineralisation in multiple breccia zones. Significant intersections include:
 - 25m @ 0.93% Cu from 59m (incl. 4m @ 2.49% & 2m @ 2.75% Cu)
 - 45m @ 0.29% Cu from 31m (incl. 6m @ 0.79% Cu)
 - 9m @ 1.03% Cu from 45m (incl. 2m @ 2.9% Cu)
 - 5m @ 0.96% Cu from 44m (incl. 2m @ 1.53% Cu)
 - 3m @ 7.18g/t Au from 31m (incl. 1m @ 17.4g/t Au)
 - 8m @ 1.03g/t Au from 47m
 - 11m @ 0.71g/t Au from 71m (incl. 2m @ 1.21g/t Au)
 - 4m @ 1.14g/t Au from 85m
- Results for remaining 22 holes expected over coming weeks.
- Phase 2 diamond and RC drilling program logistics progressing with Heritage Survey scheduled for mid-October and drilling contractor secured.

Rincon CEO, Gary Harvey commented:

"These are exceptional results from the first 5 holes drilled at the Hasties South-East zone at the Hasties Prospect, just 12km south of the World-Class Telfer Gold Mine. These initial results are approximately 1km south-east of the main Hasties mineralised zone and demonstrate the potential of the South Telfer Project to host shallow high-grade copper and gold mineralisation. Results from the remaining holes are expected within three to four weeks where several zones of strong copper sulphide mineralisation have been logged."

Rincon Resources Limited (Rincon or **the Company)** is pleased to announce assay results from the first five holes from its maiden drilling program at the 100% owned South Telfer Gold-Copper Project, located in the Paterson Province, Western Australia, 12km south of the World-Class 32Moz Telfer Gold Mine.

The reported results are from the first 5 holes from the Company's maiden 27 hole, 4,944m RC drilling program completed at the Hasties Prospect in August this year (Figure 1).

The Company is highly encouraged by these initial drill results, which has confirmed the presence of shallow, high-grade, copper-gold mineralisation in multiple breccia zones.

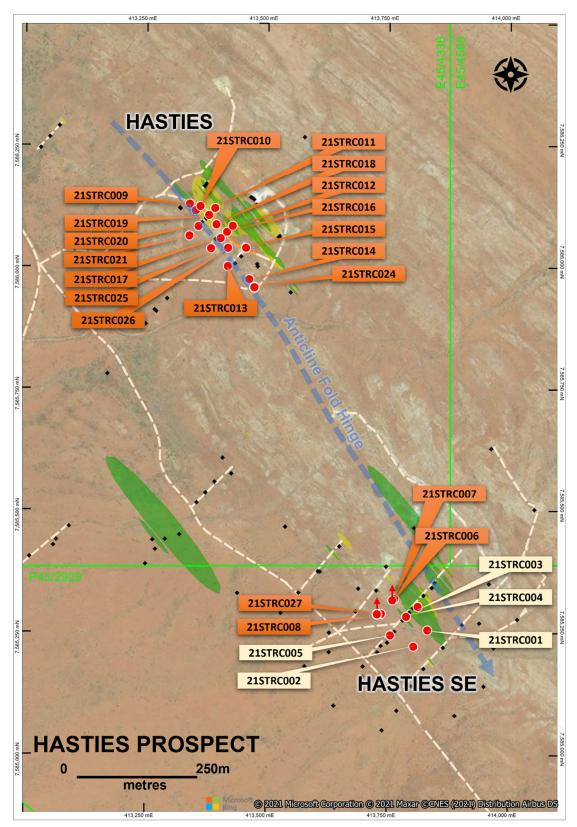


Figure 1- Hasties Prospect drillhole plan showing Hastie and Hasties SE zones and location of first five holes (21STRC001-005); Black dots represent historic drillholes.

The Hasties Prospect maiden drilling program aimed to confirm historical drilling results completed over 20 years ago by Newcrest Mining (ASX: NCM), as well as testing for extensions to the known shallow copper-gold mineralisation at both Hasties Main and Hastie South-East (SE) zones at the Hasties Prospect.

At Hastie SE, drilling has intersected shallow high-grade copper-gold mineralisation, which remains open at depth and along strike. Mineralisation was intersected in the weathered zone as highly ferruginous to gossanous, moderately to steeply dipping silicified breccia zones interpreted to plunge to the south-east, within the tightly folded Isdell Formation carbonates, siltstones and shales, the target formation for copper and gold mineralisation at South Telfer. Initial interpretation suggests that these zones are associated with folding closures within a regional anticlinal, analogous to the Telfer Dome.

Significant results for holes 21STRC001-005 are presented in Table 1 below. Results for holes 21STRC006-027 remain pending and are expected within 3 to 4 weeks.

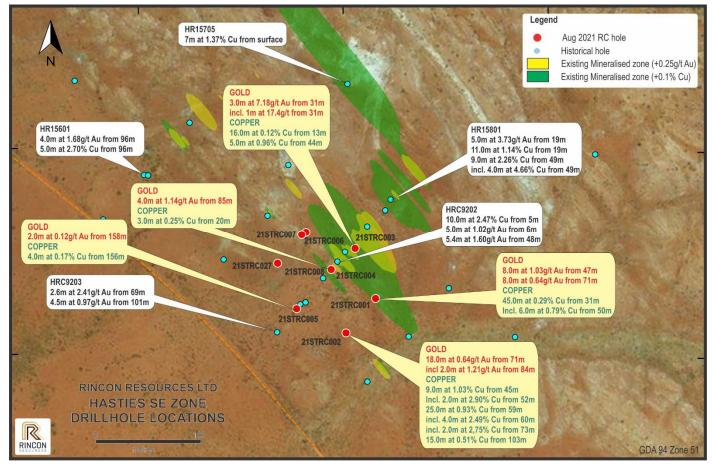


Figure 2: Hasties SE zone showing location of recent drillholes relative to historic drillholes.

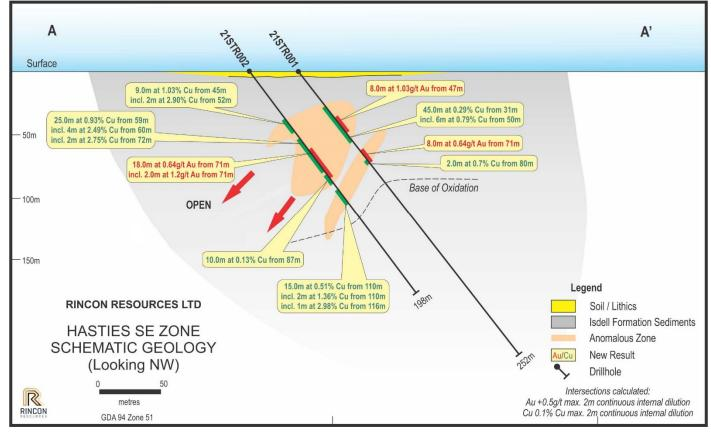


Figure 3: Schematic section A-A' through Hasties SE.

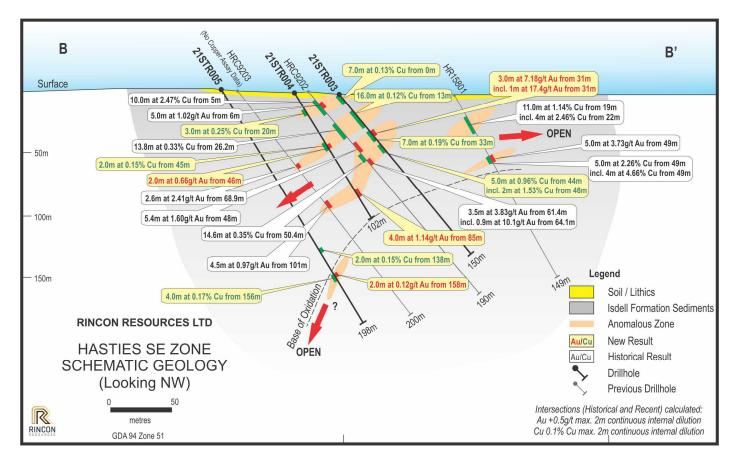


Figure 4: Schematic section B-B' through Hasties SE.

Hole ID	Note	From	То	Width (m)	Au (g/t)	Cu (%)
		47	55	8	1.03	
		71	79	8	0.64	
21STRC001		31	76	45		0.29
2101110001	Inc	50	56	6		0.79
		80	82	2		0.7
		71	89	18	0.64	
	Incl.	71	73	2	1.21	
		34	36	2		0.12
		45	54	9		1.03
	Incl.	52	54	2		2.9
21STRC002		59	84	25		0.93
ZISIKCOUZ	Incl.	60	64	4		2.49
	Incl.	72	74	2		2.75
		87	97	10		0.13
		103	118	15		0.51
	Incl.	110	112	2		1.36
	Incl.	116	117	1		2.98
		12	13	1	0.8	
		31	34	3	7.18	
	Incl.	31	32	1	17.4	
21STRC003		0	7	7		0.13
ZISIKCOUS		13	29	16		0.12
		33	40	7		0.19
		44	49	5		0.96
	Incl.	46	48	2		1.53
21STRC004		46	48	2	0.66	
		85	89	4	1.14	
		20	23	3		0.25
		46	48	2		0.15
		138	140	2		0.15
21STRC005		156	160	4		0.17

Table 1- Significant copper and gold results to-date*.

* Gold calculated at \geq 0.5 g/t Au with maximum 2m internal dilution. Copper calculated at \geq 0.1% Cu with maximum 2m internal dilution. From, To and Width measured in metres (m). For all drill collar data, refer to Table 2.

Next Steps

Follow up drilling, including diamond drilling is planned as part of the Phase 2, 5,000m RC and diamond drilling program scheduled to commence late October 2021.

Logistical planning is well underway with statutory approvals received and Heritage surveys scheduled for mid-October.

The Phase 2 program will also test new target areas including those identified from the GAIP geophysical survey over the greater Hasties Prospect area completed earlier in the year (refer ASX: RCR Release dated 5/07/2021).

Authorised by the Board of Directors of Rincon Resources Limited

For more information visit <u>www.rinconresources.com.au</u> or contact:

Company: Gary Harvey Chief Executive Officer Rincon Resources Limited +61 414 300 684 Investors: Amalie Schreurs White Noise Communications contact@whitenoisecomms.com

ABOUT SOUTH TELFER GOLD-COPPER PROJECT

The South Telfer Gold-Copper Project covers over 500km² and over 40km strike, of prospective geology in the Paterson Province in Western Australia. The project area has been previously explored by Newcrest Mining which identified outcropping gold and copper mineralisation at the Hasties Prospect (Hasties) and bedrock gold anomalies at the Westin Prospect (Westin). Multiple targets have been identified in the project area with the most advanced being Hasties.

Hasties is only 12km south of Newcrest's 32Moz Telfer Gold Mine with gold and copper mineralisation previously identified within the same sedimentary sequences known to host gold mineralisation at Telfer. Mineralisation at Hasties outcrops at surface and has been traced over 1km in strike length and is associated with brecciated sedimentary rocks. Historical drilling returned multiple wide intersections of gold and copper over a large area with mineralisation remaining open in all directions and only a small portion of the prospective strike length drill tested. Historically significant drill intercepts include*:

Hasties Gold Intercepts

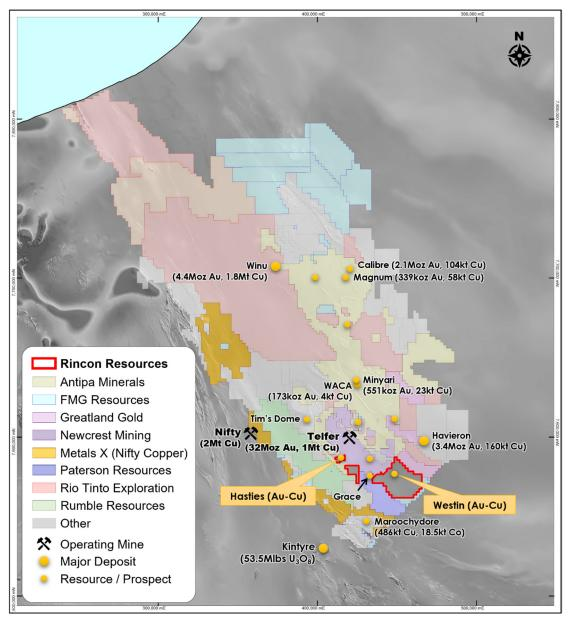
- 57.80m @ 2.05g/t Au from 17.40m incl; 16.10m @ 4.75g/t Au from 42.70m;
- 68.00m @ 1.33g/t Au from 1.00m;
- 36.00m @ 1.66g/t Au from 2.00m;
- 33.20m @ 1.46g/t Au from 25.00m;
- 23.00m @ 2.06g/t Au from 23.00m; and
- 5.00m @ 3.73g/t Au from 50.00m.

Hasties Copper Intercepts

- 20.60m @ 1.23% Cu from 87.60m;
- 10.90m @ 3.39% Cu from 91.80m; and
- 4.00m @ 4.84% Cu from 49.00m.

* Refer to prospectus dated 18/12/2020 for full historical drill results.

Historical regional exploration work was also completed at Westin, approximately 34km south-east of the Telfer Gold Mine. Previous work consisted of soil sampling and wide spaced air-core drilling. At Westin, underlying thin sand cover and sand dunes, sedimentary sequences which host gold mineralisation at Telfer have been identified, as well as a large, open, 5km long gold-in-bedrock anomaly. Best results from Westin include 8.00m @ 3.85g/t Au from 84.0m. Rincon's tenements cover over 25km strike of prospective Telfer geology at Westin which has never been explored.



South Telfer Gold-Copper Project tenement location plan, Paterson Province WA.

About Rincon

Rincon Resources Limited has a 100% interest in three highly prospective copper and gold projects in Western Australia: South Telfer, Laverton and Kiwirrkurra. Each project has been subject to historical exploration which has identified major mineralised systems which Rincon intends on exploring in order to delineate copper and gold resources.



Competent Persons Statement

The information in this report that relates to Exploration Results is based on information compiled by Mr Gary Harvey who is a Member of The Australian Institute Geoscientists and is an employee of the Company. Mr Harvey has sufficient experience that is relevant to the style of mineralisation and type of deposit under consideration and to the activity which he is undertaking to qualify as a Competent Person as defined in the 2012 Edition of the Australasian Code for Reporting of Exploration Results, Mineral Resources and Ore Reserves. Mr Harvey consents to the inclusion in this report of the matters based on this information in the form and context in which it appears.

Future Performance

This announcement may contain certain forward-looking statements and opinion. Forward-looking statements, including projections, forecasts and estimates, are provided as a general guide only and should not be relied on as an indication or guarantee of future performance and involve known and unknown risks, uncertainties, assumptions, contingencies and other important factors, many of which are outside the control of the Company and which are subject to change without notice and could cause the actual results, performance or achievements of the Company to be materially different from the future results, performance or achievements expressed or implied by such statements. Past performance is not necessarily a guide to future performance and no representation or warranty is made as to the likelihood of achievement or reasonableness of any forward-looking statements or other forecast. Nothing contained in this announcement, nor any information made available to you is, or and shall be relied upon as, a promise, representation, warranty or guarantee as to the past, present or the future performance of Rincon.

Hole ID	Zone	Easting	Northing	RL	Azimuth	Dip	Depth
21STRC001	Hasties SE	413833	7585256	351	40	50	252
21STRC002	Hasties SE	413804	7585223	350	40	50	198
21STRC003	Hasties SE	413813	7585305	352	40	50	150
21STRC004	Hasties SE	413789	7585284	352	40	60	102
21STRC005	Hasties SE	413756	7585246	35	40	60	198
21STRC006	Hasties SE	413765	7585320	354	40	50	240
21STRC007	Hasties SE	413765	7585320	353	360	50	246
21STRC008	Hasties SE	413737	7585290	353	40	50	252
21STRC009	Hasties Main	413338	7586130	354	43	50	162
21STRC010	Hasties Main	413360	7586125	354	43	50	150
21STRC011	Hasties Main	413397	7586120	358	43	60	150
21STRC012	Hasties Main	413420	7586083	362	43	50	108
21STRC013	Hasties Main	413417	7586003	35	43	50	174
21STRC014	Hasties Main	413462	7585976	351	42	50	222
21STRC015	Hasties Main	413454	7586046	357	43	55	168
21STRC016	Hasties Main	413415	7586073	360	43	60	156
21STRC017	Hasties Main	413402	7586060	359	43	62	186
21STRC018	Hasties Main	413395	7586091	358	43	51	156
21STRC019	Hasties Main	413378	7586107	355	43	60	30
21STRC020	Hasties Main	413351	7586081	356	43	60	246
21STRC021	Hasties Main	413338	758606	358	43	60	246
21STRC022	Hasties Main	413355	7586120	354	43	60	144
21STRC023	Hasties Main	413338	7586130	354	340	60	264
21STRC024	Hasties Main	413462	7585976	351	90	50	204
21STRC025	Hasties Main	413403	7586061	357	85	50	162
21STRC026	Hasties Main	413412	7586077	362	130	60	138
21STRC027	Hasties SE	413737	7585290	353	360	50	246

Table 2 – Hasties Prospect drill hole summary table.

Note: Northing, Easting, RL and Depth are measured in metres (m). Northing and Easting are GDA94, Zone 51. Azimuth and Dip are measured in degrees. All numbers are rounded to nearest 1 metre or 1 degree.

Appendix 1

JORC Code, 2012 Edition

Table 1 report – South Telfer Project, Hasties Prospect RC Drilling Program

Criteria	JORC Code explanation	Commentary
Sampling techniques	Nature and quality of sampling (e.g. cut channels, random chips, or specific specialised industry standard measurement tools appropriate to the minerals under investigation, such as down hole gamma sondes, or handheld XRF instruments, etc). These examples should not be taken as limiting the broad meaning of	The sampling has been carried out using Reverse Circulation drilling (RC). A total of 27 holes (21STRC01-027) were drilled in the reported program for a total of 4944m with hole depths ranging from of 102 to 246m. Holes were inclined (-50 to -70°). Azimuth was generally 040 degrees but varied from 340° to 090°. (See table in text) A total of 4121 samples (single and 2m composites) were collected. Sample
	sampling.	quality was generally high although some sample loss occurred due to voids in the weathered zone. Overall, dry sample was produced to the depths drilled
	Include reference to measures taken to ensure sample representation and the appropriate calibration of any measurement tools or systems used.	The drill holes were located by handheld GPS. Sampling was carried out under Company protocols and QAQC procedures as per current industry practice. See further details below.
	Aspects of the determination of mineralisation that are Material to the Public Report. In cases where 'industry standard' work has been done this would be relatively simple (e.g. 'reverse circulation drilling was used to obtain 1 m samples from which 3 kg was pulverised to produce a 30 g charge for fire assay'). In other cases more explanation may be required, such as where there is coarse gold that has inherent sampling problems. Unusual commodities or mineralisation types (e.g. submarine nodules) may warrant disclosure of detailed information.	RC holes were drilled with a 5.5-inch face-sampling bit, 1m samples collected through a cyclone and rig mounted splitter into pre-numbered calcio bags placed on the ground as 1m samples, generally in rows of 20. Two-meter samples are collected with a scoop to generate 2m composite sample outside of the interpreted mineralised zones. The 2-3 kg composite samples were dispatched Onsite Laboratories in Bendigo. These samples were sorted and dried by the assay laboratory, pulverised to form a 50gm charge for Fire Assay/AAS to 0.01 ppm levels. A suite of base metals (As, Sb, Cu, Co, Ni, Pb, Zn, S%, Mn) were analysed via ICP to ppm levels.
Drilling techniques	Drill type (e.g. core, reverse circulation, open-hole hammer, rotary air blast, auger, Bangka, sonic, etc) and details (e.g. core diameter, triple or standard tube, depth of diamond tails, face-sampling bit or other type, whether core is oriented and if so, by what method, etc).	Inclined RC drilling was completed by TopDrill Pty Ltd based in Perth.
Drill sample recovery	Method of recording and assessing core and chip sample recoveries and results assessed.	Most samples were dry. Minor ground water was encountered in some holes. Sample recoveries were visually estimated, and any low recoveries recorded in the drill logs. Sample quality was noted on the drill logs.
	Measures taken to maximise sample recovery and ensure representative nature of the samples.	Drill mounted cyclone and splitter were cleaned between rod changes and after each hole to minimize contamination.
	Whether a relationship exists between sample recovery and grade and whether sample bias may have occurred due to preferential loss/gain of fine/coarse material.	There is no observed relationship between recovery and grade in the drilling.
Logging	Whether core and chip samples have been geologically and geotechnically logged to a level of detail to support appropriate Mineral Resource estimation, mining studies and metallurgical studies.	All holes were inspected by Company Geologists, with detailed logging using the Companies logging scheme to follow.
	Whether logging is qualitative or quantitative in nature. Core (or costean, channel, etc) photography.	Logging of AC samples records lithology, mineralogy, mineralisation, weathering, colour, and other features of the samples. All samples are wet- sieved, and samples stored in chip trays. These trays were stored off site for future reference.
	The total length and percentage of the relevant intersections logged.	All holes were inspected by Company Geologists.
Sub-sampling techniques and sample preparation	If core, whether cut or sawn and whether quarter, half or all core taken.	NA
	If non-core, whether riffled, tube sampled, rotary split, etc and whether sampled wet or dry.	Single metre samples were collected from a rig mounted splitter off the cyclone. Samples are recorded as dry, wet, or damp. Results from the composite samples are used to identify if further singe meter samples will be submitted to laboratory. Composite samples are not used in resources calculations.

Criteria	JORC Code explanation	Commentary
	For all sample types, the nature, quality and appropriateness of the sample preparation technique.	Samples were prepared at the Onsite Laboratories in Bendigo. Samples were dried, and the whole sample pulverised to 90% passing 75um, and a reference sub-sample of approximately. 200g retained. A nominal 50 g was used for the analysis (FA/AAS) with a separate split used for base metal analysis. The procedure is industry standard for this type of sample. Sample loss was experienced in some holes at Hasties main due to voids in the oxidized zone, where no sample was recovered. This has been noted in the Company database.
	Quality control procedures adopted for all sub-sampling stages to maximise representation of samples.	Certified Reference Materials (CRM's), duplicates and/or blanks are analysed with each batch of samples. These quality control results are reported along with the sample values in the final report. Selected samples are also re-analysed to confirm anomalous results.
	Measures taken to ensure that the sampling is representative of the in situ material collected, including for instance results for field duplicate/second-half sampling.	Compositing of samples involves collection of a representative scoop from within the single sample meter sample in green plastics bags. Samples weigh 2-3kg prior to pulverisation.
	Whether sample sizes are appropriate to the grain size of the material being sampled.	Sample sizes are considered appropriate to give an indication of mineralisation given the particle sizes and the practical requirement to maintain manageable sample weights.
Quality of assay data and laboratory tests	The nature, quality and appropriateness of the assaying and laboratory procedures used and whether the technique is considered partial or total.	Samples were analysed for gold to ppm levels via 50g fire assay / AAS finish which gives total digestion and is appropriate for high-level samples. Base metals were analysed to ppm levels.
	For geophysical tools, spectrometers, handheld XRF instruments, etc, the parameters used in determining the analysis including instrument make and model, reading times, calibrations factors applied and their derivation, etc.	No geophysical tools were used in this program.
	Nature of quality control procedures adopted (e.g. standards, blanks, duplicates, external laboratory checks) and whether acceptable levels of accuracy (i.e. lack of bias) and precision have been established.	Field Standards (Certified Reference Materials) and Blanks are inserted regularly within the sample sequence. At the Assay Laboratory additional Repeats, Lab Standards, Checks and Blanks are analysed concurrently with the field samples. Results of the field and Lab QAQC samples were checked on assay receipt. All assays met QAQC protocols, showing no levels of contamination or sample bias. Analysis of field duplicate assay data suggests expected levels of sampling precision, with less than 10% pair difference.
Verification of sampling and assaying	The verification of significant intersections by either independent or alternative company personnel.	Significant results were checked by the CEO and Project Geologist.
	The use of twinned holes.	Twin holes were not employed during this part of the program.
	Documentation of primary data, data entry procedures, data verification, data storage (physical and electronic) protocols.	Data is entered electronically on site. Assay files are received electronically from the Laboratory. All data is stored in a Company database system, and maintained by the Database Manager.
	Discuss any adjustment to assay data.	No assay data was adjusted. The lab's primary Au field is the one used for analysis purposes. No averaging is employed.
Location of data points	Accuracy and quality of surveys used to locate drill holes (collar and down-hole surveys), trenches, mine workings and other locations used in Mineral Resource estimation.	Drill collar locations were located by differential GPS. The drill rig mast is set up using a clinometer and rig is orientated using handheld compass.
	Specification of the grid system used.	Grid projection is GDA94, Zone 51.
	Quality and adequacy of topographic control.	Relative Levels are allocated to the drill hole collars using current Digital Terrain Model's for the area. The accuracy of the DTM is estimated to be better than 5m.
Data spacing and distribution	Data spacing for reporting of Exploration Results.	Drilling was designed to intersect mineralisation within the known mineralized structures interpreted within the tenement.
	Whether the data spacing and distribution is sufficient to establish the degree of geological and grade continuity appropriate for the Mineral Resource and Ore Reserve estimation procedure(s) and classifications applied.	The drilling is part of a first pass drilling programme, the first drilling at the Hasties areas in over 20 years. The data spacing in insufficient to be used for resources calculations at present.
	Whether sample compositing has been applied.	No compositing has been employed in the reported results.
Orientation of data in relation to geological structure	Whether the orientation of sampling achieves unbiased sampling of possible structures and the extent to which this is known, considering the deposit type.	The orientation of the drill hole (azimuth) is approximately perpendicular to the strike of the targeted mineralisation when drilled at an azimuth of 040 degrees. Holes drilled at other azimuths will be slightly oblique to the interpreted strike of mineralisation and were designed to test plunge/strike extensions from existing drill pads.
	If the relationship between the drilling orientation and the orientation of key mineralised structures is considered to have introduced a sampling bias, this should be assessed and reported if material.	The 040 degrees drill orientation is estimated to be approximately perpendicular to the main mineralised trend. It is unclear at present whether cross structures or other oblique zones are mineralised, however it is considered unlikely that any sampling bias has been introduced.
Sample security	The measures taken to ensure sample security.	Samples were submitted in pre -numbered plastic bags (five calico bags per single plastic bag), sealed and transported to the Onsite Laboratories in Bendigo, Victoria for assaying.
Audits or reviews	The results of any audits or reviews of sampling techniques and data.	Sampling and assaying techniques are industry-standard. No specific audits or reviews have been undertaken at this stage in the program.

Table 2 - Section 2 Reporting of Exploration Results

(Criteria listed in the preceding section also apply to this section).

Criteria	JORC Code explanation	Commentary	
Mineral tenement and land tenure status	Type, reference name/number, location and ownership including agreements or material issues with third parties such as joint ventures, partnerships, overriding royalties, native title interests, historical sites, wilderness or national park and environmental settings.	The RC drilling occurred within tenements E45/4336 and P45/2929 which is held 100% by South Telfer Mining Pty Ltd, a 100% owned subsidiary of Rincon Resources Ltd. The Project is located 12km south of Telfer in Western Australia	
	The security of the tenure held at the time of reporting along with any known impediments to obtaining a licence to operate in the area.	The tenements subject to this report are in good standing with the Western Australian DMIRS.	
Exploration done by other parties	Acknowledgment and appraisal of exploration by other parties.	The majority of past exploration work within the project area including drilling, surface sampling; geophysical surveys and geological mapping has been largely completed by Newcrest, who explored the region South and SE of Telfer Mine during the 1990-2000's as part of a large regional programme.	
		Where relevant, assay data from this earlier exploration has been incorporated into Company databases.	
Geology	Deposit type, geological setting and style of mineralisation.	The Project occurs within the Proterozoic Paterson Province, and is considered prospective for structurally controlled and replacement style Cu-Au mineralisation in folded sediments of the Isdell Formation.	
Drill hole Information	A summary of all information material to the understanding of the exploration results including a tabulation of the following information for all Material drill holes:	Refer to table in the body of text.	
	 easting and northing of the drill hole collar elevation or RL (Reduced Level – elevation above sea level in metres) of the drill hole collar 		
	 dip and azimuth of the hole down hole length and interception depth 		
	hole length.		
	If the exclusion of this information is justified on the basis that the information is not Material and this exclusion does not detract from the understanding of the report, the Competent Person should clearly explain why this is the case.		
Data aggregation methods	In reporting Exploration Results, weighting averaging techniques, maximum and/or minimum grade truncations (e.g. cutting of high grades) and cut-off grades are usually Material and should be stated.		
	Where aggregate intercepts incorporate short lengths of high grade results and longer lengths of low grade results, the procedure used for such aggregation should be stated and some typical examples of such aggregations should be shown in detail.		
	The assumptions used for any reporting of metal equivalent values should be clearly stated.	No metal equivalent values are used.	
Relationship between mineralisation	These relationships are particularly important in the reporting of Exploration Results.	Historical drilling by previous explorers defined SE striking breccia zones varying in dip, but generally steep to the NE or SW.	
widths and	If the geometry of the mineralisation with respect to the drill hole angle is known, its nature should be reported.	Drilling was aimed to intersect this strike approximately perpendicularl (040 degrees). Due to constraints on access, Holes with varying azimuth' were drilled from the same drill pads to intersect the interprete mineralisation along strike or down plunge. These are noted in the colla table in the amin body of text.	
intercept lengths	If it is not known and only the down hole lengths are reported, there should be a clear statement to this effect (e.g. 'down hole length, true width not known').		
		All assay results are based on down-hole lengths, and true width of mineralisation is not known.	
Diagrams	Appropriate maps and sections (with scales) and tabulations of intercepts should be included for any significant discovery being reported. These should include, but not be limited to a plan view of drill hole collar locations and appropriate sectional views.	Refer to Figure in the body of text.	
Balanced reporting	Where comprehensive reporting of all Exploration Results is not practicable, representative reporting of both low and high grades and/or widths should be practiced to avoid misleading reporting of Exploration Results.	Refer to results reported in body of text and summary statistics for the elements reported.	
Other substantive exploration data	Other exploration data, if meaningful and material, should be reported including (but not limited to): geological observations; geophysical survey results; geochemical survey results; bulk samples – size and method of treatment; metallurgical test results; bulk density, groundwater, geotechnical and rock	Refer to body of text and this appendix.	

Criteria	JORC Code explanation	Commentary
	characteristics; potential deleterious or contaminating substances.	
Further work	The nature and scale of planned further work (e.g. tests for lateral extensions or depth extensions or large-scale step-out drilling).	Further drill testing is planned, as described in this announcement. Location of drilling is still to be determined.
	Diagrams clearly highlighting the areas of possible extensions, including the main geological interpretations and future drilling areas, provided this information is not commercially sensitive.	