

# **Burns Update**

# +200m of Cu-Au from near surface in Western Basalt

- Assay results have been received from four holes from a 9-hole RC drill program totalling 2328m drilled at the Burns Au-Cu prospect in July. Three holes were sited on 160S section (southernmost section) to evaluate the Au-Cu mineralisation first recognised in the western basalt in hole LEFR273 in March 2021.
- Significant new results, both starting at shallow depth, include:
  - LEFR289 244m @ 0.14% Cu & 0.10g/t Au from 20m and 24m @ 0.12% Cu & 0.46g/t Au from 306m to EOH (total 268m of mineralisation)
  - LEFR288 68m @ 0.15% Cu & 0.05g/t Au from 24m and 27m @ 0.16% Cu & 0.18g/t Au from 110m (total 95m of mineralisation)
- Reappraisal of results from earlier RC and diamond holes has now also been done. This shows that a mineralisation envelope, with similar significant Cu-Au intercepts and again starting at shallow depths, exists throughout the western basalt. The mineralisation is currently demonstrated over a 250m strike length that is open. Relevant intercepts include:
  - LEFR273 282m @ 0.12% Cu & 0.43g/t Au from 24m
  - LEFR271 110m @ 0.53% Cu & 0.31g/t Au from 20m
  - LEFR272 69m @ 0.32% Cu & 0.13g/t Au from 20m and 203m @0.19% Cu & 0.23g/t Au from100.2m (total 272m of mineralisation)
  - LEFR270 36m @ 0.53% Cu & 0.49g/t Au from 34m
- The mineralisation is hosted by both oxide and fresh rock. The oxide zone forms a 25-50m thick layer commencing immediately beneath the barren transported shallow cover 22m from surface. Initial investigations suspect the fresh basalt to contain chalcocite with further analysis underway to confirm the mineral assemblage
- The wide basalt hosted Cu-Au mineralisation is additional to the Au-Cu-Ag mineralisation in the Eastern Porphyry, which is approximately 120m east of the western basalt. The multiple mineral styles further support the contention that Burns is part of a much larger Au-Cu-Ag intrusion related mineral system.

Managing Director, Wade Johnson, commented "The large copper intersection in LEFR289 is outstanding by any measure. With oxide mineralising commencing immediately beneath the shallow cover and over at least 250m of strike this provides an easily accessible style of mineralisation for future development options. The new copper and gold mineralisation in the Western Basalt is wide open and when combined with the recent results from the Eastern Porphyry demonstrates the emerging larger scale of this unique mineral system. LEX will commence follow up RC drilling soon to further expand Burns and test the limits of this intrusion related system both on land and out on Lake Randall".

Australian Registered Office Level 2, 11 Ventnor Avenue West Perth, 6005 E: info@lefroyex.com T: +61 8 9321 0984 ARBN: 052 123 930

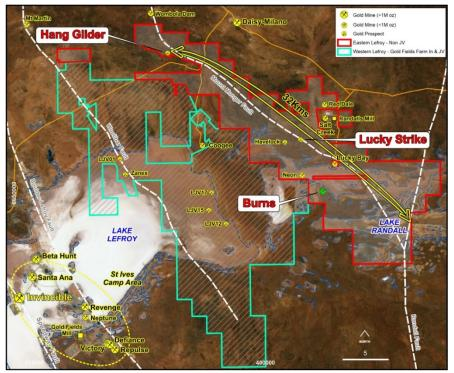
www.lefroyex.com



Lefroy Exploration Limited (ASX: LEX) ("Lefroy" or "the Company") is pleased to report assay results from 4 of the nine-reverse circulation (RC) holes that were completed in July 2021 evaluating the Burns copper (Cu) gold (Au) prospect. Burns is within the Eastern Lefroy tenement package, which is part of the wholly owned greater Lefroy Gold Project (LGP) located 50km southeast of Kalgoorlie (Figure 1).

The Burns copper gold prospect is situated outboard of a large interpreted felsic intrusion, termed the Burns Intrusion. The intrusion does not outcrop but features a distinctive annular aeromagnetic and gravity geophysical signature. The Company has not yet established the association between the larger Burns intrusion and the diorite porphyry intrusions intersected at Burns but consider there is a genetic relationship between them.

Broad high-grade gold mineralisation is hosted within a newly discovered hematite-pyritechalcopyrite-magnetite altered diorite porphyry (refer LEX ASX release 23 February 2021) that intrudes high Mg basalt at Burns. This porphyry, termed the Eastern Porphyry, is open to the north and south. The eastern extent of the Eastern Porphyry is now defined, on multiple drill sections, by foliated basalt (footwall basalt). The copper and gold mineralisation hosted by both the diorite porphyry, basalt and massive magnetite veins is considered by the Company to be a new style of Au-Cu-Ag mineralisation in the area, a land position dominated by Lefroy (Figure 1). The existence of additional mineralisation under Lake Randall is not discounted by the current drilling campaign and additional programs are being planned for CY2021 to expand the system.



**Figure 1** Lefroy Gold Project, highlighting Eastern and Western Lefroy, the location of the Burns prospect and proximity to Lucky Strike. Refer to Figure 2 for Burns drill hole plan.



#### Nine Hole RC program-background

A nine-hole RC drill program (Table 1) was commenced and completed in July 2021 (refer LEX ASX release 20 July 2021) to evaluate both strike extensions to the Eastern Porphyry but also strike and down dip extensions to the Cu-Au mineralisation in the western basalt. A total of 2328m of drilling was completed testing 4 targets, including a single hole testing the Smithers aeromagnetic anomaly. The Burns system is characterised by copper gold mineralisation hosted by both diorite porphyry and high Mg basalt over a 320m strike length and approximately 250m wide with its limits yet to be determined.

The drilling targeted both strike extensions to the Eastern Porphyry (Figure 2) but also strike and down dip extensions to the Cu-Au mineralisation in the western basalt. The key areas of focus were as follows:

- Testing the northern strike extensions of the Eastern Porphyry,
- Evaluating the northern strike extent and down dip continuity of shallow oxide mineralisation in LEFR270 that intersected 22m @ 0.77g/t Au & 0.71% Cu from 34m (refer LEX ASX release 27 April 2021)
- Extending the multiple broad Cu Au intersections hosted in the western basalt down dip from holes such as OBUDD001 and LEFR272
- The southern strike extension of the mineralisation in LEFR273 that intersected 29.1m @ 2.64g/t Au & 0.18% Cu from 277.4m (refer LEX ASX release 29 April 2021)

Four holes (LEFR290, 291, 292, 293) evaluated the northern extension of the Burns system (Figure 2). Hole LEFR290, a 40m step out to the north intersected a 101m downhole interval of altered porphyry including a 10m interval containing intense magnetite-pyrite alteration. The porphyry is open to the north. Results are pending.

Hole LEFR 292, an 80m step out from LEFR285 intersected a thick 30m down hole interval of massive magnetite containing up to 20% pyrite alteration in basalt in hole LEFR292. This is one of the largest intersections of magnetite containing coarse pyrite (refer Figure 10 LEX ASX release 2 August 2021) at Burns and is open to the north. This also continues to demonstrate that the basalt can also be a host to the magnetite sulphide (pyrite, chalcopyrite) mineralisation at Burns and outlined as magnetic anomalies for drill testing.

A fence of three 80m spaced holes (LEFR287, 288, 289) were drilled on the 160S section line to evaluate the southern strike extension of the Au-Cu mineralisation in the LEFR273 (Figure 2) and the broad downhole intervals of dominantly copper mineralisation in the western basalt intersected in holes LEFR271, and LEFR272 located 80m to the north.

Extensive copper mineralisation in the western basalt was first reported by the Company in early 2021. On 2 February 2021 the Company announced the intersection of native copper in fresh basalt in diamond core and on 9 March 2021 announced broad downhole intersections of Cu-



Au from multiple RC holes drilled as precollars for later diamond tails. Hole LEFR271 was reported (LEX ASX 9 March 2021) intersecting an impressive broad gold (Au), copper (Cu) and silver (Ag) intersection of

# • 62m at 0.47g/t Au and 0.45% Cu from 68m down-hole to end of hole, including:30m at 0.57g/t Au, 0.63% Cu and 3.9g/t Ag from 100m

The mineralisation is hosted within an epidote-magnetite-pyrite altered High Mg Basalt. The basalt is a separate host but considered by the Company to be component of the gold-coppersilver mineralisation at Burns and is approximately 120m to the west of the high-grade gold copper mineralisation intersected in the eastern porphyry in LEFR260. Both host rocks where mineralised are magnetite altered.

A single RC hole was also drilled at Smithers as another attempt to evaluate this aeromagnetic anomaly approximately 250m to the north of Burns. The hole (LEFR294) was successful in penetrating the 70m downhole interval of palaeochannel cover to intersect diorite porphyry, similar to that at Burns and containing two narrow (3-5m) intervals of pyritic magnetite veining. This hole demonstrates the scale of the Burns system extends to Smithers, a distance of at least 500m, and will be a high priority target for the next phase of RC drilling.

#### Drill Results

Results for four of the 9 RC holes have been received (Table 2) with the final 5 holes expected by the end of September.

The westernmost hole (LEFR289) on the 160S drill section intersected an impressive 244m downhole interval of copper mineralisation from 20m, hosted by high Mg basalt (Table 2). This was followed by a further 24m interval of copper mineralised basalt to the end of hole (EOH) at 330m, a combined downhole total of 268m of mineralisation. The mineralisation is open along strike to the south and at depth.

Significant results from the 4 RC holes include: -

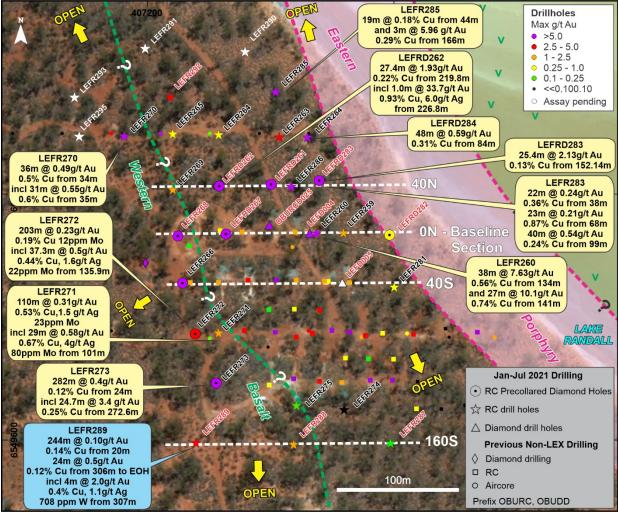
- 244m @ 0.14% Cu & 0.10g/t Au from 20m in LEFR289
   Incl. 7m @ 0.57% Cu & 0.03g/t Au from 24m
   Also incl. 7m @ 0.58% Cu & 0.14g/t Au from 216m
- 24m @ 0.12% Cu & 0.46g/t Au from 306m to EOH in LEFR289 Incl. 4m @ 0.12% Cu & 0.46g/t Au from 307m
- 68m @ 0.15% Cu & 0.05g/t Au from 24m in LEFR288
- 27m @ 0.16% Cu & 0.18g/t Au from 110m in LEFR288

The copper mineralisation in LEFR289 is associated with more extensive and elevated magnetite alteration in the high Mg basalt. The mineralisation is masked by post mineral surficial clays and sands that varies from 20m to 25m in thickness from surface.



The elevated copper values commence in both LEFR288 and LEFR289 immediately beneath the transported cover within the oxidised basalt host rock (refer Table 3). The last 1m interval of hole LEFR289 ended in 0.06% Cu and 0.13g/t Au (Table 3) with lessor grade in the prior intervals suggesting the mineralisation is increasing again at depth. LEFR289 includes a 4m interval from 307m that is strongly elevated (up to 1060ppm) in tungsten (W) with associated gold copper and silver.

A consistent key feature of the Burns system recognised from assay results from these recent and other drill holes at Burns is the Au-Cu-Ag-Mo mineral signature. This is recognised in both the eastern porphyry and the western basalt components of the system. This metal signature and the magnetite association are valuable indicators to guide exploration along the Burns corridor and key ingredients for further discoveries of this style of mineralisation



**Figure 2** Drill hole plan at the Burns prospect highlighting the Jan-Jul 2021 drill program (LEFR259 to LEFR295) relative to LEFR260 and the interpreted extent of the Eastern Porphyry and Western Basalt (refer Figure 3 for the 160S drill section).



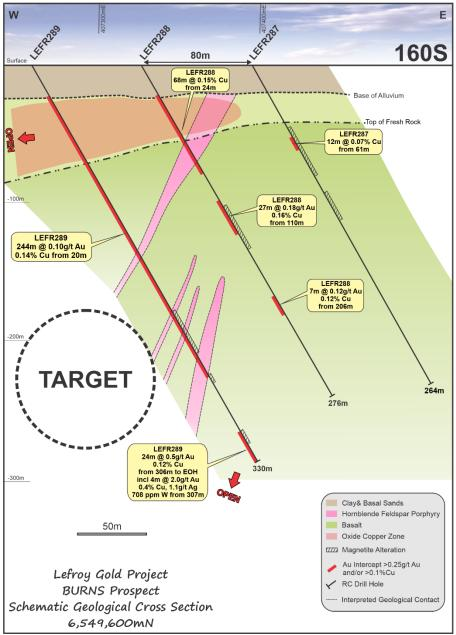


Figure 3 160 south drill section geology and key RC drill intersections.



The copper and gold mineralisation in the western basalt was first recognised and reported by the Company on 2 February 2021 from the maiden 21-hole RC and diamond drill program at Burns. Multiple holes on 40m spaced consecutive drill sections intersected intervals of fresh basalt containing native copper. The copper was present as either fine disseminations or up to 1cm sized pieces usually in fracture or vein fill associated with gypsum and calcite (refer Figure 4 LEX ASX release 2 February 2021).

RC pre-collared diamond hole LEFR273 had two zones of native copper, the deepest being at 190m down hole. The observation of native copper at Burns was not previously noted in the historical RC or diamond drilling and was considered by the Company to be an important development at the time. Holes LEFR 266, 268, 271, 273 and 275 also intersected native copper. Results from this program were reported to the ASX on 9 March 2021. Hole LEFR271 intersected 62m @ 0.47g/t Au & 0.45% Cu from 68m downhole to end of hole hosted within fresh epidote-magnetite-pyrite altered basalt.

There is a general absence of readily identifiable copper sulphide mineral species in the fresh basalt in LEFR289. The Company suspects that chalcocite maybe responsible for the broad copper values and further test work is underway to evaluate this

The recent impressive copper intersection and results from LEFR289 prompted a review and re assessment of RC and diamond drill holes completed by the company along the western basalt zone. These holes also had broad intervals of Cu Au mineralisation re calculated using the same parameters as that used for LEFR287-289. Significant intercepts from this reappraisal (Table 4) include: -

- 282m @ 0.12% Cu & 0.43g/t Au from 24m in LEFR273
- 110m @ 0.53% Cu & 0.31g/t Au from 20m in LEFR271 Incl. 29m @ 0.67% Cu & 0.58g/t Au from 101m
- 69m @ 0.32% Cu & 0.13g/t Au from 20m in LEFR272
- 203m @0.19% Cu & 0.23g/t Au from100.2m in LEFR272
- 36m @ 0.53% Cu & 0.49g/t Au from 34m in LEFR270

The combined drill intercepts demonstrate a zone of Cu Au mineralisation in the western basalt having a strike length of 250m. This zone is open along a strike and at depth. This basalt hosted Cu-Au mineralisation is a component of the Burns mineral system and additional to the thick high-grade gold porphyry hosted intersection previously reported in hole LEFR260 located approximately 120m to the east.

The varying alteration styles in contrasting host rocks, combined with previously reported native copper hosted in fresh basalt, and the broad magnetite alteration system continue to provide support for a large primary intrusion related Au-Cu-Ag system at Burns.



#### Summary and Ongoing Burns Program

The recent assay results, those from the 40N section diamond drill holes and combined with those from the zero north section continue to highlight and support the growing scale and multi-stage style of mineralisation at Burns.

The general association of the Au-Cu-Ag mineralisation with magnetite provides a strong first order exploration focus on magnetic anomalies. Interpretation of the results from the recently completed detailed magnetic survey will provide the backdrop to evaluation of the multiple magnetic anomalies to the north and south of Burns (refer LEX ASX release 18 August 2021).

Assay results for the remaining 5 RC holes are expected by the end of September.

The integration of the geological model with the new processed aeromagnetic data is complete and has provided additional early-stage targets to the north along the developing Burns corridor.

Planning of the next phase of RC drilling to evaluate Burns, Smithers and north of Smithers is in progress. RC drilling is scheduled to commence in late September and planning for drilling of geophysical targets on lake Randall in CY2021 has commenced. These programs aim to build scale to the system and demonstrate the Burns prospect is part of a much larger mineralised intrusive system.

This announcement has been authorised for release by the Board

Wade Johnson.

Wade Johnson Managing Director

END



#### Table 1

#### Burns drill hole collar details July 2021 RC Drill Program

Hole ID	Collar E (MGA)	Collar N (MGA)	Collar RL	Depth (m)	Azimuth	Dip	Target
LEFR287	407396.4	6549599.1	290.1	264	90	-60	Burns
LEFR288	407318.0	6549598.1	289.8	276	90	-60	Burns
LEFR289	407238.7	6549599.5	288.9	330	90	-60	Burns
LEFR290	407278.5	6549916.6	291.2	270	90	-60	Burns
LEFR291	407197.5	6549919.1	290.7	300	90	-60	Burns
LEFR292	407217.8	6549879.5	290.9	258	90	-60	Burns
LEFR293	407140.3	6549879.6	291.0	222	90	-60	Burns
LEFR294	406993.8	6550084.7	290.9	156	90	-60	Smithers
LEFR295	407144.3	6549847.9	290.7	252	90	-60	Burns

#### Table 2

#### Tabulation of RC drill Results (LEFR287,288,289,292)

Hole Id	From (m)	To (m)	Interval (m)*	Cu (%)	Au (g/t)	Ag (g/t)	Mo (ppm)	Geology
LEFR287	61	73	12.00	0.07	0.00	0.00	3.00	Basalt
LEFR288	24	92	68.00	0.15	0.05	0.35	2.00	Basalt & Porphyry
Incl	30	32	2.00	1.09	0.04	2.00	2.50	Basalt
LEFR288	110	137	27.00	0.16	0.18	0.06	3.00	Basalt
Incl	127	128	1.00	1.74	1.87	1.50	8.00	Basalt
LEFR288	206	213	7.00	0.12	0.12	0.43	5.00	Basalt
LEFR289	20	264	244.00	0.14	0.10	0.09	3.00	Basalt & Porphyry
Incl	24	31	7.00	0.57	0.03	0.57	3.00	Oxide - Basalt
Incl	69	74	5.00	0.42	0.13	0.00	3.00	Oxide - Basalt
Incl	216	223	7.00	0.58	0.14	0.00	11.00	Basalt
Incl	253	262	9.00	0.26	0.09	0.80	14.00	Basalt & Porphyry
LEFR289	306	330	24.00	0.12	0.46	0.19	7.00	Basalt
Incl	307	311	4.00	0.41	1.90	1.10	23.00	Basalt
LEFR292	39	48	9.00	0.13	0.02	0.11	1.00	Basalt & Porphyry
LEFR292	123	126	3.00	0.04	0.27	0.00	1.70	Basalt
LEFR292	196	198	2.00	0.27	0.60	0.75	16.00	Basalt
LEFR292	201	207	6.00	0.07	0.92	0.00	13.00	Basalt with magnetite & pyrite
Incl	204	206	2.00	0.08	2.09	0.00	11.00	Basalt with intense magnetite
LEFR292	254	257	3.00	0.00	0.33	0.00	6.00	Porphyry

calculations: LEFR287, 288, 289 used 0.05% Cu, 0.1g/t Au, 15m internal dilution. LEFR292 is part of the Eastern Porphyry zone, and intercept calculation parameters used (0.25g/t Au, 0.1% Cu, 2m internal dilution) being consistent with other holes reported from that zone. Au-Gold, Cu-Copper, Ag-Silver, Mo-Molybdenum

# **ASX Announcement**

24 September 2021



#### Table 3 LEFR289 Drill Results

Hole ID	From (m)	To (m)	Interval (m)*	Cu (%)	Au (g/t)	W (ppm)	Mo (ppm)	Ag (g/t)	Geology
LEFR289	1	4	3	0.00	-0.01	1.50	1.50	-0.5	
LEFR289	4	8	4	0.01	-0.01	1.50	2.00	-0.5	
LEFR289	8	12	4	0.00	-0.01	1.00	2.00	-0.5	Transported cover
LEFR289	12	16	4	0.00	-0.01	1.50	2.50	-0.5	
LEFR289	16	20	4	0.00	-0.01	1.50	4.00	-0.5	
LEFR289	20	24	4	0.08	0.08	1.00	5.50	-0.5	
LEFR289	24	28	4	0.59	0.03	1	4	-0.5	
LEFR289	28	29	1	1.02	0.02	2.5	1.5	2	
LEFR289	29	30	1	0.40	-0.01	1	1	1	
LEFR289	30	31	1	0.27	0.07	1	1.5	1	
LEFR289	31	32	1	0.16	-0.01	1	1	-0.5	
LEFR289	32	33	1	0.14	-0.01	1.5	1	-0.5	
LEFR289	33	34	1	0.16	-0.01	1.5	1	-0.5	
LEFR289	34	35	1	0.15	-0.01	2	1.5	-0.5	
LEFR289	35	36	1	0.17	-0.01	1.5	1.5	-0.5	
LEFR289	36	37	1	0.16	-0.01	2	2	-0.5	
LEFR289	37	38	1	0.20	0.17	2	3	-0.5	
LEFR289	38	39	1	0.17	0.02	2	2	-0.5	
LEFR289	39	40	1	0.37	0.13	1.5	2.5	-0.5	
LEFR289	40	41	1	0.30	0.12	2	3	-0.5	
LEFR289	41	42	1	0.21	0.05	2.5	2	-0.5	
LEFR289	42	43	1	0.17	-0.01	1.5	1	-0.5	
LEFR289	43	44	1	0.29	-0.01	1.5	8	-0.5	
LEFR289	44	45	1	0.25	0.07	1.5	1.5	-0.5	
LEFR289	45	46	1	0.21	0.1	1	1	-0.5	
LEFR289	46	47	1	0.19	0.04	2	1	-0.5	
LEFR289	47	48	1	0.24	0.17	2.5	3	-0.5	
LEFR289	48	49	1	0.14	0.05	1	1	-0.5	Basalt - oxidised
LEFR289	49	50	1	0.14	0.04	2	3	-0.5	
LEFR289	50	51	1	0.16	0.1	1	1	-0.5	
LEFR289	51	52	1	0.08	0.02	1	1	-0.5	
LEFR289	52	53	1	0.07	0.02	1	0.5	-0.5	
LEFR289	53	54	1	0.12	0.18	1	2	-0.5	
LEFR289	54	55	1	0.21	0.18	1.5	1.5	-0.5	
LEFR289	55	56	1	0.24	0.25	3.5	2.5	-0.5	
LEFR289	56	57	1	0.32	0.31	4.5	7	0.5	
LEFR289	57	58	1	0.18	0.18	2	1	-0.5	
LEFR289	58	59	1	0.20	0.3	2	2	-0.5	
LEFR289	59	60	1	0.28	0.24	2.5	3	-0.5	
LEFR289	60	61	1	0.21	0.43	3.5	7	-0.5	
LEFR289	61	62	1	0.19	0.34	3.5	2	-0.5	
LEFR289	62	63	1	0.26	0.66	2	1.5	0.5	
LEFR289	63	64	1	0.15	0.17	0.5	0.5	-0.5	
LEFR289	64	65	1	0.10	0.05	0.5	0.5	-0.5	
LEFR289	65	66	1	0.10	0.06	0.5	0.5	-0.5	
LEFR289	66	67	1	0.08	0.05	0.5	0	-0.5	
LEFR289	67	68	1	0.13	0.09	0.5	0	-0.5	
LEFR289	68	69	1	0.18	0.07	1	1	-0.5	
LEFR289	69	70	1	0.36	0.11	1.5	1	-0.5	



#### Hole ID To (m) Cu (%) Au (g/t) W (ppm) Ag (g/t) Geology From (m) (m)\* (ppm) LEFR289 70 71 0.52 0.08 -0.5 3 1 2.5 LEFR289 0.56 4.5 4.5 71 72 1 0.1 -0.5 LEFR289 72 73 0.39 0.18 0.5 1 6 LEFR289 73 74 1 0.29 0.17 6 5 -0.5 LEFR289 74 75 1 0.17 0.06 2 3 -0.5 LEFR289 75 76 0.07 0.03 1.5 0.5 -0.5 1 1 FFR289 76 77 1 0.07 0.06 -0.5 Basalt-oxidised 2 1 LEFR289 77 78 1 0.07 0.02 2 1 -0.5 LEFR289 78 79 1 0.08 0.03 1.5 0.5 -0.5 LEFR289 79 80 1 0.11 0.04 2.5 1.5 -0.5 I FFR289 80 81 1 0.12 0.06 25 15 -0.5 LEFR289 81 82 0.20 0.07 3 1 -0.5 1 LEFR289 82 83 1 0.20 0.05 2.5 1 -0.5 LEFR289 83 84 1 0.19 0.06 2 1 -0.5 LEFR289 84 85 1 0.22 0.08 3 2.5 -0.5 LEFR289 85 86 1 0.40 0.28 4 5 -0.5 LEFR289 86 87 1 0.14 0.16 2 1.5 -0.5 LEFR289 87 88 1 0.14 0.06 2 1 -0.5 LEFR289 88 89 1 0.16 0.09 1 -0.5 3 LEFR289 89 90 1 0.09 0.14 1 -0.5 3 LEFR289 90 91 1 0.09 0.08 3.5 1 -0.5 LEFR289 91 92 1 0.05 0.11 1 0.5 -0.5 LEFR289 92 93 1 0.06 0.06 1.5 1.5 -0.5 LEFR289 93 94 1 0.03 0.04 1 1 -0.5 LEFR289 94 95 1 0.03 -0.01 0.5 0 -0.5 Enitode altered basalt LEFR289 96 0.06 0.05 -0.5 95 1 1 2 LEFR289 96 97 0.09 0.08 4 2 1 -0.5 LEFR289 97 98 0.11 0.18 7.5 3 -0.5 1 LEFR289 99 0.04 0.06 2.5 1.5 -0.5 98 1 LEFR289 99 100 0.06 -0.5 1 0.06 3 2 LEFR289 100 101 1 0.13 0.11 7 2 -0.5 LEFR289 102 0.09 0.06 1.5 -0.5 101 1 3 LEFR289 102 103 0.14 0.11 -0.5 5 1 1 LEFR289 103 104 1 0.09 0.08 4 1.5 -0.5 LEFR289 104 0.09 0.12 3.5 1.5 -0.5 105 1 LEFR289 105 106 0.10 0.05 2.5 0.5 -0.5 1 LEFR289 106 107 0.05 0.03 2.5 1.5 -0.5 1 LEFR289 0.06 0.5 107 108 1 0.05 1.5 -0.5 LEFR289 108 109 1 0.03 0.03 1 1 -0.5 LEFR289 109 110 1 0.05 0.06 1.5 1 -0.5 LEFR289 110 0.02 -0.01 0.5 -0.5 111 LEFR289 111 112 1 0.03 0.04 1.5 1 -0.5 LEFR289 112 113 1 0.02 0.02 1.5 1 -0.5 LEFR289 113 114 1 0.06 0.07 2.5 3 0.5 LEFR289 114 115 0.03 0.02 0.5 -0.5 1 1 LEFR289 115 116 1 0.09 0.26 2.5 1.5 -0.5 I FFR289 116 117 1 0.07 0.07 2 1 -0.5 1 FFR289 117 118 1 0.07 0.15 2.5 3 -0.5 1 FFR289 118 119 1 0 1 1 0 19 15 1.5 -0.5 LEFR289 119 120 1 0.05 0.06 0.5 1 -0.5 LEFR289 120 121 1 0.05 0.04 0.5 0.5 -0.5 LEFR289 121 122 1 0.06 0.22 1.5 0.5 2 LEFR289 122 123 1 0.05 0.17 2 2 -0.5 LEFR289 3.5 Chlorite altered basalt 123 124 1 0.10 0.71 4 -0.5 LEFR289 124 125 1 0.09 0.18 3.5 12 -0.5 LEFR289 125 126 1 0.12 0.08 2.5 3.5 -0.5 LEFR289 126 127 1 0.09 0.06 2 1 -0.5 LEFR289 127 128 1 0.06 0.02 1.5 1 -0.5 LEFR289 128 129 1 0.09 0.03 2 1.5 -0.5 LEFR289 129 130 0.03 -0.01 1.5 -0.5 1 1 LEFR289 130 131 1 0.05 0.06 1.5 1 0.5 LEFR289 0.04 0.02 1.5 -0.5 131 132 1 2 LEFR289 0.44 34.5 0.15 31 -0.5 132 133 1 LEFR289 134 0.07 0.02 133 1 5 3.5 -0.5

-0.01

-0.01

0.02

0.05

0.06

-0.01

1.5

1

2.5

2

2

2.5

1

1.5

2

2

1

1.5

-0.5

-0.5

-0.5

-0.5

-0.5

-0.5

#### Table 3 cont. LEFR289 Drill Results

Мо

Interva

**11** | Page

LEFR289

LEFR289

LEFR289

LEFR289

LEFR289

LEFR289

134

135

136

137

138

139

135

136

137

138

139

140

1

1

1

1

1

0.03

0.02

0.06

0.10

0.09

0.04



#### Table 3 cont. LEFR289 Drill Results

								esuita	
Hole ID	From (m)	To (m)	Interval (m)*	Cu (%)	Au (g/t)	W (ppm)	Mo (ppm)	Ag (g/t)	Geology
LEFR289	140	141	1	0.07	-0.01	2.5	1.5	-0.5	
LEFR289	141	142	1	0.05	-0.01	2	1.5	-0.5	
LEFR289	142	143	1	0.05	-0.01	1.5	1	-0.5	Chlorite altered basalt
LEFR289	143	144	1	0.07	0.04	1.5	1	-0.5	
LEFR289	144	145	1	0.08	0.11	7	7.5	-0.5	
LEFR289	145	146	1	0.05	0.23	5	4.5	-0.5	
LEFR289	146	147	1	0.08	0.06	3.5	3	-0.5	
LEFR289	147	148	1	0.04	0.03	3.5	3.5	-0.5	
LEFR289	148	149	1	0.06	0.1	3.5	3	-0.5	
LEFR289	149	150	1	0.10	0.06	4	2.5	-0.5	
LEFR289	150	151	1	0.08	0.09	5	2.5	-0.5	Epidote/magnetite altered basal
LEFR289	151	152	1	0.06	0.03	2.5	1.5	-0.5	
LEFR289	152	153	1	0.12	0.05	6	4	-0.5	
LEFR289	153	154	1	0.09	0.05	4.5	2	-0.5	
LEFR289	154	155	1	0.08	0.03	3	1.5	-0.5	
LEFR289	155	156	1	0.02	-0.01	2	1.5	-0.5	
LEFR289	156	157	1	0.19	0.1	9	5	-0.5	
LEFR289	157	158	1	0.11	0.09	3.5	4	-0.5	Porphyry
LEFR289	158	159	1	0.05	0.04	3	3.5	-0.5	горнугу
LEFR289	159	160	1	0.05	0.03	2.5	3	-0.5	
LEFR289	160	161	1	0.09	0.1	2	1.5	-0.5	
LEFR289	161	162	1	0.28	0.54	12.5	20.5	-0.5	
LEFR289	162	163	1	0.02	0.02	1.5	2	-0.5	
LEFR289	163	164	1	0.05	0.04	3	2.5	-0.5	Epidote/chlorite altered basalt
LEFR289	164	165	1	0.05	0.02	2.5	2.5	-0.5	
LEFR289	165	166	1	0.05	0.02	2.5	2	-0.5	with gypsum, magnesite and native copper
LEFR289	166	167	1	0.03	-0.01	3	2	-0.5	native copper
LEFR289	167	168	1	0.09	0.02	2.5	2	-0.5	1
LEFR289	168	169	1	0.03	0.05	2.5	2.5	-0.5	
LEFR289	169	170	1	0.02	-0.01	2.5	2	-0.5	
LEFR289	170	171	1	0.03	0.02	2.5	2	-0.5	
LEFR289	171	172	1	0.05	0.04	5	9.5	-0.5	1
LEFR289	172	173	1	0.02	0.05	4	2	-0.5	1
LEFR289	173	174	1	0.02	0.02	2.5	2.5	-0.5	1
LEFR289	174	175	1	0.04	0.06	5	2.5	-0.5	1
LEFR289	175	176	1	0.03	0.06	5	2.5	-0.5	1
LEFR289	176	177	1	0.03	0.05	3	1.5	-0.5	1
LEFR289	177	178	1	0.04	0.06	3	1.5	-0.5	1
LEFR289	178	179	1	0.06	0.06	3	1.5	-0.5	
LEFR289	179	180	1	0.09	0.03	3.5	1.5	-0.5	
LEFR289	180	181	1	0.05	0.02	2	1	-0.5	
LEFR289	181	182	1	0.41	0.13	8.5	4	2.5	1
LEFR289	182	183	1	0.27	0.14	3	1.5	-0.5	1
LEFR289	183	184	1	0.04	0.13	2	1	-0.5	1
LEFR289	184	185	1	0.04	0.22	3.5	1.5	-0.5	
LEFR289	185	186	1	0.05	0.56	7.5	3	-0.5	Fridate (able site 11 11 11
LEFR289	186	187	1	0.06	0.08	2.5	1.5	-0.5	Epidote/chlorite altered basalt
LEFR289	187	188	1	0.13	0.35	5	7	-0.5	with gypsum, magnesite and
LEFR289	188	189	1	0.05	0.05	2.5	1.5	-0.5	native copper
LEFR289	189	190	1	0.04	0.04	3	1.5	-0.5	1
LEFR289	190	191	1	0.03	0.02	1.5	1	-0.5	
LEFR289	190	191	1	0.03	0.02	3	1.5	-0.5	
LEFR289	191	192	1	0.01	-0.01	3.5	3	-0.5	
LEFR289	192	193	1	0.01	0.01	3	2	-0.5	
LEFR289	193	195	1	0.02	0.05	5	4.5	-0.5	
LEFR289	195	196	1	0.03	0.06	3.5	2.5	-0.5	
LEFR289	196	190	1	0.02	0.00	4	2.5	-0.5	
LEFR289	190	197	1	0.02	0.04	5	2	-0.5	
LEFR289	197	198	1	0.02	0.04	2.5	1	-0.5	
LEFR289	198	200	1	0.03	0.09	2.5	2	-0.5	
LEFR289	200	200	1	0.03	0.38	4	2	-0.5	
LEFR289 LEFR289	200	201	1	0.05	0.15	4 5	2.5	-0.5	
LEFR289 LEFR289	201	202	1	0.07	0.5	5 4.5	3	-0.5	
LEFR289	203	204	1	0.09	0.42	8	3	-0.5	l



#### Table 3 cont. LEFR289 Drill Results

			Iable	5 601		LKT0:	ווווס ל	NG20	1113
Hole ID	From (m)	To (m)	Interval (m)*	Cu (%)	Au (g/t)	W (ppm)	Mo (ppm)	Ag (g/t)	Geology
LEFR289	204	205	1	0.02	0.04	2.5	1.5	0.5	
LEFR289	205	206	1	0.07	0.03	1.5	1.5	-0.5	Porphyry
LEFR289	206	207	1	0.41	0.1	1.5	2	-0.5	
LEFR289	207	208	1	0.19	0.06	3.5	2.5	-0.5	
LEFR289	208	209	1	0.11	0.09	4	2	-0.5	
LEFR289	209	210	1	0.03	0.05	1.5	1.5	-0.5	
LEFR289	210	211	1	0.05	0.06	3	1.5	-0.5	
LEFR289	211	212	1	0.12	0.07	2.5	1.5	0.5	
LEFR289	212	213	1	0.19	0.58	13	4.5	-0.5	
LEFR289	213	214	1	0.13	0.47	4.5	2	-0.5	
LEFR289	213	215	1	0.13	0.1	3.5	1.5	-0.5	Basalt with native copper and
LEFR289	214	215	1	0.05	0.14	2.5	2	-0.5	magnesite
LEFR289	215	210	1	0.81	0.14	2.5	28.5	-0.5	
LEFR289	210	217	1	1.13	0.21	2	18.5	0.5	
LEFR289	217	218	1	0.52	0.34	4.5	8	-0.5	
LEFR289	218	219	1	0.52	0.08	3	6.5	-0.5	
			1						
LEFR289	220	221		0.28	0.07	3	5.5	-0.5	
LEFR289	221	222	1	0.40	0.08	3.5	4.5	-0.5	
LEFR289	222	223	1	0.30	0.09	3.5	2.5	-0.5	Dami
LEFR289	223	224	1	0.09	0.03	5	3	-0.5	Porphyry
LEFR289	224	225	1	0.03	-0.01	2.5	2.5	-0.5	
LEFR289	225	226	1	0.02	-0.01	1	2.5	-0.5	
LEFR289	226	227	1	0.04	-0.01	1.5	2.5	-0.5	
LEFR289	227	228	1	0.05	0.3	1.5	2	-0.5	
LEFR289	228	229	1	0.02	-0.01	1	2.5	-0.5	
LEFR289	229	230	1	0.03	0.02	2.5	3	-0.5	
LEFR289	230	231	1	0.03	0.03	2.5	2.5	-0.5	
LEFR289	231	232	1	0.09	0.08	1	6.5	-0.5	Basalt with disseminated pyrite
LEFR289	232	233	1	0.04	0.07	1	5.5	-0.5	
LEFR289	233	234	1	0.07	0.13	1.5	5	-0.5	
LEFR289	234	235	1	0.14	0.1	1	3	-0.5	
LEFR289	235	236	1	0.04	0.05	1	3	-0.5	
LEFR289	236	237	1	0.12	0.04	1	4	-0.5	
LEFR289	237	238	1	0.05	0.07	0.5	3	-0.5	
LEFR289	238	239	1	0.05	0.12	1.5	1.5	-0.5	
LEFR289	239	240	1	0.05	0.03	1	0.5	-0.5	
LEFR289	240	241	1	0.31	0.24	3	2	1	
LEFR289	241	242	1	0.26	0.27	9.5	5	1	Basalt with disseminated pyrite
LEFR289	242	243	1	0.04	0.08	1.5	1	-0.5	p,
LEFR289	243	244	1	0.28	0.14	2	5.5	1	
LEFR289	243	244	1	0.28	0.14	3	4	-0.5	
LEFR289	244	245	1	0.17	0.09	3.5	4	-0.5	
LEFR289	245	246	1	0.12	0.09	2.5	4	-0.5	
LEFR289	246	247	1	0.03	0.02	4	3	-0.5	
LEFR289	247	248	1	0.04	0.04	4 3.5	4.5	-0.5	
LEFR289	249	250	1	0.04	0.03	6	3.5	-0.5	Porphyry with disseminated pyrite
LEFR289	250	251	1	0.02	0.03	4	3	-0.5	For phyry with disseminated pyrite
LEFR289	251	252	1	0.02	-0.01	5	2.5	-0.5	
LEFR289	252	253	1	0.05	0.05	6.5	4	-0.5	
LEFR289	253	254	1	0.26	0.16	3.5	65	-0.5	
LEFR289	254	255	1	0.17	0.12	3.5	25	-0.5	
LEFR289	255	256	1	0.05	0.03	4.5	4.5	-0.5	
LEFR289	256	257	1	0.01	-0.01	5	4	-0.5	
LEFR289	257	258	1	0.02	-0.01	6.5	7	-0.5	
LEFR289	258	259	1	0.81	0.19	1.5	3	3	
LEFR289	259	260	1	0.46	0.14	1	3	2	
LEFR289	260	261	1	0.33	0.08	2	2.5	1.5	j i
	200			0.22	0.11	2.5	8	1	Basalt with magnetite,
LEFR289	261	262	1	0.22	0.111				
LEFR289 LEFR289		262 263	1	0.22	0.1	11.5	4	0.5	magnesite, and calcite
	261						4 5.5	0.5 -0.5	
LEFR289	261 262	263	1	0.10	0.1	11.5			•

13 | Page



#### Table 3 cont. LEFR289 Drill Results

LFFR2826626710.01-0.0143-0.5LFFR2826826910.020.0233-0.5LFFR2927027110.01-0.012.53-0.5LFFR2927027110.01-0.012.53-0.5LFFR2927027110.01-0.012.53-0.5LFFR2927127210.01-0.012.5-0.5-0.5LFFR2927327710.01-0.012.5-2.5-0.5LFFR2927327710.01-0.012-2-0.5LFFR2927327710.01-0.012.5-2.5-0.5LFFR2927327910.020.021.5-2.5-0.5LFFR2927327910.020.0232.5-0.5LFFR2928128310.01-0.0113-0.5LFFR2928328410.01-0.0113-0.5LFFR2928328510.01-0.0113-0.5LFFR2928328510.01-0.012.53.5-0.5LFFR2929329410.01-0.012.53.5-0.5LFFR2929329410.01-0.012.53.5-0.5 <th>Hole ID</th> <th>From (m)</th> <th>To (m)</th> <th>Interval (m)*</th> <th>Cu (%)</th> <th>Au (g/t)</th> <th>W (ppm)</th> <th>Mo (ppm)</th> <th>Ag (g/t)</th> <th>Geology</th>	Hole ID	From (m)	To (m)	Interval (m)*	Cu (%)	Au (g/t)	W (ppm)	Mo (ppm)	Ag (g/t)	Geology
LEFR2826827010.010.023.330.05LEFR2827027110.01-0.012.53-0.05LEFR2827027110.01-0.012.53-0.05LEFR2827127210.01-0.012.5-0.5-0.5LEFR2827327510.01-0.012.5-0.5-0.5LEFR2827327610.01-0.012.5-0.5-0.5LEFR2827527610.01-0.012.5-0.5-0.5LEFR282777.710.020.026.5-2.5-0.5LEFR2827727810.020.026.5-2.5-0.5LEFR2827928010.020.0132.5-0.5LEFR282811.00.020.0113-0.5LEFR282831.00.00-0.0113-0.5LEFR282831.00.00-0.021.53.5-0.5LEFR282841.00.01-0.0113-0.5LEFR282831.00.01-0.011.53.5-0.5LEFR282841.00.01-0.011.53.5-0.5LEFR282891.00.01-0.011.53.5-0.5LEFR282991.00.0	LEFR289	266	267		0.01	-0.01	4		-0.5	
LEFR.2020010.010.023.530.5LEFR.2027127210.010.02230.5LEFR.2027327410.010.0222.530.5LEFR.2027327510.010.023.52.50.5LEFR.2027527610.010.023.52.50.5LEFR.2027527610.010.0252.50.5LEFR.2027627710.020.044.530.5LEFR.2027627710.020.044.530.5LEFR.2027827810.020.044.530.5LEFR.2027828010.020.033.52.50.5LEFR.2028328410.000.01130.5LEFR.2028328410.000.0132.50.5LEFR.2028528610.000.013.53.50.5LEFR.2028528610.010.023.53.50.5LEFR.2028528610.010.023.53.50.5LEFR.2028528610.010.023.53.50.5LEFR.2028528610.010.013.53.50.5 <tr<< th=""><th>LEFR289</th><th>267</th><th>268</th><th>1</th><th>0.01</th><th>-0.01</th><th>4</th><th>3.5</th><th>-0.5</th><th></th></tr<<>	LEFR289	267	268	1	0.01	-0.01	4	3.5	-0.5	
IFF229         270         271         1         0.01         0.00         2.5         3         0.5           IFF229         271         272         1         0.03         0.02         2         3         0.5           IFF289         272         273         1         0.03         0.02         3         2.5         -0.5           IFF289         275         276         1         0.01         0.02         3.5         2.5         -0.5           IFF289         277         278         1         0.02         0.02         6.5         2.5         -0.5           IFF289         277         278         1         0.02         0.04         4.5         3         -0.5           IFF289         281         282         1         0.01         0.01         1         3         -0.5           IFF289         283         284         1         0.01         0.01         3         2.5         -0.5           IFF289         283         284         1         0.01         0.01         3         -0.5           IFF289         285         28         0.01         0.01         3         -0.5										
LEFR280         27.1         27.2         1         0.01         0.02         2         3         -0.5           LEFR280         27.3         27.4         1         0.02         0.01         2.5         2.5         -0.5           LEFR280         27.3         27.6         1         0.01         0.02         3.5         2.5         -0.5           LEFR280         27.6         27.7         1         0.01         0.02         5.5         2.5         -0.5           LEFR280         27.7         1         0.02         0.04         4.5         3         0.5           LEFR280         27.7         1         0.02         0.03         3.5         2.5         0.5           LEFR280         28.2         1         0.01         0.01         3         0.5           LEFR280         28.2         1         0.00         -0.01         1         3         -0.5           LEFR280         28.4         28.5         1         0.00         -0.01         3.5         -0.5           LEFR280         28.5         28.6         1         0.01         0.02         3.5         -0.5           LEFR280         29.3										
LEFR280         27.2         27.3         1         0.03         0.02         2         2.5         0.5           LEFR280         27.3         27.4         0.01         0.01         0.02         3.5         2.5         0.5           LEFR280         27.6         27.5         1         0.01         0.02         3.5         2.5         0.5           LEFR280         27.6         27.7         27.8         1         0.02         0.5         2.5         -0.5           LEFR280         27.7         27.8         1         0.02         0.02         6.5         2.5         -0.5           LEFR280         27.8         1         0.02         0.03         3.5         2.5         -0.5           LEFR280         28.1         1         0.01         0.01         1         3         -0.5           LEFR280         28.3         28.4         1         0.01         0.01         3         2.55         -0.5           LEFR280         28.5         28.6         1         0.00         0.01         3         0.5           LEFR280         28.5         28.6         1         0.01 <th0.01< th="">         2.5         0.5</th0.01<>										
LEFR280         273         274         1         0.02         -0.01         2.5         2.5         -0.5           LEFR280         275         276         1         0.01         0.02         3.5         2.5         -0.5           LEFR280         275         276         1         0.01         0.02         5.5         2.5         -0.5           LEFR280         277         278         1         0.02         0.04         4.5         3         -0.5           LEFR280         278         278         1         0.02         0.04         4.5         3         -0.5           LEFR280         283         1         0.01         0.01         1         3         -0.5           LEFR280         284         285         1         0.00         -0.01         1         3         -0.5           LEFR280         285         285         1         0.00         -0.01         3         2.5         -0.5           LEFR280         285         285         1         0.00         0.02         3.5         0.5         -0.5           LEFR280         285         286         1         0.01         0.02         3.5										
LEFR28027.427.510.010.023.52.50.65LEFR28027.527.62710.010.026.52.50.5LEFR28027.72.7810.020.026.52.50.5LEFR28027.727.810.020.026.52.50.5LEFR28027.727.810.020.044.530.5LEFR28028.110.020.033.52.50.5LEFR28028.110.010.01130.5LEFR28028.128.00.00-0.0113-0.5LEFR28028.328.610.00-0.0113-0.5LEFR28028.528.610.00-0.0132.5-0.5LEFR28028.528.610.010.0132.5-0.5LEFR28028.528.010.010.023.53.5-0.5LEFR28029.029.110.010.023-0.5LEFR28029.229.310.010.013.5-0.5LEFR28029.229.310.010.013.5-0.5LEFR28029.229.310.010.011.5-0.5LEFR28029.329.410.010.011.5-0.5LEFR28029.72										
IFFR28927517610.010.012220.50.5IFFR28027627710.010.020.52.50.50.5IEFR2802782.7910.020.020.552.50.50.5IEFR2802782.7910.020.033.52.50.50.5IEFR28028028110.000.00320.50.5IEFR28028228310.00-0.01130.5IEFR28028428510.00-0.01240.5IEFR28028428510.00-0.0132.5-0.5IEFR28028428510.000.023.53.5-0.5IEFR28028129010.010.023.53.5-0.5IEFR28029129210.010.023.53.5-0.5IEFR28029129210.010.013.53.5-0.5IEFR28029629710.010.013.5-0.5IEFR28029829910.01-0.013.5-0.5IEFR28029829910.01-0.011.53.5-0.5IEFR28029829910.01-0.011.52.5-0.5IEFR2802933.01<										
LEFR28927617710.010.0252.50.5LEFR28027827910.020.044.530.5LEFR28027827910.020.044.530.5LEFR28028010.020.0862.50.5LEFR28028128210.010.02320.5LEFR28028128210.010.01130.5LEFR28028328410.000.01130.5LEFR28028628710.010.0132.50.5LEFR28028628710.010.0132.50.5LEFR28028628710.010.023.53.50.5LEFR28028628710.010.023.53.50.5LEFR28028029110.010.023.53.50.5LEFR28029229310.010.012.52.50.5LEFR28029229310.010.013.53.50.5LEFR28029229310.010.0113.50.5LEFR28029329410.010.0113.50.5LEFR28029330010.010.0113.50.5LEFR280 <t< th=""><th></th><th></th><th></th><th></th><th></th><th></th><th></th><th></th><th></th><th></th></t<>										
LEFR289         277         778         1         0.02         0.02         6.5         2.5         0.55           LEFR280         278         279         1         0.02         0.04         4.5         3.5         0.55           LEFR280         278         280         1         0.02         0.08         6         2.5         0.55           LEFR280         281         1         0.01         0.02         3.5         2.5         0.55           LEFR280         282         283         1         0.00         0.01         1         3         0.55           LEFR280         284         285         1         0.00         -0.01         3         2.55         0.55           LEFR280         286         287         1         0.01         0.03         4.5         2.5         0.55           LEFR280         289         10         0.01         0.02         3.5         1.5         0.55           LEFR280         289         1         0.01         0.02         2.5         2.5         0.55           LEFR280         293         1         0.01         0.01         3.5         0.5           LEFR										
IEFR289         279         280         1         0.02         0.03         3.5         2.5         -0.5           IEFR289         280         281         1         0.02         0.03         3.5         2.5         -0.5           IEFR289         281         282         1         0.01         0.02         3         2         -0.5           IEFR289         282         283         1         0.01         0.01         1         3         -0.5           IEFR289         284         285         1         0.00         -0.01         3         2.5         -0.5           IEFR289         286         287         1         0.01         0.03         4.5         2.5         -0.5           IEFR289         288         289         1         0.02         0.02         3.5         3.5         -0.5           IEFR289         291         292         1         0.01         0.01         3.5         3.5         -0.5           IEFR289         293         294         1         0.01         0.01         3.5         -0.5           IEFR289         295         1         0.01         0.01         3.5         -0.5 </th <th></th>										
IEFR289         280         281         1         0.02         0.08         6         2.5         -0.5           IEFR289         281         282         1         0.00         -0.01         1         3         -0.5           IEFR289         283         284         1         0.00         -0.01         1         3         -0.5           IEFR289         283         284         1         0.00         -0.01         3         -0.5           IEFR289         285         286         1         0.00         -0.01         3         2.5         -0.5           IEFR289         286         287         1         0.01         0.02         1.5         -0.5           IEFR289         280         291         1         0.01         0.02         3.5         -0.5           IEFR289         292         293         1         0.01         0.01         2.5         2.5         -0.5           IEFR289         293         294         1         0.01         0.01         3.5         -0.5           IEFR289         295         296         1         0.01         -0.01         1.5         2.5         -0.5 <t></t>	LEFR289	278	279	1	0.02	0.04	4.5	3	-0.5	
LEFR289         281         282         1         0.01         0.02         3         2         0.05           LEFR289         282         283         1         0.00         -0.01         1         3         -0.5           LEFR289         284         285         1         0.00         -0.01         2         4         0.55           LEFR289         284         285         1         0.00         -0.01         3         2.5         -0.55           LEFR289         286         287         1         0.01         0.03         4.5         2.5         -0.55           LEFR289         288         289         1         0.02         0.02         3.5         3.5         -0.55           LEFR289         293         290         1         0.01         0.01         3.5         3.5         -0.55           LEFR289         293         294         1         0.01         0.01         3.5         3.5         -0.55           LEFR289         293         1         0.01         0.01         3.5         3.5         -0.55           LEFR289         293         1         0.01         0.01         1.03         0	LEFR289	279	280	1	0.02	0.03	3.5	2.5	-0.5	
LEFR289         282         283         1         0.00         -0.01         1         3         -0.5           LEFR289         283         284         1         0.00         -0.01         1         3         -0.5           LEFR289         285         286         1         0.00         -0.01         3         -0.5           LEFR289         285         286         1         0.00         -0.01         3         -0.5           LEFR289         286         287         1         0.01         0.03         4.5         -0.5           LEFR289         288         289         1         0.01         -0.02         11         3         -0.5           LEFR289         290         291         1         0.01         -0.01         6.5         3.5         -0.5           LEFR289         293         294         1         0.01         -0.01         3.5         -0.5           LEFR289         293         296         1         0.01         -0.01         1.5         2.5         -0.5           LEFR289         297         1         0.01         -0.01         1.5         2.5         -0.5           LEFR	LEFR289	280	281	1	0.02	0.08	6	2.5	-0.5	
LEFR289         283         284         1         0.01         0.01         1         3         -0.5           LEFR289         284         285         1         0.00         -0.01         3         2.5         -0.5           LEFR289         286         287         1         0.01         0.03         4.5         2.5         -0.5           LEFR289         288         289         1         0.02         0.02         11         3         -0.5           LEFR289         289         290         1         0.01         0.02         3.5         -0.5           LEFR289         290         291         0.01         0.01         3.5         -0.5           LEFR289         292         293         1         0.01         0.01         3.5         -0.5           LEFR289         294         295         1         0.01         -0.01         3.5         -0.5           LEFR289         296         297         1         0.01         -0.01         3.5         -0.5           LEFR289         299         3.00         1         0.01         -0.01         1         3.5         -0.5           LEFR289 <t< th=""><th></th><th></th><th></th><th></th><th></th><th></th><th></th><th></th><th></th><th></th></t<>										
LEFR289         284         285         1         0.00         -0.01         2         4         -0.5           LEFR289         285         286         1         0.00         -0.01         3         2.5         -0.5           LEFR289         286         287         1         0.01         0.03         4.5         2.5         -0.5           LEFR289         288         289         1         0.01         0.02         3.5         2.5         -0.5           LEFR289         288         290         1         0.01         0.02         3.5         -0.5           LEFR289         291         292         1         0.01         0.02         2.5         -0.5           LEFR289         293         294         1         0.01         -0.01         3.5         -0.5           LEFR289         293         295         1         0.01         -0.01         3.5         -0.5           LEFR289         296         297         1         0.01         -0.01         1.5         2.5         -0.5           LEFR289         300         301         1         0.01         -0.01         1.5         2.5         -0.5 <th></th>										
LEFR28         285         286         1         0.00         -0.01         3         2.5         -0.5           LEFR28         287         28         1         0.01         0.03         4.5         2.5         -0.5           LEFR28         288         289         1         0.02         0.02         11         3         -0.5           LEFR28         280         290         1         0.01         0.02         3.5         -0.5           LEFR28         290         291         1         0.01         0.02         3.5         -0.5           LEFR28         292         293         1         0.01         0.02         3.5         -0.5           LEFR28         293         294         1         0.01         -0.01         3.5         -0.5           LEFR28         295         296         1         0.01         -0.01         1.5         2.5         -0.5           LEFR28         298         299         1         0.01         -0.01         1.5         2.5         -0.5           LEFR289         300         1         0.01         -0.01         1.5         2.5         -0.5           LEFR289<										
LEFR289         286         287         1         0.01         0.03         4.5         2.5         -0.5           LEFR289         287         288         1         0.04         0.09         23.5         2         -0.5           LEFR289         288         289         1         0.01         0.02         0.22         1.1         3         -0.5           LEFR289         289         290         1         0.01         0.02         3.5         -0.5           LEFR289         291         291         1         0.01         0.02         3.5         -0.5           LEFR289         292         293         1         0.01         -0.01         3.5         3.5         -0.5           LEFR289         293         294         1         0.01         -0.01         3.5         -0.5           LEFR289         295         295         1         0.01         -0.01         1         3.5         -0.5           LEFR289         299         300         1         0.01         -0.01         1         3         -0.5           LEFR289         303         304         1         0.01         -0.01         1         3<										Collected headly with a blacks.
LEFR289         287         288         1         0.04         0.09         23.5         2         -0.5           LEFR289         288         289         1         0.01         0.01         0.11         3         -0.5           LEFR289         290         291         1         0.01         0.02         3.5         3.5         -0.5           LEFR289         291         292         1         0.01         0.02         3.5         3.5         -0.5           LEFR289         292         293         1         0.01         0.01         3.5         3.5         -0.5           LEFR289         292         293         1         0.01         -0.01         3.5         3.5         -0.5           LEFR289         295         296         1         0.01         -0.01         1         3.5         -0.5           LEFR289         296         1         0.01         -0.01         1         3.5         -0.5           LEFR289         300         301         1         0.01         -0.01         1         3         -0.5           LEFR289         303         304         1         0.01         0.01         2.5										
LEFR289         288         289         1         0.02         0.02         11         3         -0.5           LEFR289         290         291         1         0.01         -0.02         3.5         -0.5           LEFR289         290         291         1         0.01         0.02         3.5         3.5         -0.5           LEFR289         291         292         1         0.01         0.02         2.5         2.5         -0.5           LEFR289         292         293         1         0.01         -0.01         3.5         3.5         -0.5           LEFR289         293         294         1         0.01         -0.01         3.5         3.5         -0.5           LEFR289         296         297         1         0.04         0.07         4         3.5         -0.5           LEFR289         296         297         1         0.01         -0.01         1         3.5         -0.5           LEFR289         300         301         1         0.01         -0.01         1         2.5         -0.5           LEFR289         303         304         1         0.01         -0.01										pyrite
LEFR28         289         290         1         0.01         -0.01         6.5         3.5         -0.5           LEFR28         290         291         21         0.01         0.02         2.5         2.5         -0.5           LEFR28         291         292         1         0.01         -0.01         6.5         3.5         -0.5           LEFR28         292         293         1         0.01         -0.01         6.5         3.5         -0.5           LEFR28         292         293         1         0.01         -0.01         3.5         3.5         -0.5           LEFR28         294         295         1         0.01         -0.01         1.5         2.5         -0.5           LEFR28         297         298         1         0.01         -0.01         1.5         2.5         -0.5           LEFR289         300         301         1         0.01         -0.01         1         2.5         -0.5           LEFR289         303         304         1         0.01         -0.01         1         3         -0.5           LEFR289         303         304         1         0.00         0.										
LEFR289         290         291         1         0.01         0.02         3.5         3.5         -0.5           LEFR289         291         292         1         0.01         0.02         2.5         2.5         0.5           LEFR289         292         293         1         0.01         0.01         2.5         3.5         0.5           LEFR289         293         294         1         0.01         0.04         3.5         3         -0.5           LEFR289         295         296         1         0.01         -0.01         2.5         3.5         -0.5           LEFR289         296         297         1         0.04         0.07         4         3.5         -0.5           LEFR289         298         299         1         0.01         -0.01         1         3.5         -0.5           LEFR289         300         301         1         0.01         -0.01         1         2.5         -0.5           LEFR289         303         304         1         0.01         -0.01         1         3         -0.5           LEFR289         303         306         1         0.02         0.33 <th></th>										
LEFR289         291         292         1         0.01         0.02         2.5         2.5         -0.5           LEFR289         292         293         1         0.01         -0.01         6.5         3.5         -0.5           LEFR289         293         294         1         0.01         -0.01         2.5         3.5         -0.5           LEFR289         294         295         1         0.01         -0.01         3.5         3.5         -0.5           LEFR289         296         297         1         0.04         0.07         4         3.5         -0.5           LEFR289         297         298         1         0.01         -0.01         1.5         2.5         -0.5           LEFR289         300         301         1         0.01         -0.01         1.5         2.5         -0.5           LEFR289         301         302         1         0.01         -0.01         1.2         2.5         -0.5           LEFR289         303         304         1         0.01         -0.01         1.3         3         -0.5           LEFR289         303         304         1         0.02										
LEFR289         293         294         1         0.01         0.04         3.5         3         -0.5           LEFR289         295         296         1         0.01         -0.01         3.5         3.5         -0.5           LEFR289         296         297         1         0.00         0.007         4         3.5         -0.5           LEFR289         296         297         1         0.01         0.001         4         3.5         -0.5           LEFR289         298         10         0.01         -0.01         1         3.5         -0.5           LEFR289         299         300         1         0.01         -0.01         1.5         2.5         -0.5           LEFR289         301         302         1         0.01         -0.01         1         3.5         -0.5           LEFR289         303         304         1         0.01         -0.01         1         3         -0.5           LEFR289         306         307         1         0.02         0.35         7         1           LEFR289         306         307         1         0.16         0.45         188         4.5										
LEFR289         294         295         1         0.01         -0.01         2         3         -0.5           LEFR289         295         296         1         0.01         -0.01         3.5         3.5         -0.5           LEFR289         296         297         1         0.04         0.07         4         3.5         -0.5           LEFR289         297         298         1         0.01         -0.01         1         3.5         -0.5           LEFR289         299         300         1         0.01         -0.01         1         3         -0.5           LEFR289         300         301         1         0.01         -0.01         1         3         -0.5           LEFR289         301         302         1         0.01         -0.01         1         3         -0.5           LEFR289         304         305         1         0.01         -0.01         1         3         -0.5           LEFR289         306         307         1         0.16         0.45         188         4.5         -0.5           LEFR289         306         307         1         0.62         359	LEFR289	292	293	1	0.01	-0.01	6.5	3.5	-0.5	
LEFR289         295         296         1         0.01         -0.01         3.5         3.5         -0.5           LEFR289         296         297         1         0.04         0.07         4         3.5         -0.5           LEFR289         297         298         1         0.01         -0.01         1         3.5         -0.5           LEFR289         298         299         1         0.01         -0.01         1.5         2.5         -0.5           LEFR289         300         301         1         0.01         -0.01         1         3.5         -0.5           LEFR289         301         302         1         0.01         -0.01         1         3.5         -0.5           LEFR289         302         303         1         0.01         -0.01         1         3         -0.5           LEFR289         304         305         1         0.65         7         -0.5           LEFR289         306         307         1         0.16         0.45         188         4.5         -0.5           LEFR289         300         310         1         0.41         1.53         1020         31.5<	LEFR289	293	294	1	0.01	0.04	3.5	3	-0.5	
LEFR28         296         297         1         0.04         0.07         4         3.5         -0.5           LEFR28         297         298         1         0.01         0.02         6         3.5         -0.5           LEFR28         299         300         1         0.01         -0.01         1         3.5         -0.5           LEFR28         300         301         1         0.01         -0.01         1         3.5         -0.5           LEFR28         300         301         1         0.01         -0.01         1         2.5         -0.5           LEFR28         302         303         1         0.01         -0.01         1         3         -0.5           LEFR28         303         304         1         0.01         -0.01         1         3         -0.5           LEFR28         305         306         1         0.02         0.03         6.5         7         -0.5           LEFR289         307         308         1         0.30         0.82         396         7.5         1           LEFR289         309         310         1         0.42         535         1 </th <th>LEFR289</th> <th>294</th> <th>295</th> <th>1</th> <th>0.01</th> <th>-0.01</th> <th>2</th> <th>3</th> <th>-0.5</th> <th></th>	LEFR289	294	295	1	0.01	-0.01	2	3	-0.5	
LEFR28         297         298         1         0.01         0.02         6         3.5         -0.5           LEFR28         299         300         1         0.01         -0.01         1         3.5         -0.5           LEFR28         299         300         1         0.01         -0.01         1.5         2.5         -0.5           LEFR28         300         301         1         0.01         -0.01         1         2.5         -0.5           LEFR28         302         303         1         0.01         -0.01         1         2.5         -0.5           LEFR28         302         303         1         0.01         -0.01         1         3         -0.5           LEFR28         305         306         1         0.02         0.03         6.5         7         -0.5           LEFR28         306         307         1         0.16         0.45         188         4.5         -0.5           LEFR289         300         310         1         0.21         0.62         359         13         0.5           LEFR289         310         311         0.21         0.65         7.5										
LEFR289         298         299         1         0.01         -0.01         1         3.5         -0.5           LEFR289         299         300         1         0.01         -0.01         1.5         2.5         -0.5           LEFR289         300         301         1         0.01         -0.01         1         3         -0.5           LEFR289         301         302         1         0.01         -0.01         1         2.5         -0.5           LEFR289         302         303         1         0.01         -0.01         2.5         2.5         -0.5           LEFR289         303         304         1         0.01         -0.01         1         3         -0.5           LEFR289         306         307         1         0.16         0.45         188         4.5         -0.5           LEFR289         300         310         1         0.30         0.82         395         1           LEFR289         303         310         1         0.41         1.53         1020         31.5         2           LEFR289         313         314         1         0.21         0.5         4										
LEFR289         299         300         1         0.01         -0.01         1.5         2.5         -0.5           LEFR289         300         301         1         0.01         -0.01         1         3         -0.5           LEFR289         301         302         1         0.01         -0.01         1         2.5         -0.5           LEFR289         302         303         1         0.01         -0.01         2.5         2.5         -0.5           LEFR289         303         304         1         0.01         -0.01         1         3         -0.5           LEFR289         306         307         1         0.16         0.45         188         4.5         -0.5           LEFR289         307         308         1         0.30         0.82         396         7.5         1           LEFR289         303         310         1         0.73         4.69         1060         39.5         1           LEFR289         310         311         1         0.21         0.62         359         13         0.5           LEFR289         313         314         1         0.16         0.37										
LEFR289         300         301         1         0.01         -0.01         1         3         -0.5           LEFR289         301         302         1         0.01         -0.01         1         2.5         -0.5           LEFR289         302         303         1         0.01         -0.01         1         2.5         -0.5           LEFR289         304         305         1         0.01         -0.01         1         3         -0.5           LEFR289         306         307         1         0.16         0.45         188         4.5         -0.5           LEFR289         306         307         1         0.16         0.45         188         4.5         -0.5           LEFR289         306         307         1         0.16         0.42         39.5         1           LEFR289         308         309         1         0.73         4.69         1060         31.5         2           LEFR289         310         311         1         0.21         16.5         7.5         -0.5           LEFR289         313         314         1         0.02         5.5         8         -0.5										
LEFR289         301         302         1         0.01         -0.01         1         2.5         -0.5           LEFR289         302         303         1         0.01         0.04         2         3         -0.5           LEFR289         303         304         1         0.01         -0.01         2.5         2.5         -0.5           LEFR289         304         305         1         0.01         -0.01         1         3         -0.5           LEFR289         306         307         1         0.16         0.45         188         4.5         -0.5           LEFR289         306         307         1         0.16         0.45         188         4.5         -0.5           LEFR289         307         308         1         0.30         0.82         396         7.5         1           LEFR289         309         310         1         0.73         4.69         1060         315         2           LEFR289         310         311         1         0.15         0.21         165         7.5         -0.5           LEFR289         313         314         1         0.02         5.5										
LEFR289         302         303         1         0.01         0.04         2         3         -0.5           LEFR289         303         304         1         0.01         -0.01         2.5         2.5         -0.5           LEFR289         304         305         1         0.01         -0.01         1         3         -0.5           LEFR289         306         307         1         0.16         0.45         188         4.5         -0.5           LEFR289         306         307         1         0.16         0.45         188         4.5         -0.5           LEFR289         307         308         1         0.30         0.82         396         7.5         1           LEFR289         303         310         1         0.41         1.53         1020         31.5         2           LEFR289         310         311         1         0.21         165         7.5         -0.5           LEFR289         313         314         1         0.09         0.22         16.5         4         -0.5           LEFR289         313         314         1         0.04         0.27         53.5										
LEFR289         303         304         1         0.01         -0.01         2.5         2.5         -0.5           LEFR289         304         305         1         0.01         -0.01         1         3         -0.5           LEFR289         306         307         1         0.02         0.03         6.5         7         -0.5           LEFR289         306         307         1         0.16         0.45         188         4.5         -0.5           LEFR289         307         308         1         0.30         0.82         396         7.5         1           LEFR289         309         310         1         0.73         4.69         1060         39.5         1           LEFR289         301         311         0.21         0.62         359         13         0.5           LEFR289         312         313         1         0.09         0.22         16.5         4         -0.5           LEFR289         313         314         1         0.16         0.37         100         6.5         -0.5           LEFR289         313         316         1         0.13         0.22         5. <th></th>										
LEFR289       304       305       1       0.01       -0.01       1       3       -0.5         LEFR289       305       306       1       0.02       0.03       6.5       7       -0.5         LEFR289       306       307       1       0.16       0.45       188       4.5       -0.5         LEFR289       307       308       1       0.30       0.82       396       7.5       1         LEFR289       309       310       1       0.73       4.69       1060       39.5       1         LEFR289       309       310       1       0.41       1.53       1020       31.5       2         LEFR289       310       311       1       0.015       0.21       165       7.5       -0.5         LEFR289       312       313       1       0.09       0.22       16.5       4       -0.5         LEFR289       314       315       1       0.16       0.37       100       6.5       -0.5         LEFR289       314       315       1       0.16       0.27       53.5       8       -0.5         LEFR289       317       318       1 <t< th=""><th></th><th></th><th></th><th></th><th></th><th></th><th></th><th></th><th></th><th></th></t<>										
LEFR289         306         307         1         0.16         0.45         188         4.5         -0.5           LEFR289         307         308         1         0.30         0.82         396         7.5         1           LEFR289         308         309         1         0.73         4.69         1060         39.5         1           LEFR289         309         310         1         0.41         1.53         1020         31.5         2           LEFR289         310         311         1         0.21         165         7.5         -0.5           LEFR289         311         312         1         0.09         0.22         16.5         4         -0.5           LEFR289         313         314         1         0.09         0.11         22.5         4         -0.5           LEFR289         316         317         1         0.08         0.22         52.5         8         -0.5           LEFR289         316         317         1         0.08         0.42         53         2.5         -0.5           LEFR289         319         320         1         0.02         0.06         8			305	1			1		-0.5	
LEFR289       307       308       1       0.30       0.82       396       7.5       1         LEFR289       308       309       1       0.73       4.69       1060       39.5       1         LEFR289       309       310       1       0.41       1.53       1020       31.5       2         LEFR289       310       311       1       0.21       0.62       359       13       0.5         LEFR289       310       311       1       0.21       0.62       359       13       0.5         LEFR289       311       312       1       0.15       0.21       165       7.5       -0.5         LEFR289       313       314       1       0.09       0.22       16.5       4       -0.5         LEFR289       314       315       1       0.16       0.37       100       6.5       -0.5         LEFR289       316       317       1       0.08       0.22       53.5       8       -0.5         LEFR289       318       319       1       0.04       0.27       53.5       8       -0.5         LEFR289       320       1       0.01 <t< th=""><th>LEFR289</th><th>305</th><th>306</th><th>1</th><th>0.02</th><th>0.03</th><th>6.5</th><th>7</th><th>-0.5</th><th></th></t<>	LEFR289	305	306	1	0.02	0.03	6.5	7	-0.5	
LEFR289       308       309       1       0.73       4.69       1060       39.5       1         LEFR289       309       310       1       0.41       1.53       1020       31.5       2         LEFR289       310       311       1       0.21       0.62       359       13       0.5         LEFR289       311       312       1       0.15       0.21       165       7.5       -0.5         LEFR289       312       313       1       0.09       0.22       16.5       4       -0.5         LEFR289       313       314       1       0.09       0.11       22.5       4       -0.5         LEFR289       315       316       1       0.16       0.37       100       6.5       -0.5         LEFR289       316       317       1       0.08       0.25       34       5.5       -0.5         LEFR289       318       319       1       0.04       0.27       53.5       8       -0.5         LEFR289       312       312       1       0.02       0.06       8       3       -0.5         LEFR289       320       321       1 <td< th=""><th>LEFR289</th><th>306</th><th>307</th><th>1</th><th>0.16</th><th>0.45</th><th>188</th><th>4.5</th><th>-0.5</th><th></th></td<>	LEFR289	306	307	1	0.16	0.45	188	4.5	-0.5	
LEFR289       309       310       1       0.41       1.53       1020       31.5       2         LEFR289       310       311       1       0.21       0.62       359       13       0.5         LEFR289       311       312       1       0.015       0.21       165       7.5       -0.5         LEFR289       311       312       1       0.09       0.22       16.5       4       -0.5         LEFR289       313       314       1       0.09       0.11       22.5       4       -0.5         LEFR289       313       314       1       0.09       0.11       22.5       4       -0.5         LEFR289       313       316       1       0.16       0.37       100       6.5       -0.5         LEFR289       316       317       1       0.08       0.22       53.5       8       -0.5         LEFR289       318       319       1       0.04       0.27       53.5       8       -0.5         LEFR289       320       31       0.01       0.02       53.5       3.5       -0.5         LEFR289       320       321       0.01       0.02 <th>LEFR289</th> <th>307</th> <th>308</th> <th></th> <th>0.30</th> <th>0.82</th> <th>396</th> <th>7.5</th> <th></th> <th></th>	LEFR289	307	308		0.30	0.82	396	7.5		
LEFR29         310         311         1         0.21         0.62         359         13         0.5           LEFR289         311         312         1         0.15         0.21         165         7.5         -0.5           LEFR289         312         313         1         0.09         0.22         16.5         4         -0.5           LEFR289         313         314         1         0.09         0.11         22.5         4         -0.5           LEFR289         313         314         1         0.09         0.11         22.5         4         -0.5           LEFR289         315         316         1         0.16         0.37         100         6.5         -0.5           LEFR289         316         317         1         0.04         0.27         53.5         8         -0.5           LEFR289         318         319         1         0.04         0.27         53.5         2.5         -0.5           LEFR289         319         320         1         0.11         0.34         31.5         3         -0.5           LEFR289         320         321         0.01         0.02         7.	-									
LEFR289         311         312         1         0.15         0.21         165         7.5         -0.5           LEFR289         312         313         1         0.09         0.22         16.5         4         -0.5           LEFR289         313         314         1         0.09         0.11         22.5         4         -0.5           LEFR289         313         314         1         0.09         0.11         22.5         4         -0.5           LEFR289         315         316         1         0.16         0.37         100         6.5         -0.5           LEFR289         316         317         1         0.08         0.22         52.5         8         -0.5           LEFR289         316         317         1         0.04         0.27         53.5         8         -0.5           LEFR289         318         319         1         0.04         0.27         53.5         8         -0.5           LEFR289         319         320         1         0.11         0.34         31.5         3         -0.5           LEFR289         321         322         1         0.02         0.02<										
LEFR289         312         313         1         0.09         0.22         16.5         4         -0.5           LEFR289         313         314         1         0.09         0.11         22.5         4         -0.5           LEFR289         313         314         1         0.09         0.11         22.5         4         -0.5           LEFR289         315         316         1         0.16         0.37         100         6.5         -0.5           LEFR289         316         317         1         0.08         0.22         52.5         8         -0.5           LEFR289         316         317         1         0.08         0.22         53.5         8         -0.5           LEFR289         318         319         1         0.08         0.42         53         2.5         -0.5           LEFR289         319         320         1         0.01         0.34         31.5         3         -0.5           LEFR289         320         321         0.02         0.02         7.5         3         -0.5           LEFR289         322         32         1 <th0.02< th=""> <th0.03< th="">         4</th0.03<></th0.02<>										
LEFR289         313         314         1         0.09         0.11         22.5         4         -0.5           LEFR289         314         315         1         0.16         0.37         100         6.5         -0.5           LEFR289         316         316         1         0.13         0.22         52.5         8         -0.5           LEFR289         316         317         1         0.08         0.25         34         5.5         -0.5           LEFR289         316         317         1         0.08         0.22         53.5         8         -0.5           LEFR289         318         319         1         0.04         0.27         53.5         8         -0.5           LEFR289         319         320         1         0.011         0.34         31.5         3         -0.5           LEFR289         320         321         1         0.02         0.06         8         3         -0.5           LEFR289         321         322         1         0.01         0.02         5         3.5         -0.5           LEFR289         322         323         1         0.02         0.02										
LEFR289         314         315         1         0.16         0.37         100         6.5         -0.5           LEFR289         315         316         1         0.13         0.22         52.5         8         -0.5           LEFR289         316         317         1         0.08         0.25         34         5.5         -0.5           LEFR289         316         317         1         0.04         0.27         53.5         8         -0.5           LEFR289         318         319         1         0.04         0.27         53.5         8         -0.5           LEFR289         319         320         1         0.11         0.34         31.5         3         -0.5           LEFR289         320         321         0.02         0.06         8         3         -0.5           LEFR289         322         323         1         0.02         0.02         7.5         3         -0.5           LEFR289         322         323         324         1         0.02         0.03         7.5         3         -0.5           LEFR289         324         325         1         0.02         0.03	-									
LEFR289         315         316         1         0.13         0.22         52.5         8         -0.5           LEFR289         316         317         1         0.08         0.25         34         5.5         -0.5           LEFR289         316         317         1         0.08         0.27         53.5         8         -0.5           LEFR289         317         318         1         0.04         0.27         53.5         8         -0.5           LEFR289         319         320         1         0.11         0.34         31.5         3         -0.5           LEFR289         320         321         0.01         0.02         0.66         8         3         -0.5           LEFR289         322         323         1         0.02         0.02         7.5         3         -0.5           LEFR289         322         323         1         0.02         0.03         7.5         3         -0.5           LEFR289         322         326         1         0.02         0.03         7.5         3         -0.5           LEFR289         326         327         1         0.02         0.03										
LEFR289         316         317         1         0.08         0.25         34         5.5         -0.5           LEFR289         317         318         1         0.04         0.27         53.5         8         -0.5           LEFR289         317         318         1         0.04         0.27         53.5         8         -0.5           LEFR289         318         319         1         0.08         0.42         53         2.5         -0.5           LEFR289         319         320         1         0.11         0.34         31.5         3         -0.5           LEFR289         320         321         1         0.02         0.06         8         3         -0.5           LEFR289         322         323         1         0.02         0.02         7.5         3         -0.5           LEFR289         322         323         1         0.02         0.04         6.5         2.5         -0.5           LEFR289         324         325         1         0.02         0.03         7.5         3         -0.5           LEFR289         326         327         1         0.04         0.1										
LEFR289         317         318         1         0.04         0.27         53.5         8         -0.5           LEFR289         318         319         1         0.08         0.42         53         2.5         -0.5           LEFR289         319         320         1         0.11         0.34         31.5         3         -0.5           LEFR289         320         321         1         0.02         0.06         8         3         -0.5           LEFR289         320         321         1         0.01         0.02         5         3.5         -0.5           LEFR289         322         323         1         0.02         0.02         7.5         3         -0.5           LEFR289         322         323         1         0.02         0.04         4.5         2.5         -0.5           LEFR289         324         325         1         0.02         0.03         4.5         2.5         -0.5           LEFR289         326         327         1         0.04         0.1         7.5         3.5         -0.5           LEFR289         326         327         1         0.01         7.5										
LEFR289         318         319         1         0.08         0.42         53         2.5         -0.5           LEFR289         319         320         1         0.11         0.34         31.5         3         -0.5           LEFR289         319         320         1         0.01         0.34         31.5         3         -0.5           LEFR289         320         321         1         0.02         0.06         8         3         -0.5           LEFR289         321         322         1         0.01         0.02         5         3.5         -0.5           LEFR289         322         323         1         0.02         0.02         7.5         3         -0.5           LEFR289         323         324         1         0.01         0.03         4         3         -0.5           LEFR289         324         325         1         0.02         0.03         7.5         3         -0.5           LEFR289         326         327         1         0.04         0.1         7.5         3.5         -0.5           LEFR289         326         327         1         0.01         -0.01										Foliated basalt with magnetite,
LEFR289         320         321         1         0.02         0.06         8         3         -0.5           LEFR289         321         322         1         0.01         0.02         5         3.5         -0.5           LEFR289         322         323         1         0.02         0.02         7.5         3         -0.5           LEFR289         322         323         1         0.02         0.02         7.5         3         -0.5           LEFR289         323         324         1         0.01         0.03         4         3         -0.5           LEFR289         324         325         1         0.02         0.04         6.5         2.5         -0.5           LEFR289         326         326         1         0.02         0.03         7.5         3         -0.5           LEFR289         326         327         1         0.04         0.1         7.5         3.5         -0.5           LEFR289         327         328         1         0.01         -0.01         2.5         2.5         -0.5           LEFR289         328         329         1         0.02         0.03				1						
LEFR28932132210.010.0253.5-0.5LEFR28932232310.020.027.53-0.5LEFR28932332410.010.0343-0.5LEFR28932432510.020.046.52.5-0.5LEFR28932532610.020.037.53-0.5LEFR28932632710.040.17.53.5-0.5LEFR28932732810.01-0.012.52.5-0.5LEFR28932832910.020.034.52-0.5	LEFR289	319	320	1	0.11	0.34	31.5	3	-0.5	
LEFR289         322         323         1         0.02         0.02         7.5         3         -0.5           LEFR289         323         324         1         0.01         0.03         4         3         -0.5           LEFR289         324         325         1         0.02         0.04         6.5         2.5         -0.5           LEFR289         324         325         1         0.02         0.04         6.5         2.5         -0.5           LEFR289         325         326         1         0.02         0.03         7.5         3         -0.5           LEFR289         326         327         1         0.02         0.03         7.5         3         -0.5           LEFR289         326         327         1         0.04         0.1         7.5         3.5         -0.5           LEFR289         327         328         1         0.01         -0.01         2.5         2.5         -0.5           LEFR289         328         329         1         0.02         0.03         4.5         2         -0.5	LEFR289	320	321	1	0.02	0.06	8	3	-0.5	
LEFR289         323         324         1         0.01         0.03         4         3         -0.5           LEFR289         324         325         1         0.02         0.04         6.5         2.5         -0.5           LEFR289         325         326         1         0.02         0.03         7.5         3         -0.5           LEFR289         326         327         1         0.04         0.1         7.5         3.5         -0.5           LEFR289         326         327         1         0.04         0.1         7.5         3.5         -0.5           LEFR289         327         328         1         0.01         -0.01         2.5         2.5         -0.5           LEFR289         328         329         1         0.02         0.03         4.5         2.5         -0.5										
LEFR289         324         325         1         0.02         0.04         6.5         2.5         -0.5           LEFR289         325         326         1         0.02         0.03         7.5         3         -0.5           LEFR289         326         327         1         0.04         0.1         7.5         3.5         -0.5           LEFR289         327         328         1         0.01         -0.01         2.5         2.5         -0.5           LEFR289         328         329         1         0.02         0.03         4.5         2.5         -0.5										
LEFR289         325         326         1         0.02         0.03         7.5         3         -0.5           LEFR289         326         327         1         0.04         0.1         7.5         3.5         -0.5           LEFR289         327         328         1         0.01         -0.01         2.5         2.5         -0.5           LEFR289         328         329         1         0.02         0.03         4.5         2         -0.5										
LEFR289         326         327         1         0.04         0.1         7.5         3.5         -0.5           LEFR289         327         328         1         0.01         -0.01         2.5         2.5         -0.5           LEFR289         328         329         1         0.02         0.03         4.5         2         -0.5										
LEFR289         327         328         1         0.01         -0.01         2.5         2.5         -0.5           LEFR289         328         329         1         0.02         0.03         4.5         2         -0.5										
LEFR289 328 329 1 0.02 0.03 4.5 2 -0.5										
LEFR289 329 330 1 0.06 0.13 5 2.5 -0.5				1						

**14 |** Page



#### Table 4 LEFR270-LEFR273 Drill Results

Hole Id	From (m)	To (m)	Interval (m)*	Au (g/t)	Cu (%)	Ag (g/t)	Mo (ppm)	Geology	Comments
LEFR273	24	306	282.00	0.43	0.12	0.34	7.00	Basalt & Porphyry	Mo not assayed 0-28m & 32-116m
Incl	24	32	8.00	0.12	0.57	0.94	2.00	Oxide - Basalt	
Incl	125	131	6.00	0.41	0.70	1.75	151.00	Porphyry	
Incl	185.8	188	2.20	2.64	1.00	5.55	91.00	Basalt	
Incl	272.6	297.3	24.70	3.40	0.25	0.73	11.00	Basalt & Porphyry	
LEFR273	320	325	5.00	0.44	0.01	0.00	2.00	Porphyry	
LEFR271	20	130	110.00	0.31	0.53	1.52	23.00	Basalt & Porphyry	Mo not assayed for 56-68m and 88-96m
Incl	24	52	28.00	0.13	0.93	1.05	3.00	Oxide - Basalt	
Incl	68	86	18.00	0.47	0.48	0.39	3.00	Basalt & Porphyry	
Incl	101	130	29.00	0.58	0.67	3.98	80.00	Basalt & Porphyry	
LEFR272	20	89	69.00	0.13	0.32	0.42	3.00	Oxide - Basalt	
Incl	24	56	32.00	0.17	0.40	0.78	4.00	Oxide - Basalt	
Incl	64	78	14.00	0.13	0.41	0.04	2.00	Oxide - Basalt	
LEFR272	89	96	7.00	-	-	-	-		Core Loss
LEFR272	96	99	3.00	0.18	0.28	0.33	3.00	Oxide - Basalt	
LEFR272	99	100.2	1.20	-	-	-	-		Core Loss
LEFR272	100.2	303.15	202.95	0.23	0.19	0.51	12.00	Basalt & Porphyry	
Incl	135.9	173.2	37.30	0.50	0.44	1.55	22.00	Basalt & Porphyry	
Incl	178.64	194	15.36	0.25	0.37	1.17	15.00	Basalt	
Incl	215.07	218.34	3.27	0.95	0.49	0.96	1.00	Basalt	
Incl	224	232	8.00	0.47	0.46	1.16	21.00	Basalt	
LEFR270	34	70	36.00	0.49	0.53	0.7	15	Oxide - Basalt & Porphyry	,
Incl	35	66	31.00	0.55	0.6	0.78	17	Oxide - Basalt & Porphyry	·
LEFR270	200	206	6.00	0.03	0.12	0.23	1.00	Porphyry	

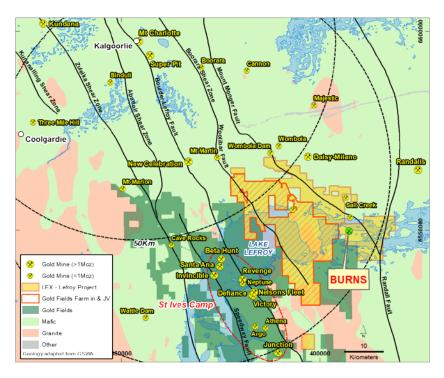
Intersections reported using 0.05% Cu lower cut off, 15m internal dilution, Including intersections: calculated with 0.2% Cu cut off, only report intersections above 0.25% Cu and >2m, 5m internal dilution within grade



#### About Lefroy Exploration Limited and the Lefroy Gold Project

Lefroy Exploration Limited is a WA based and focused explorer taking a disciplined methodical and conceptual approach in the search for high value gold deposits in the Yilgarn Block of Western Australia. Key projects include the Lefroy Gold Project to the southeast of Kalgoorlie and the Lake Johnston Project 120km to the west of Norseman.

The 100% owned Lefroy Gold Project contains mainly granted tenure and covers 637.6km<sup>2</sup> in the heart of the world class gold production area between Kalgoorlie and Norseman. The Project is near Gold Fields' St Ives gold camp, which contains the Invincible gold mine located in Lake Lefroy and is also immediately south of Silver Lake Resources' (ASX:SLR) Daisy Milano gold mining operation. The Project is divided into the Western Lefroy package, subject to a Farm-In Agreement with Gold Fields and the Eastern Lefroy package (100% Lefroy owned). The Farm-In Agreement with Gold Fields over the Western Lefroy tenement package commenced on 7 June 2018. Gold Fields can earn up to a 70% interest in the package by spending up to a total of \$25million on exploration activities within 6 years of the commencement date.



Location of the Lefroy Gold Project relative to Kalgoorlie. The Western Lefroy tenement package subject to the Gold Fields Farm In and Joint Venture, and Gold Fields tenure are also highlighted

For Further Information please contact: Wade Johnson Managing Director Telephone: +61 8 93210984

Email: wjohnson@lefroyex.com



#### Notes Specific-ASX Announcements

The following announcements were lodged with the ASX and further details (including supporting JORC Reporting Tables) for each of the sections noted in this Announcement can be found in the following releases. Note that these announcements are not the only announcements released to the ASX but specific to exploration reporting by the Company of previous exploration at Burns at the Lefroy Gold Project. Exploration results by the previous explorer that refers to the Burns prospect are prepared and disclosed by the Company in accordance with the JORC 2004 code. The Company confirms that is it not aware of any new information or data that materially affects the information included in this market announcement.

- Lefroy Expands Tenement Holding & Secures Au-Cu Prospect: 10 December 2019
- Multiple Gold Trends Confirmed from Eastern Lefroy: 1 September 2020
- Tenement Granted over Burns Au-Cu Prospect: 16 September 2020
- September 2020 Quarterly Activities Report: 29 October 2020
- Drilling Underway at Burns Au-Cu Prospect: 12 January 2021
- Drilling Update-Native copper Intersected at Burns Prospect: 2 February 2021
- Outstanding High-Grade Gold and Copper Mineralisation Intersected at Burns: 23 February 2020
- New Basalt Hosted Gold-Copper Zone Supports Large Burns Mineral System: 9 March 2021
- Exploration Update-Drilling Extends Porphyry at Burns: 26 March 2021
- Diamond Drilling Underway at the Burns Cu-Au Prospect: 21 April 2021
- Resampling of RC holes at Burns confirms and better defines recent Copper Gold intersections: 27 April 2021
- Drill Results Extend Copper Gold Zones at Burns: 29 April 2021
- Multiple Intervals of Altered Porphyry Intersected at Burns: 3 May 2021
- Burns Success Continues-55m vertical depth extension and more strong mineralisation established: 13 May 2021
- Burns Continues to Grow-deeper-wider and a new zone: 25 May 2021
- Burns Drilling Update-first hole on 40N section confirms significant mineralisation extends to the north: 18 June 2021
- Exploration Update-RC drilling commences at the Burns Cu Au prospect: 20 July 2021
- Burns Update-Cu-Au mineralisation confirmed on 0N section, step out drilling extends system: 2 August 2021
- June 2021 Quarterly Activities Report: 28 July 2021
- Exploration Update-Advancing the Burns and Coogee South Prospects: 18 August 2021
- Results from 40N section Further Enhance Burns Cu-Au System: 21 September 2021

The information in this announcement that relates to exploration targets and exploration results is based on information compiled by Wade Johnson a competent person who is a member of the Australian Institute of Geoscientists (AIG). Wade Johnson is employed by Lefroy Exploration Limited. Wade has sufficient experience that is relevant to the style of mineralisation and type of deposits under consideration and to the activity being undertaken to qualify as a Competent Person as defined in the 2012 edition of the JORC Code. Wade Johnson consents to the inclusion in this announcement of the matters based on his work in the form and context in which it appears

#### JORC CODE, 2012 Edition-Table 1 Report – Lefroy Project – Burns Cu-Au Prospect April July 2021 Diamond drilling program-40N section results SECTION 1: SAMPLING TECHNIQUES AND DATA

Criteria	JORC Code Explanation	Commentary
Criteria Sampling techniques	<ul> <li>JORC Code Explanation</li> <li>Nature and quality of sampling (eg cut channels, random chips, or specific specialised industry standard measurement tools appropriate to the minerals under investigation, such as down hole gamma sondes, or handheld XRF instruments, etc). These examples should not be taken as limiting the broad meaning of sampling.</li> <li>Include reference to measures taken to ensure sample representivity and the appropriate calibration of any measurement tools or systems used.</li> <li>Aspects of the determination of mineralisation that are Material to the Public Report. In cases where 'industry standard' work has been done this would be relatively simple (eg 'reverse circulation drilling was used to obtain 1 m samples from which 3 kg was pulverised to produce a 30 g charge for fire assay'). In other cases more explanation may be required, such as where there is coarse gold that has inherent sampling problems. Unusual commodities or mineralisation types (eg submarine nodules) may warrant disclosure of detailed information.</li> </ul>	<ul> <li>Commentary</li> <li>The sampling noted in this release has been carried out using Reverse Circulation (RC) and Diamond drilling (DD) at the Burns Copper (Cu) – Gold (Au) prospect. The drill program comprises 36 RC holes of which 10 of these holes have a DD tail. 2 holes were drilled with a diamond rig from surface. Holes varying in depth from 150m to 585m with an average depth of 200m. All holes were drilled at 60° dip toward 090° (East).</li> <li>Sampling and QAQC protocols as per industry best practice with further details below.</li> <li>RC bulk samples were collected from the cyclone at 1m intervals in plastic buckets and arranged in rows of 30 samples. Four metre composite samples were collected from 0m to the base of transported regolith using a scoop to produce a 2-3kg sample. 1m split samples were collected from the base of transported regolith to end of hole (EOH). 1m split samples were collected directly off the drill rig cone splitter into calico bags attached to the cyclone. The sample collected generally weighed 2-3kg. The samples were sent to the Laboratory in Kalgoorlie then sent to Perth for analysis. The samples were dried, pulverised, split to produce a 40g charge for analysis by fire assay with Au determination by Atomic Absorption Spectrometry (AAS). Additional elements will be derived using a mixed acid digest with ICP finish for Cu, Ag, As, Mo, Fe, Pb, S, Te, W and Zn.</li> <li>DD was conducted utilising NQ sized core as the RC precollar drilled into fresh competent rock. This was left to drillers' discretion. Core was collected in core trays where it was marked up and logged by the supervising geologist. It was noted the there was excellent core recovery and only minor zones of core loss which were recorded by the geologist. Samples are awaiting cutting and sample width of 0.2m and a maximum 1.2m to produce a 2-4kg sample through the interpreted mineralised zone. Once at the lab samples were fired, crushed and prepared to produce a 40g charge for fire assay an</li></ul>
Drilling techniques	• Drill type (eg core, reverse circulation, open- hole hammer, rotary air blast, auger, Bangka, sonic, etc) and details (eg core diameter, triple or standard tube, depth of diamond tails, face-sampling bit or other type, whether core is oriented and if so, by what method, etc).	<ul> <li>digest and sodium peroxide fusion with ICP finish.</li> <li>The diamond drilling (DD) and Reverse Circulation (RC) was completed by Raglan Drilling (Kalgoorlie).</li> <li>DD was commenced using HQ sized core. NQ sized core was primarily used when the drill core recovery became more competent. Accurate bottom of hole orientation marks were captured using an Ace tool.</li> <li>RC Holes LEFR287-295 were completed by completed by an RC rig from Raglan Drilling (Kalgoorlie). Low air face sampling hammer drilling proved satisfactory to penetrate the regolith and reduce contamination risk.</li> </ul>
Drill sample recovery	<ul> <li>Method of recording and assessing core and chip sample recoveries and results assessed.</li> <li>Measures taken to maximise sample recovery and ensure representative nature of the samples.</li> <li>Whether a relationship exists between sample recovery and grade and whether sample bias may have occurred due to preferential loss/gain of fine/coarse material.</li> </ul>	• Diamond core was measured by a field assistant and compared to drilled interval indicated by the drillers. From this, a percentage of recovery can be calculated. Where

Criteria	JORC Code Explanation	Commentary
		• Sample recovery visually inspected and recorded by the rig geologist and sampler.
		Some poor sample return in the overlying transported material (0-10m) during RC drilling
Logging	<ul> <li>Whether core and chip samples have been geologically and geotechnically logged to a level of detail to support appropriate Mineral Resource estimation, mining studies and metallurgical studies.</li> <li>Whether logging is qualitative or quantitative in nature. Core (or costean, channel, etc) photography.</li> <li>The total length and percentage of the relevant intersections logged.</li> </ul>	<ul> <li>Detailed logging of, regolith, lithology, structure, veining, alteration, mineralisation and recoveries recorded in each hole by qualified geologist.</li> <li>Diamond core underwent detailed logging through the entire hole with data to be transferred to the Lefroy drilling database after capture.</li> <li>Analysis of rock type, colour, structure, alteration, mineralisation, veining and geotechnical data were all routinely collected.</li> <li>Geological logging is qualitative in nature and relies on the geologist logging the hole to make assumptions of the core character based on their experience and knowledge.</li> <li>Recovery, RQD (rock quality designation) and magnetic susceptibility measurements were recorded and are considered to be quantitative in nature.</li> <li>Core within the core trays for each hole was photographed using a purpose made camera stand and a quality digital SLR camera and stored in the database.</li> </ul>
Sub-sampling	• If core, whether cut or sawn and whether	All drill holes are logged in their entirety (100%).
techniques and sample preparation	<ul> <li>quarter, half or all core taken.</li> <li>If non-core, whether riffled, tube sampled, rotary split, etc and whether sampled wet or dry.</li> <li>For all sample types, the nature, quality and appropriateness of the sample preparation technique.</li> <li>Quality control procedures adopted for all sub-sampling stages to maximise representivity of samples.</li> <li>Measures taken to ensure that the sampling is representative of the in situ material collected, including for instance results for field duplicate/second-half sampling.</li> <li>Whether sample sizes are appropriate to the grain size of the material being sampled.</li> </ul>	<ul> <li>Drill core has been cut using an automated diamond saw and half sampled with the other half retained.</li> <li>RC</li> <li>A 4m composite sample was collected, from 0m to the base of transported regolith for each hole. Sample weight 2 - 3 kg. The composite samples were collected by using a scoop to collect a representative "split" from each bulk sample that made up a 4m composite interval, this was placed into a pre-numbered calico bag.</li> <li>The remainder of each hole was sampled at 1m intervals directly off a rig-mounted cone splitter into separate prenumbered calico bags. Pre-numbered calico bags containing the samples were despatched to the laboratory for assay.</li> <li>The sample preparation of the RC samples follows industry best practice, involving oven drying, pulverising, to produce a homogenous sub sample for analysis.</li> <li>Along with submitted samples, standards and blanks were inserted on a regular basis of 1 in 20 for standards and 1 in 100 for blanks. Standards were certified reference material prepared by Geostats Pty Ltd.</li> </ul>
Quality of assay data and laboratory tests	<ul> <li>The nature, quality and appropriateness of the assaying and laboratory procedures used and whether the technique is considered partial or total.</li> <li>For geophysical tools, spectrometers, handheld XRF instruments, etc, the parameters used in determining the analysis including instrument make and model, reading times, calibrations factors applied and their derivation, etc.</li> <li>Nature of quality control procedures adopted (eg standards, blanks, duplicates, external laboratory checks) and whether acceptable levels of accuracy (ie lack of bias) and precision have been established.</li> </ul>	<ul> <li>Bureau Veritas's Kalgoorlie Laboratory. Additional elements, will be derived using a mixed acid digest with ICP finish for Cu, Ag, As, Mo, Fe, Pb, S, Te, W and Zn.</li> <li>Selected samples will be analysed for an additional 61 elements using a mixed acid digest and sodium peroxide fusion with ICP finish.</li> <li>Quality control process and internal laboratory checks demonstrate acceptable levels of accuracy. At the laboratory regular assay repeats, lab standards, checks and blanks were analysed.</li> <li>Selected 1m samples in hole LEFR260 were re-assayed by</li> </ul>

Criteria	JORC Code Explanation	Commentary
		<ul> <li>Weighted Average of Au for whole sample</li> </ul>
Verification of sampling and assaying	<ul> <li>The verification of significant intersections by either independent or alternative company personnel.</li> <li>The use of twinned holes.</li> <li>Documentation of primary data, data entry procedures, data verification, data storage (physical and electronic) protocols.</li> <li>Discuss any adjustment to assay data.</li> </ul>	<ul> <li>Capture of field logging is electronic using Toughbook hardware and Logchief software. Logged data is then exported as an xml document to the Company's external database managers which is then loaded to the Company's DATASHED database and validation checks completed to ensure data accuracy. Assay files are received electronically from the laboratory and filed to the Company's server and provided to the external database manager.</li> <li>There has been no adjustment to the assay data. The primary gold (Au) plus additional elements field reported by the laboratory is the priority value used for plotting, interrogating and reporting.</li> </ul>
Location of data points	<ul> <li>Accuracy and quality of surveys used to locate drill holes (collar and down-hole surveys), trenches, mine workings and other locations used in Mineral Resource estimation.</li> <li>Specification of the grid system used.</li> <li>Quality and adequacy of topographic control.</li> </ul>	<ul> <li>Drill hole positions were surveyed using a handheld GPS operated by the rig geologist/field assistant. The final RC and DD hole collar was later surveyed by a DGPS by a third-party contractor.</li> <li>Down holes surveys were completed by Raglan drill crew using a multi-shot gyro which records a survey every &lt;5m down the hole.</li> <li>Grid System – MGA94 Zone 51. Topographic elevation captured by using the differential GPS.</li> </ul>
Data spacing and distribution Data spacing and distribution	<ul> <li>Data spacing for reporting of Exploration Results.</li> <li>Whether the data spacing and distribution is sufficient to establish the degree of geological and grade continuity appropriate for the Mineral Resource and Ore Reserve estimation procedure(s) and classifications applied.</li> <li>Whether sample compositing has been applied.</li> </ul>	<ul> <li>Hole spacing at approximately 40m spaced intervals</li> <li>Mineralisation at the Burns prospect is primarily hosted by a magnetite-biotite altered High Mg basalt which has been intruded by a later felsic to intermediate porphyry intrusion. The contacts of which are not uniform however the intrusion appears to be sub-vertical. Mineralisation is predominantly Cu plus Au. There is an association between Cu and Au mineralisation but they can occur independently of one another. There is a strong upgrade of Cu and Au in the supergene environment approximately 50-100m downhole and this is typically flat in its orientation. A primary system (hypogene) occurs in the fresh rock below 100m depth and at this stage the orientation and main controls on mineralisation may dip toward the west-south-west and plunge toward the south-east, hence the drill orientation toward the east.</li> <li>Drill data spacing is not yet sufficient for mineral resource estimation.</li> </ul>
Orientation of data in relation to geological structure	<ul> <li>Whether the orientation of sampling achieves unbiased sampling of possible structures and the extent to which this is known, considering the deposit type.</li> <li>If the relationship between the drilling orientation and the orientation of key mineralised structures is considered to have introduced a sampling bias, this should be assessed and reported if material.</li> </ul>	<ul> <li>No compositing has been applied to assay results.</li> <li>The east-west orientated drill traverses are considered effective to evaluate the roughly North-West to South-East trending stratigraphy and sub-vertical mineralised structures.</li> <li>The drill orientation is an effective test of "true" width of the host rock due to the fact the host rock unit is striking roughly North-South and dipping 70° to the West.</li> <li>At this stage the primary controls on the hypogene coppergold (Cu-Au) system are not completely understood, however analysis of previous drilling in conjunction with this drilling have determined the drill hole orientation is optimum to determine the true width of mineralisation and improve geological knowledge of the system.</li> </ul>
Sample security	• The measures taken to ensure sample security.	<ul> <li>Samples were bagged in labelled and numbered calico bags, collected and personally delivered to the Bureau Veritas Laboratory (Kalgoorlie) by Company field personnel. Samples were then on sent to the BV lab in Perth. Samples were then sorted and checked for inconsistencies against lodged Submission sheet by Bureau Veritas staff.</li> <li>Bureau Veritas checked the samples received against the Lefroy Exploration Limited (LEX) submission sheet to notify of any missing or extra samples. Following analysis, the sample, pulps and residues are retained by the laboratory in a secure storage yard.</li> </ul>

Criteria	JORC Code Explanation	Commentary
Audits or reviews	<ul> <li>The results of any audits or reviews of sampling techniques and data.</li> </ul>	<ul> <li>All sampling and analytical results of the drill program were reviewed by the Senior Exploration Geologist and Managing Director. Anomalous gold and copper intersections were checked against library core photos and logging to correlate with geology. QAQC reports are auto generated by the database managers and reviewed by staff.</li> </ul>

# Section 2: REPORTING OF EXPLORATION RESULTS – LEFROY PROJECT- Burns Cu-Au Prospect April July 2021 Diamond drilling program-40N section results

	rilling program-40N section results	
Criteria	JORC Code Explanation	Commentary
Mineral tenement and land tenure status	<ul> <li>Type, reference name/number, location and ownership including agreements or material issues with third parties such as joint ventures, partnerships, overriding royalties, native title interests, historical sites, wilderness or national park and environmental settings.</li> <li>The security of the tenure held at the time of reporting along with any known impediments to obtaining a licence to operate in the area.</li> </ul>	<ul> <li>The Lefroy Project is located approximately 50 km in south east from Kalgoorlie, Western Australia and consists of a contiguous package of wholly owned tenements held under title by LEX or its wholly owned subsidiary Monger Exploration Pty Ltd. The work described in this report was completed on Exploration lease E 15/1715.</li> <li>E 15/1715 is held 100% by Monger Exploration Pty Ltd a wholly owned subsidiary of Lefroy Exploration Limited</li> <li>The tenements are current and in good standing with the Department of Mines and Petroleum (DMP) of Western Australia.</li> </ul>
Exploration done by other parties	<ul> <li>Acknowledgment and appraisal of exploration by other parties.</li> </ul>	<ul> <li>1968-1973 BHP: The earliest recognition of the magnetic anomaly was by BHP. The area fell within TR 3697, which had been taken up for nickel. The anomaly stood out on the BMR aeromagnetic contoured plans and BHP was testing aeromagnetic contoures/Enterprise Gold Mines: The ground encompassing Burns was taken up as three Els, E15/19-21.</li> <li>1985 BHP: BHP farmed into E15/21 having re-interpreted the magnetic feature as a potential carbonatite. BHP's E15/5 covered the western one third of the anomaly. Following ground magnetic traverses, BHP drilled two diamond core holes, LR 1 and 2. LR 1 falls within Goldfields E15/1638 and LR 2 falls within P15/6397. The results, which are covered in the next section, did not indicate a carbonatite and so BHP withdrew their interest in the area.</li> <li>1985-1989 CRAE: Meanwhile CRAE was conducting exploration for gold on adjacent tenements and had engaged Jack Hallberg to carry out geological mapping. He mapped suites of intermediate dykes (plagioclase-quartz-hornblende porphyry) intruding basalt in outcrops to the north west of Burns.</li> <li>1992: M. Della Costa took up E15/304 over aeromagnetic anomalies including Burns. The EL was vended into Kanowna Consolidated Gold Mines as part of the St Alvano project. Which comprised a total of 12 ELS. They flew 50m line-spaced aeromagnetics and engaged EHW to interpret. Burns was not highlighted as such but the magnetic anomalies forming portions of the annular ring were tested with air core, leading to the discovery of</li></ul>

Criteria	JORC Code Explanation	Commentary
		<ul> <li>2005-2008 Gladiator Resources: The area was taken up by Sovereign following their assessment of previous work. They identified Homer's Inlet and the S11 area as priority targets. In 2007 a JV was established with Newmont/Sipa covering the gold rights. In 2008 the southern and eastern sectors of W15/774 was surrendered and taken up as E15/1030. The northern sector including Burns was surrendered.</li> <li>2008 Gold Attire: The ground surrendered by Sovereign over</li> </ul>
		<ul> <li>Burns was taken up as E15/1097.</li> <li>2008-2010 Newmont: Newmont joint ventured into the Sovereign and Gold Attire ELs. It conducted an 800 X 400m gravity survey to trace a north-south "Salt Creek-Lucky Bay" corridor through the tenements. This was tested by four lines of aircore on 640 X 160m spacing. Two aircore traverses on a 1200 X 320m spacing were also and conducted across the interpreted intrusion and the surrounding magnetic halo. Infill drilling was conducted following up on the 2.0m @ 5.0 g/t Au intercept in a Goldfields hole, SAL 1089. The hole was reentered and a diamond core tail drilled. This hole falls just inside E15/1638 close to the boundary with P15/6397.</li> </ul>
Contant		<ul> <li>2010-2019 Octagonal Resources: Three phases of AC to define a gold in regolith anomaly east of the main intrusive body. Two phases of RC identified Ag-Cu-Au mineralisation on four sections spaced approx. 40m apart. The drilling recognised Cu mineralisation which due to the host rock association, Octagonal believed there was potential for a much larger intrusion related system so the emphasis was switched from orogenic gold style exploration to predominately copper focussed intrusion related hosted mineralisation. In 2013 surface geophysical techniques were applied looking for conductors that might represent massive sulphides. Ground EM failed to identify any bedrock conductors, but the magnetic surveys did identify anomalies. In 2014, a diamond core hole, OBUDD001, was drilled at -60 degrees to 090 east to 401.5m in order to test the source of the magnetic anomalism, which occurred within the area tested by the RC drilling. It intersected a 3.6m wide zone of mafic-dominant breccia including 0.9m of massive magnetite-chalcopyrite which returned 4.5 g/t Au, 2.6% Cu from 256.4m, within a low-grade zone of 55.95m @ 0.5 g/t Au and 0.2% Cu from 229.85m It was interpreted to be a west-dipping structure and the feeder conduit for the mineralization. A second zone of low-grade mineralization of 38.5m @ 0.5 g/t Au and 0.2% Cu was intersected from 184.5m. An EIS grant in 2015 and a loan from a third-party company allowed for two more DD holes to be completed, however by 2016 the Company was acquired by the third-party loan company and subsequently delisted from the ASX.</li> </ul>
Geology	<ul> <li>Deposit type, geological setting and style of mineralisation.</li> </ul>	The Lefroy Project is located in the southern part of the Norseman Wiluna Greenstone Belt and straddles the triple junction of three crustal units, the Parker, Boorara and Bulong Domain. The Lefroy project tenements are mostly covered by alluvial, colluvial and lacustrine material with very little outcrop. Burns is proximal to the Lake margin and is subsequently under >20-25m of lake sediment and surface sand dune cover. A stripped profile below this cover means that there is no significant dispersion or oxide component to the Burns prospect. Mineralisation is hosted with a High Mg Basalt and in an intermediate composition porphyry which intrudes the basalt. Mineralisation is primarily gold associated with magnetite alteration and copper occurring as native copper and chalcopyrite in veins and veinlets throughout the basalt and porphyry.
Drill hole Information	• A summary of all information material to the understanding of the exploration results including a tabulation of the following information for all Material drill	• Tables containing drill hole collar, survey and intersection data for material drill holes (gold intersections >0.25gpt Au with a max of 2m internal dilution) are included in the Table in the body of the announcement.

Criteria	JORC Code Explanation	Commentary
Criteria Data aggregation methods	<ul> <li>holes:</li> <li>easting and northing of the drill hole collar</li> <li>elevation or RL (Reduced Level – elevation above sea level in metres) of the drill hole collar</li> <li>dip and azimuth of the hole</li> <li>down hole length and interception depth</li> <li>hole length.</li> <li>If the exclusion of this information is justified on the basis that the information is not Material and this exclusion does not detract from the understanding of the report, the Competent Person should clearly explain why this is the case.</li> <li>In reporting Exploration Results, weighting averaging techniques, maximum and/or minimum grade truncations (eg cutting of high grades) and cut-off grades are usually Material and should be stated.</li> <li>Where aggregate intercepts incorporate short lengths of high-grade results, the procedure</li> </ul>	<ul> <li>Table 1 of drill hole collars completed by Lefroy is noted in this announcement.</li> <li>No Information has been excluded.</li> <li>All grades have been length weighted and reported as downhole metres. High grades have not been cut. A lower cut off of 0.25gpt Au has been used to identify significant results (intersections).</li> <li>Where present, higher grade values are included in the intercepts table and assay values equal to or &gt; 1.0 g/t Au have been stated on a separate line below the intercept assigned with the text 'includes'.</li> </ul>
Relationship	<ul> <li>used for such aggregation should be stated and some typical examples of such aggregations should be shown in detail.</li> <li>The assumptions used for any reporting of metal equivalent values should be clearly stated.</li> <li>Reported results have been calculated using 1 samples and is noted in the body of the report. No metal equivalent values or formulas are used.</li> </ul>	<ul> <li>No metal equivalent values or formulas are used.</li> </ul>
between mineralisation widths and intercept lengths	<ul> <li>in the reporting of Exploration Results.</li> <li>If the geometry of the mineralisation with respect to the drill hole angle is known, its nature should be reported.</li> <li>If it is not known and only the down hole lengths are reported, there should be a clear statement to this effect (eg 'down hole length, true width not known').</li> </ul>	<ul> <li>Previous drill coverage and structural measurements from oriented core has provided guidance for the presence of steeply dipping geology comprising a package of rocks containing basalt intruded by diorite porphyry. This data and modelling of prior ground magnetic data provides support for orientation of the drilling. Results from this drill program do not represent 'true widths' however holes are designed to intercept the host sequence perpendicular to its strike.</li> </ul>
Diagrams	<ul> <li>Appropriate maps and sections (with scales) and tabulations of intercepts should be included for any significant discovery being reported. These should include, but not be limited to a plan view of drill hole collar locations and appropriate sectional views.</li> </ul>	<ul> <li>Appropriate summary diagrams (plan) and cross sections are included in the accompanying announcement.</li> </ul>
Balanced reporting	• Where comprehensive reporting of all Exploration Results is not practicable, representative reporting of both low and high grades and/or widths should be practiced to avoid misleading reporting of Exploration Results.	<ul> <li>Significant assay results are provided in Table 1 for the recent LEX RC and DD drill program.</li> <li>Drill holes with no significant results (&lt;2m and &lt;0.50g/t Au) are not reported.</li> <li>Reference to significant assay results from historical drilling are noted in the body of the report.</li> </ul>
Other substantive exploration data	<ul> <li>Other exploration data, if meaningful and material, should be reported including (but not limited to): geological observations; geophysical survey results; geochemical survey results; bulk samples – size and method of treatment; metallurgical test results; bulk density, groundwater, geotechnical and rock characteristics; potential deleterious or contaminating substances.</li> </ul>	
Further work	<ul> <li>The nature and scale of planned further work (eg tests for lateral extensions or depth extensions or large-scale step-out drilling).</li> <li>Diagrams clearly highlighting the areas of possible extensions, including the main geological interpretations and future drilling areas, provided this information is not commercially sensitive.</li> </ul>	<ul> <li>The appropriate next stage of exploration planning is currently underway and noted in the body of the report.</li> </ul>