

Mt Chalmers Exploration Update



Highlights

4 July 2022

74 diamond and RC holes for 10,157m drilled completed since listing;

Wider than expected mineralised intersections reported in several drillholes;



Multiple wide intersections in recently reported drillholes demonstrate potential for significant resource upgrade including¹;

- 61m @ 3.83 % CuEq (MCDD017)²
- 67m @ 1.51 % CuEq (MCDD044)³
- 69m @ 2.03 % CuEq (MCRC012)⁴



RC drilling scheduled to continue with 1,800 - 2,000m expected to be delivered each month;

Ten RC holes submitted for assay with results expected shortly.

³ ASX Announcement – <u>Further Broad High-Grade Copper, Gold and Zinc Intersections at Mt Chalmers</u>, 28 April 2022

¹ Individual grades presented in table 1.

² ASX Announcement – <u>Multiple Wide High-Grade Intersections Outside Known Resource</u>, 6 October 2021

⁴ ASX Announcement – <u>More Outstanding Copper & Gold Results at Mt Chalmers</u>, 16 June 2022

Overview

QMines Limited (**ASX:QML**) (**QMines** or **Company**) is pleased to provide the following update on recent diamond and RC drilling programs at its flagship Mt Chalmers copper and gold Project, located 17km north-east of Rockhampton in Queensland (Figure 1).

Infill and extensional drill holes in and around the Mt Chalmers resource have retuned several impressive mineralised zones since drilling commenced at the Mt Chalmers Project in March 2021. Outstanding results have been retuned in multiple diamond and RC drillholes with **peak grades up to 38.8% CuEq in drill hole MCDD017**. All CuEq results from QMines drill holes are now summarised in Table 1 with base and precious metal grades also shown.

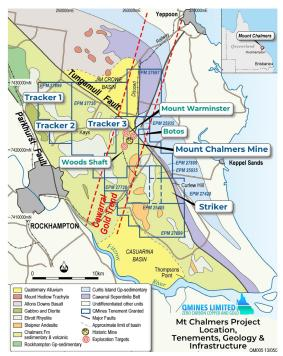


Figure 1: Mt Chalmers Project, tenure, geology and infrastructure.

Management Comment

QMines Executive Chairman, Andrew Sparke, comments:

"The summary of our results to date clearly shows Mt Chalmers is the high quality copper and gold asset with strong growth potential. With over 10,000m drilled since listing we are now starting to see the upside potential of this asset.

The recent acquisition of the Company's RC drill rig is deliver significantly more metres drilled per month. We expect to deliver an additional 10,000 metres of RC results by November 2022 leading to our third resource upgrade and consistent new flow over this period."

Diamond and RC drilling has been ongoing at Mt Chalmers since drilling operations commenced in March 2021. The Company has completed approximately 5,900 metres of diamond and approximately 4,300 metres of RC drilling to date.

To accelerate RC drilling operations the Company made the decision to acquire an RC drill rig with support vehicles and equipment (Figure 2). Experienced drilling personnel were hired to manage, run and maintain the drilling equipment. QMines has also built a base of operations and workshops on site during January – March 2022 (Figure 3). The new RC rig commence drilling in April 2022 at the Mt Chalmers Project.

The Company is now reaping the benefits of this investment with an accelerated drill program and an increase in samples delivered to the laboratory for analysis. This has allowed the Company to move towards an upgraded resource at Mt Chalmers faster than would have otherwise been possible.



Figure 2: QMines RC drilling rig operating at the Mt Chalmers Project, June 2022.



Figure 3: QMines operating base, biodiesel storage, core yard and workshops constructed between January - March 2022.

Recent analysis has shown that some of the historical drilling was not analysed for precious metals or zinc. All drilling by QMines has been analysed for a broad suite of economic minerals including copper, gold, silver, lead and zinc. The infill drilling will not only improve confidence categories in the planned Mineral Resource Estimate, but also allow for better estimation of gold and silver.

Additional work is being undertaken to better understand the distribution and controls on gold mineralisation within the system as recent drilling has highlighted the potential for a late gold overprint.

Both QMines and historical drillholes can be seen in Figures 4 and 5, with Sections AA' and BB' shown in plan in Figures 7 and 8. Sections AA' and BB' show historical and recent QMines drillhole intersections displayed as copper equivalents.

The Mt Chalmers drilling program will continue with the Company planning to deliver a further 20,000 metres of RC drilling in line with the projects planned 30,000 metres of drilling. Investors can expect consistent news flow with results to be reported to the market on a regular basis.

Copper Equivalent Calculations

All Copper Equivalent (CuEq) figures included in this announcement are calculated based on the following formula:

CuEq (%) = (Cu grade x Cu recovery) + ((Pb grade x Pb recovery x Pb price)/Cu Price) + (Zn grade x Zn price x Zn recovery)/Cu price) + ((Au grade x Au price x Au recovery)/Cu price) + ((Ag grade x Ag price x Ag recovery)/Cu price).

- All grades are converted to % and prices converted to \$/t prior to calculating CuEq.
- Commodity price used include: Au price of US\$1,900/oz, Ag price of US\$25/oz, Cu price of US\$6,655/t, Pb price of US\$2,450/t, and Zn price of US\$3,450/t.
- The following metallurgical recoveries have been applied: 97.0% Cu, 87% Au, 70.5% Ag, 85.0% Pb and 77.0% Zn.

It is the company's opinion that all the elements included in the metal equivalents calculation have a reasonable potential to be recovered and sold. CuEq with all results for base and precious metals that make up the CuEq are also shown. The CuEq formula uses the same metal price assumptions and metallurgical recovery grades used in the Company's recent resource upgrade delivered to the market in December 2021¹.

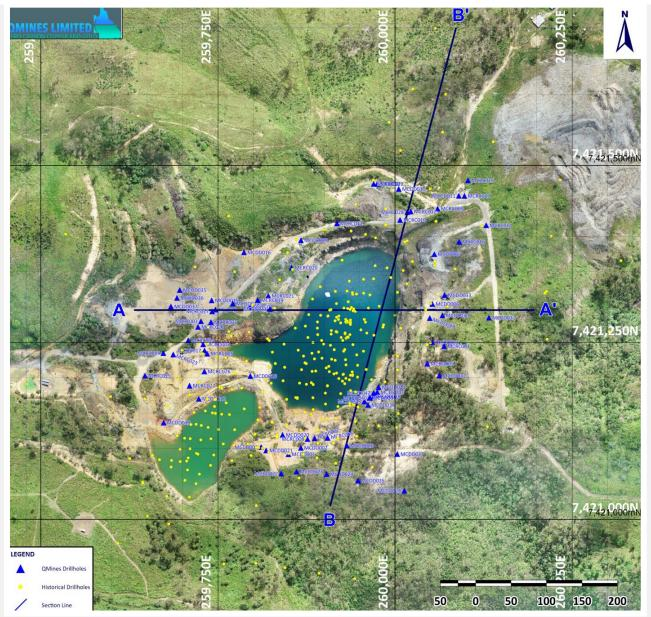


Figure 4: QMines and historical drillhole locations used in Sections AA' and BB'.

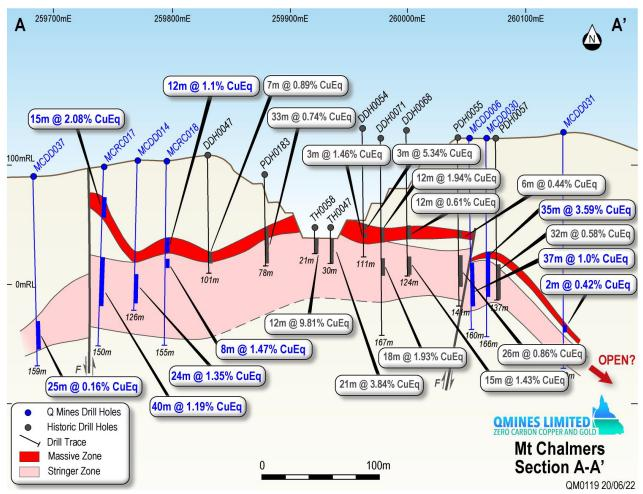
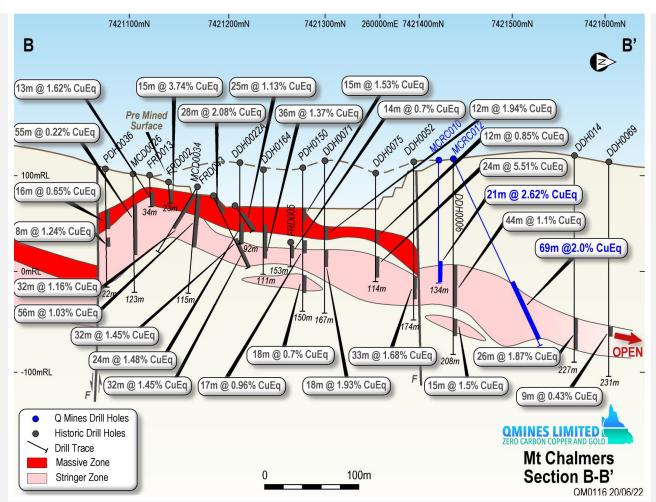


Figure 5: Section AA' mineralised CuEq intersections with revised wireframe and interpreted geology, June 2022.



Updated Geological & Exploration Model

QMines is working on an improved geological and exploration model which will help guide future drill campaigns and resource estimates. The additional drilling together with the work completed by Dr Brett Davis is providing QMines with a more robust structural and geological model¹.

As previously mentioned, observations on gold distribution within Mt Chalmers are being investigated. Historic drilling which did not include analysis for Au and Ag in all drill holes has in the past hampered any investigations into the controls. The gold prospects on the property are thought to largely lie on a NE-SW to NNE-SSW trend named the Cawarral Gold Trend. It is not yet known if the gold in the Mt Chalmers mineral resource estimate is related solely to the VMS mineralisation, a late overprint, or a combination of both.

The model will continue to be adjusted as more information comes to hand. Of particular interest is how the gold-rich Exploration Targets² at Botos and Woods Shaft relate to Mt Chalmers.

Discussion

Kuroko-style mineralisation usually occurs as clusters of mineralised zones, which appears to be the case for Mt Chalmers, which may be only one of several deposits. In addition, the interpreted structural dislocation for the mine area may have caused the break-up of larger mineral bodies structurally dispersing lenses within the general Mt Chalmers area.

The geometry of the Mt Chalmers ore body indicates a relatively flat lying asymmetrical massive sulphide mound (Figure 7) with both historical and recent drilling results intersecting higher grade Cu-Au massive sulphides proximal to the centre of the deposit and high grade Pb, Zn, Ag in the massive sulphide and exhalate ore body distal from the centre of the orebody. Similar metal zoning has also been observed in the stringer/disseminated zone beneath the Massive Sulphide Ore Body where Cu-Au grades are typically higher in the centre and Pb, Zn, Ag grades typically higher distally and at greater depths.

A structural study of drillcore from holes drilled in early 2022 has found that the sulphide stringer zone (**SSZ**) is comprised of anastomosing and multidirectional sulphide veins, often present as breccia cement, with no clearly defined structural orientation. This is more typical of boiling zone architecture. Stringer sulphides are more highly concentrated at the top of the SSZ where they directly underlie the massive sulphide horizon. These findings suggest the massive sulphide horizon has at least in part resulted from the combined surface output of this widespread boiling zone and possibly more so than a single feeder pipe.

Historical drilling is largely constrained in and around the existing Mt Chalmers mine. The Company is extending drilling operations outside the existing wireframe with extensional and additional infill drilling. Recent mineralised intersections appear wider than historical intersections with current assay methods used in the ALS laboratory suggesting higher tenor and grade with precious and base metals. QMines geologists are delivering a significantly more robust geological model to be used in the next resource upgrade and will wireframe all base and precious metals prior to delivering our third mineral resource estimate.

¹ ASX Announcement – Further Broad High-Grade Copper, Gold & Zinc Intersections at Mt Chalmers, 23 November 2021.

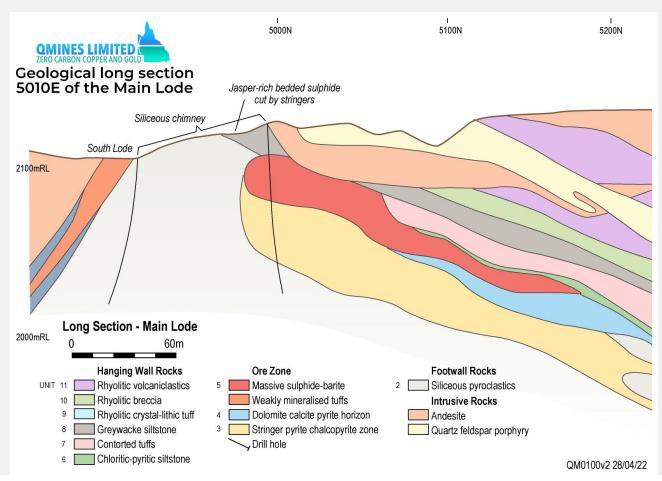


Figure 7: Geological Long Section 5010E of the Mt Chalmers Main Lode (pre-mining), (Large & Both, 1980).

Geology

The geology of the Mt Chalmers area is relatively well-known with the Mt Chalmers mineralisation being identified as a well-preserved, volcanic-hosted massive sulphide ("VHMS") mineralised system containing copper, gold, zinc, lead and silver. Mineral deposits of this type are deemed syngenetic and formed contemporaneously on, or in close proximity to, the sea floor during the deposition of the host-rock units. The mineralisation is believed to have been deposited from hydrothermal fumaroles, or direct chemical sediments or sub-seafloor massive sulphide replacement zones and layers, together with footwall disseminated and stringer zones within the host volcanic and sedimentary rocks.

The mineralisation system at Mt Chalmers displays some similarities to Australian VHMS deposits of Cambro-Ordovician and Silurian age, however closer comparison can be made with the Kuroko-style of VHMS of Tertiary age in Japan (Taube 1990).

The Mt Chalmers mineralisation is situated in the early Permian Berserker Beds, which occur in the fault-bounded Berserker Graben, a structure 120km long and up to 15km wide. The graben is juxtaposed along its eastern margin with the Tungamull Fault and in the west with the Parkhurst Fault (Figure 1). The Berserker Beds lithologies consist mainly of acid to intermediate volcanics, tuffaceous sandstone and mudstone (Kirkegaard and Murray 1970). The strata are generally flat lying, but locally folded. Most common lithotypes are rhyolitic and andesitic lavas, ignimbrites or ash flow tuffs with numerous breccia zones.

Rocks of the Berserker Beds are weakly metamorphosed and, for the most part, have not been subjected to major tectonic disturbance, except for normal faults and localised high strain zones that are interpreted to have developed during and after basin formation. Recent geological work by the Queensland Department of Natural Resources and Mines places volcanic and sedimentary units of the prospective Chalmers Formation, the host unit to the Mt Chalmers copper-gold mineralisation, at the base of the Berserker Beds.

The Ellrott Rhyolite and the Sleipner Member andesite were emplaced synchronously with the deposition of the Chalmers Formation. Late Permian to early Triassic gabbroic and dioritic intrusions occur parallel to the Parkhurst Fault. Smaller dolerite sills and dykes are common throughout the region and in the Berserker Beds.

Ongoing Exploration Activity



Ongoing drill programs for the planned +30,000m of RC and Diamond drilling;



Drilling to commence at the Woods Shaft prospect, the first of three Exploration Targets (JORC 2012);



Preparations underway to drill Tracker 3, the first of four large copper and zinc soil anomilies;



Planned 1,800-line kilometre Heli-EM survey to identify further drill targets; and

Third resource upgrade planned to be released in CY-2022.

Forward-Looking Statements

This document may include forward-looking statements. Forward-looking statements include, but are not limited to, statements concerning QMines Limited planned exploration program and other statements that are not historical facts. When used in this document, the words such as "could," "plan," "expect," "intend," "may", "potential," "should," and similar expressions are forward-looking statements. Although QMines believes that its expectations reflected in these forward-looking statements involve risks and uncertainties and no assurance can be given that further exploration will result in the estimation of a Mineral Resource or a larger Mineral Resource.

Competent Person Statement

Exploration

The information in this document that relates to mineral exploration and exploration targets is based on work compiled under the supervision of Mr Glenn Whalan, a member of the Australian Institute of Geoscientists (AIG). Mr Whalan is QMines' principal geologist and has sufficient experience relevant to the style of mineralisation and type of deposit under consideration and to the activity that he is undertaking to qualify as a Competent Person as defined in the 2012 Edition of the 'Australasian Code for Reporting of Exploration Results, Mineral Resources and Ore Reserves' (JORC 2012 Mineral Code). Mr Whalan consents to the inclusion in this document of the exploration information in the form and context in which it appears.

1															
Hole ID	MGA East*	MGA North*	mRL	Dip	MGA Azi*	Max Depth	M from	M to	Int (m)	Au (g/t)	Ag (g/t)	Cu (%)	Рb (%)	Zn (%)	CuEq (%)
MCDD001	259849.4	7421092.2	103.2	-90	360	130	70.5	78	7.5	0.75	22.9	0.24	3.52	7.39	5.08
including							72.5	74.7	2.2	0.85	40.7	0.54	8.26	16.79	10.84
MCDD002	259867.1	7421101.3	102.8	-90	360	98.9	53.6	58	4.4	0.8	6.4	0.01	0.11	0.13	0.79
including							61.8	63.2	1.2	0.84	65	0.26	1.62	2.63	3.03
MCDD003	259810.9	7421102.4	104.7	-61	285	77.1	54.2	65	10.8	2.96	55.3	2.07	1.94	3.82	6.97
MCDD004	260052.2	7421250.3	137.6	-58.5	278	118.4			н	ole Ab	andor	ned V(DID		
MCDD005	260045.5	7421220.0	139.4	-58.5	276	160.9	116	116	0.6	3.31	87.3	5.21	0.36	0.99	8.95
and							134	141	7.1	0.59	4	2.81	0.01	0.05	3.25
including							140	140	0.5	1.2	12.3	10.35	0.01	0.04	11.12
and							155	156	1	0.12	5.3	1.22	0.01	0.11	1.37
MCDD006	260052.6	7421304.5	125.3	-90	360	160	102	139	37.3	0.22	1.4	0.83	-0.01	0.02	1.00
including							114	116	2	0.61	8.8	4.96	0.03	0.1	5.42
MCDD007	260055.4	7421375.0	120.6	-55	286	170.7	131	160	28.55	1.43	3.5	1.98	-0.01		3.12
including	20000011	, 1210, 010	12010		200		133	133	0.75	6.11	31.1	13.4		0.02	18.16
and							166	170	3.7	0.07	1.4	0.87	0.03	0.02	0.93
MCDD008	259729.3	7421247.4	92.2	-60	95	96.5	21.2	29.9	8.7	0.73	25.7	0.34	1.67	4.37	3.40
and	233723.3	7421247.4	JZ.Z	-00	55	50.5	50.3	51.3	1	0.73	0.9	1.15		0.03	1.45
and							56	65	9	0.4	0.9	0.63	0.02		0.88
									8.5						
and							71	79.5		1.13	5.2	2.13		0.07	3.05
and	2500672	9/0170/9	120.0	FF	00	1/7.0	87	88.3	1.3	0.56	3.4	1.08	0.04		1.56
MCDD009	259867.2	7421394.7	120.0	-55	99	147.8	143	144	1.3	2.87	17.4	11.7	0.09	0.11	13.86
MCDD010	260005.1	7421466.9	134.3	-90	360	189.7	139	154	15.2	2.36	1.3	0.67		-0.01	2.54
including							152	154	2	9.31	2.4	1.34		-0.01	8.75
and							165	166	1	0.81	5.5	2.81		-0.01	3.42
and							177	182	5	0.37	2.6	1.08	0.1	0.49	1.59
MCDD011	260090.1	7421457.2	124.4	-60	343	237.5	186	200	14.6	0.07	1.3	1.01	-0.01	0.01	1.05
and							205.9	222	16.1		NSR	1.08	NSR		1.05
MCDD012	259723.1	7421170.6	93.6	-90	360	51.3	14.3	40	25.7	0.42	5	0.47	NSR		
Including							14.3	17	2.7	1.13	20	1.92		NSR	
Including							23	24.4	1.4	1.48	23	0.96			
Including							28.7	30	1.3	0.9	7	1.75	NSR		2.48
MCDD013	259823.5	7421297.4	110.6	-60	121	108.8	69.9	77.2	7.3	0.34	20	0.12	0.55	1.33	1.26
And							80	81	1	0.58	14	0.21	0.11	3.49	2.21
MCDD014	259770.8	7421305.1	104.3	-90	360	126.3	95	118.6		0.09	2	1.3		NSR	1.35
Including							96.5	101	4.5	0.23	5	3.11		NSR	
Including							114.1	118.6	4.5	0.11	4	3.13		NSR	3.16
MCDD015	259741.3	7421309.6	100.2	-90	360	125.8	104	120	16	0.57	1	2.18	NSR	NSR	2.58
Including							111.6	118.2	7.2	1.11	2	4.15	NSR	NSR	4.93
Including							114	116	2	2.41	4	10.1	NSR	NSR	11.76
MCDD016	259786.6	7421377.6	120.1	-90	360	180.93				Hole	Aban	doned			
MCDD017	259731.2	7421238.6	91.3	-60	96	93.1	6.2	33.8	27.6	0.86	21.4	0.48	1.53	3.93	3.38
Including							21.2	33.8	12.6	12.01	43	0.79	3.25	8.42	15.10
Including							48.4	49.2	0.8	41.51	6	5.85	NSR	NSR	38.87
Including							53.5	55.5	2	22.92	4.7	2.65	NSR	NSR	20.91
Including							58.67	60	1.33	26.6	7.2	6.1	NSR	NSR	27.22
							48.4	67	18.6	6.84	2.6	1.69	NSR	NSR	7.12
Including							1011							11011	

Hole ID	MGA East*	MGA North*	mRL	Dip	MGA Azi*	Max Depth	M from	M to	Int (m)	Au (g/t)	Ag (g/t)	Cu (%)	Рb (%)	Zn (%)	CuEq (%)
MCDD018	259795.6	7421202.5	94.8	-55	309	110.3	35	36	1	0.37	2.5	1.85	NSR	NSR	2.11
Including							48	49	1	0.38	3.6	1.26	NSR	NSR	1.56
Including							63	64	1	7.21	1.8	1.41	NSR	NSR	7.14
Including							71	72	2	10.69	1.8	4.67	NSR	NSR	13.08
Including							91	101.5	10.5	1.3	5.2	1.93	NSR	NSR	2.95
Within							63	101.5	38.5	1.22	2.3	0.76	NSR	NSR	1.73
Within							35	101.5	66.5	0.8	2	0.54	NSR	NSR	1.18
MCDD019	259673.4	7421136.9	92.9	-60	105	60.1	31	39.2	8.2	0.26	3.8	1	NSR	NSR	1.21
MCDD020	259841.2	7421119.7	101.9	-55	295	72	49	57.6	8.6	1.98	36	0.2	1	2	3.19
MCDD021	259817.9	7421097.6	104.6	-55	330	78.7	47.5	63	15.5	0.47	42	0.4	2.3	3.9	3.40
Including							50	55	5	1.14	119	1.1	6.9	11.3	9.66
MCDD022	259839.3	7421064.9	106.9	-90	360	129.4	44	49	5	0.97	39	0.2	0.6	0.8	1.81
and							117	120	3	0.13	10	0.2	0.7	2.2	1.48
MCDD023	259860.8	7421067.6	106.9	-90	360	165.5	123	127	4	0.11	8.7	0.4	0.8	1.7	1.48
MCDD024	259903.5	7421064.2	110.9	-90	360	140.95	103	105	2	0.14	9.4	NSR	0.8	1.6	1.08
and							112	115	3	1.7	7.7	NSR	0.2	1.3	2.00
and							119.7	130	10.3	0.21	8.7	0.1	0.8	1.4	1.15
MCDD025	259947.8	7421054.9	109.6	-90	360	144.4	84	116.9	32.9	0.21	4.9	NSR	0.2	0.4	0.43
MCDD026	259932.1	7421104.4	103.7	-90	360	123.3	32	87.3	55.3	0.1	2	NSR	NSR	0.3	0.22
MCDD027	260003.0	7421092.5	113.8	-90	360	132.5	105	114.1	9.1	0.15	3	0.4	NSR	NSR	0.53
MCDD028	260013.0	7421040.6	124.6	-90	360	188.8	153.7	185	31.3	0.11	3	NSR	NSR	NSR	0.11
MCDD029	260048.9	7421284.6	125.6	-90	360	207.75	93.9	122	28.1	0.1	2	0.3	NSR	NSR	0.39
MCDD030	260066.8	7421288.4	125.6	-90	360	166.4	96.4	131.7	35.3	2.75	4	1.4	NSR	NSR	3.59
including							96.4	101.9	5.5	9.91	13	4	NSR	NSR	11.90
MCDD031	260132.6	7421285.1	131.8	-90	360	200.0	166.3	168.4	2.1	NSR	NSR	0.17	0.16	0.53	0.42
and							185	186	1	0.17	11	0.42	NSR	NSR	0.64
MCDD032	260062.5	7421203.1	139.7	-90	360	154.84		Hole	failed	to rea	ch tar	get de	epth		
MCDD033	260069.9	7421317.1	125.3	-90	360	157.1	130.8	149	18.2	0.09	2	0.53	NSR	NSR	0.60
MCDD034	259962.0	7421162.0	91.7	-80	246	114.6	7.5	63.8	56.3	0.47	8.9	0.35	0.18	0.46	1.03
Including							7.5	9.4	1.9	0.67	26.6	0.81	1.17	2.47	2.90
including							29	32	3	0.72	17	1.03	0.33	NSR	1.82
MCDD035	259696.1	7421324.3	91.6	-90	360	138.3		No	Signi	ficant	Inters	ection	าร		
MCDD036	259692.3	7421313.1	91.6	-90	360	152.9	121.9	123.2	1.25	0.41	6	3.42		NSR	3.70
MCDD037		7421301.0	91.3	-90	360	159.1	121	145	24	NSR	NSR	0.17		NSR	0.16
including							123	124	1	0.12	2.2	0.9	NSR	NSR	0.99
Including							144	145	1	0.1	2.6	0.87	NSR		0.95
MCDD038	259970 0	7421174.0	91.7	-60	340	105.6	14.1	42	27.9	0.64	14.9	1.36	0.14	0.2	2.08
including		, 1211, 1.0	51.7	55	0.0	.00.0	14.1	17.7	3.6	1.83	59.7	5.27	0.64		7.50
Including							28.7	31.7	3	0.69	19.9		NSR	NSR	3.09
and							68.9	101	32.1	0.28	18.8		NSR	0.67	1.45
including							68.9	72	3.1	0.28	16.2	2.21	0.23	0.67	3.05
within							68.9	88	19.1	0.30	10.2	1.23	NSR		1.91
MCDD039	25006/0	7421172.0	91.7	-65	100	119.9	39	47	8	1.04		NSR	0.73	1.16	2.11
	233304.0	/4211/2.0	<i>3</i> 1.7	-03	100	119.9	97.5								
and							97.5	98.5	1	0.66	10.6	1.14	0.53	2.46	2.87

Hole ID	MGA East*	MGA North*	mRL	Dip	MGA Azi*	Max Depth	M from	M to	Int (m)	Au (g/t)	Ag (g/t)	Cu (%)	Рb (%)	Zn (%)	CuEq (%)
MCDD040	259965.0	7421172.0	91.7	-80	98	108.8	13	30.6	17.6	0.24	9.8	0.93	0.1	0.41	1.37
including							24	25	1	0.17	11.7	1.56	NSR	1.05	2.17
including							27.7	28.6	0.9	0.31	16.2	2.86	NSR	NSR	3.16
and							58	100	42	0.1195	2.17	0.152	NSR	0.147	0.32
Including							85	87	2	0.21	5.5	0.72	0.16	0.55	1.18
MCDD041	259975.0	7421180.0	91.7	-60	56	113.2	55.9	58.3	2.4	0.47	26.3	NSR	0.51	1.28	1.27
and							77.1	87	9.9	0.118	NSR	0.461	NSR	NSR	0.54
Including							83	85	2	0.21	2.6	1.39	NSR	NSR	1.54
MCDD042	259970.0	7421179.0	91.7	-60	11	129.3	52	58	6	2.01	35	1.09	0.48	0.93	3.48
and							68	95	27	0.099	NSR	0.358		NSR	0.43
Including							84.7	87.7	3	0.22	4	2.38		NSR	2.52
MCDD043	259957.0	7421167.0	91.7	-58	191	99.7	10.5	42	31.5	0.4	11.2	0.33	0.31	0.82	1.16
including							10.5	17	6.5	0.37	18.8	0.44	0.65	1.55	1.70
including							34	36	2	1.03	18.5	0.57	0.46	1.37	2.22
MCDD044	259977.0	7421187.0	91.7	-45	328	154.9	39.5	106	66.5	0.51	5.9	0.86	0.11	0.45	1.51
Including							41.3	66	24.7	0.693		0.239			1.13
Including							49.7	51.5	1.8	2.22	25.2	0.67		1.49	3.43
Including							62	64	2	0.97	14.5	0.63	0.34	1.15	2.07
Including							73	81	8	1.34	6.8	4.08	NSR	0.5	5.29
within							73	94.2	21.2	0.7	5.9	2.14	NSR	0.6	2.92
Pre-Collar 018		7421296.6	96.0	-90	360	57	38	48	10	0.45	21.1	0.21	1	3.43	2.42
MCRC001	260069.2	7421244.8	138.0	-60	279	142	107	114	7	2.9	119	0.1	3.3	13.7	9.93
MCRC002	259740.3	7421278.8	99.2	-60	99	131	38	51	13	0.44	14.6	0.31	0.42	1.26	1.41
and							77	80	3	0.18	4.2	1.32	NSR	NSR	1.46
and		- / 030 0 0 1					120	125	5	0.1	2.2	0.69		NSR	0.77
MCRC003	259726.2	7421280.1	98.4	-60	99	131	72	75	3	0.63	5.6	1.97		NSR	2.46
MCRC004	259708.2	7421253.0	96.6	-60	99	101	86	100	14	0.19			NSR	NSR	1.04
MCRC005	259734.9	7421234.1	90.8	-60	99	15	10	(0)	24			doned	0.57	0.70	1.00
MCRC006	259904.8 259886.4	7421115.4	102.5	-60	19	59	16	40	24	1.02		0.28	0.57		1.60 2.84
MCRC007		7421114.7	102.3	-60	19	43	18	31	13	2.28	39.1	0.23			
MCRC008 MCRC009	259876.4 260060.0	7421113.8	102.1 124.0	-60	19 360	40 220	22	40 190	18 29	0.26	4.7 3.6	0.19 1.52		0.45 NSR	0.77 1.58
including	200000.0	7421439.0	124.0	-90	905	220	161 161	190	29	0.1	10.5	3.98		NSR	4.17
including							173	105	2	0.28	8.5	3.88		NSR	3.96
including							173	175	2	0.13	6.5 4.7	3.53		NSR	3.56
MCRC010	260007.0	7421423.0	125.0	-90	360	134	113	134	21	0.12	1.9	2.32		NSR	2.62
including	200007.0	7 121723.0	120.0	50	500	134	119	127	8	0.78	2.8	4.2		NSR	4.72
MCRC011	259918.0	7421418.0	126.0	-90	360	170	188	212	24	0.07	1.3	1.27		NSR	1.30
and	200010.0	7-121-10.0	120.0	50	500	170	132	148	16	0.07	7.3	0.09	0.61	1.55	1.13
including							136	138	2	0.52	16.1	0.28		6.82	4.25
MCRC012	260022.0	7421435.0	124.0	-70	10	215	137	206	69	0.52	2.5	1.62		NSR	2.03
including	_00022.0	, 121100.0	12 1.0	, 0		215	137	153	16	0.35	6.2	4.6		NSR	5.11
including							157	159	2	0.75	3.6	4.03		NSR	4.66
including							163	167	4	2.34	3.5	2.09		NSR	3.93
and							172	174	2	3.86	2.4	1.13		NSR	4.20
anu							1/2	1/4	2	J.00	∠.4	1.IJ	INOK	INOK	4.20

Hole ID	MGA East*	MGA North*	mRL	Dip	MGA Azi*	Max Depth	M from	M to	Int (m)	Au (g/t)	Ag (g/t)	Cu (%)	Рb (%)	Zn (%)	CuEq (%)
MCRC013	260098.0	7421457.0	124.0	-90	360	205	150	168	18	0.1	3.3	0.6	NSR	NSR	0.69
MCRC014	260128.7	7421415.5	125.6	-80	280	205	165	178	13	0.06	2	1.22	NSR	NSR	1.25
MCRC015	260103.0	7421479.0	124.0	-75	280	214	153	163	10	0.43	3	0.98	NSR	NSR	1.32
MCRC016	260090.5	7421392.4	125.5	-72	280	178	144	156	12	0.06	1	0.48	NSR	NSR	0.52
MCRC017	259742.0	7421294.0	100.0	-90	360	150	25	40	15	0.22	19.5	0.12	0.9	3.36	2.08
and							76	116	40	0.802	NSR	0.568	NSR	NSR	1.19
Including							79	83	4	0.05	1.8	1.47	NSR	NSR	1.48
Including							107	116	9	3.38	1	1.38	NSR	NSR	4.05
MCRC018	259795.0	7421300.5	104.0	-90	360	155	64	92	28	0.1657	8.682	0.442	0.336	0.626	0.99
Including							64	76	12	0.22	15	0.1	0.68	1.23	1.10
Including							84	92	8	0.13	4.8	1.37	NSR	NSR	1.47
MCRC019	259806.0	7421310.0	107.5	-60	180	140	64	78	14	1.6	33.3	0.36	1.1	1.82	2.98
MCRC020	259854.0	7421356.0	104.0	-90	360	100	84	95	11	0.24	30.2	0.03	0.16	0.42	0.70
and							145	147	2	0.17	3.1	0.94	NSR	NSR	1.07
MCRC021	259821.0	7421316.0	103.0	-65	80	125				Assa	ys Per	nding			
MCRC022	259722.0	7421272.0	98.0	-90	360	125				Assa	ys Per	nding			
MCRC023	259687.0	7421233.0	95.0	-65	90	115				Assa	ys Per	nding			
MCRC024	259673.0	7421235.0	95.0	-70	90	130				Assa	ys Per	nding			
MCRC025	259647.0	7421203.0	93.0	-60	120	100				Assa	ys Per	nding			
MCRC026	259731.0	7421209.0	103.0	-90	360	110	Assays Pending								
MCRC027	259710.0	7421189.0	103.0	-90	360	85	Assays Pending								
MCRC028	260017.0	7421434.0	124.0	-70	350	220	Assays Pending								
MCRC029	260107.0	7421524.0	136.0	75	5	215	Assays Pending								
MCRC030	260113.0	7421529.0	136.0	75	340	194				Assa	ys Per	nding			

Table 1: Significant intercepts from QMines drilling at Mt Chalmers to date.*

*Note MGA 94_56

- In reported exploration results, length weighted averages are used for any non-uniform intersection sample lengths. Length weighted average is (sum product of interval x corresponding interval assay grade), divided by sum of interval lengths and rounded to two decimal points.
- No top cuts have been considered in reporting of grade results, nor was it deemed necessary for the reporting of significant intersections.
- NSR = No Significant Result
- * Downhole intersections contained in this announcement in the vertical drill holes reported, represent true widths of the assayed mineralised intersections contained in Table 1.
- * Downhole intersections contained in the announcement in drill holes at ~60-degree dip represent approximately 87% true width of the assayed mineralised intersections contained in Table 1.

About QMines

QMines Limited (**ASX:QML**) is a Queensland based copper and gold exploration and development company. **QMines vision is to become Australia's first zero carbon copper and gold developer**. The Company owns 100% of four advanced projects covering a total area of 1,096km². The Company's flagship project, Mt Chalmers, is located 17km North East of Rockhampton.

Mt Chalmers is a high-grade historic mine that produced 1.2Mt @ 2.0% Cu, 3.6g/t Au and 19g/t Ag between 1898-1982. Mt Chalmers has a Measured, Indicated and Inferred Resource (JORC 2012) of 5.8Mt @ 1.7% CuEq for 101,000t CuEq¹.

QMines' objective is to grow its Resource base, consolidate assets in the region and assess commercialisation options. The Company has commenced an aggressive exploration program (+30,000m) providing shareholders with significant leverage to a growing Resource and exploration success.

Projects & Ownership

Mt Chalmers (100%) Silverwood (100%) Warroo (100%) Herries Range (100%)

QMines Limited

ACN 643 212 104

Directors & Management

ANDREW SPARKE Executive Chairman

ELISSA HANSEN (Independent) Non-Executive Director & Company Secretary

PETER CARISTO (Independent) Non-Executive Director (Technical)

JAMES ANDERSON General Manager Operations

GLENN WHALAN

Exploration Geologist (Competent Person – Exploration)

Shares on Issue

113,672,748

Unlisted Options

4,200,000 (\$0.375 strike, 3 year term)

Compliance Statement

With reference to previously reported Exploration results and mineral resources, the Company confirms that it is not aware of any new information or data that materially affects the information included in the original market announcement and, in the case of estimates of Mineral Resources or Ore Reserves that all material assumptions and technical parameters underpinning the estimates in the relevant market announcement continue to apply and have not materially changed. The company confirms that the form and context in which the Competent Person's findings are presented have not been materially modified from the original market announcement.

This announcement has been approved and authorised by the Board of QMines Limited.

QMines Limited (ASX:QML)

Contact

Registered Address: Suite J, 34 Suakin Drive, Mosman NSW 2088 Postal Address: PO BOX 36, Mosman NSW 2088 Website: www.qmines.com.au

Telephone: +61 (2) 8915 6241 Peter Nesveda, Investor Relations Andrew Sparke, Executive Chairman

Email: info@qmines.com.au Email: peter@qmines.com.au Email: andrew@qmines.com.au



JORC Code, 2012 Edition – Table 1 Mt Chalmers Mineral Resources

Section 1 Sampling Techniques and Data

(Criteria in this section apply to all succeeding sections.)

Criteria	JORC Code explanation	Commentary
Sampling techniques	 Nature and quality of sampling (e.g. cut channels, random chips, or specific specialised industry standard measurement tools appropriate to the minerals under investigation, such as down hole gamma sondes, or handheld XRF instruments, etc). These examples should not be taken as limiting the broad meaning of sampling. Include reference to measures taken to ensure sample representivity and the appropriate calibration of any measurement tools or systems used. Aspects of the determination of mineralisation that are Material to the Public Report. In cases where 'industry standard' work has been done this would be relatively simple (e.g. 'reverse circulation drilling was used to obtain 1 m samples from which 3 kg was pulverised to produce a 30 g charge for fire assay'). In other cases, more explanation may be required, such as where there is coarse gold that has inherent sampling problems. Unusual commodities or mineralisation types (e.g. submarine nodules) may warrant disclosure of detailed information. 	 QMINES continued drilling operations at Mt Chalmers, drilling 9 reverse circulation percussion (RC) holes for 1,711 metres. RC samples were collected at 1m intervals from an on-rig cyclone cone splitter with 2-3kg, or approximately 10% of the split sample saved in calico bags with the exception of duplicate samples with each being 1-2kg, or approximately 5% of the total sample. During the course of drilling, to avoid contamination, four individual calicos were placed in polyweave bags and sealed for delivery to the assay lab. Samples were sent by road to ALS Laboratories in Brisbane, crushed, pulverised and riffle split delivering 200g pulp for base metal and precious metal assay.
Drilling techniques	• Drill type (e.g. core, reverse circulation, open-hole hammer, rotary air blast, auger, Bangka, sonic, etc) and details (e.g. core diameter, triple or standard	 RC drilling was completed by the company's KWLRC350 rig with booster and auxiliary compressor and using 5m, 102mm diameter RC rods and a 143mm percussion face



Criteria	JORC Code explanation	Commentary
	tube, depth of diamond tails, face-sampling bit or other type, whether core is oriented and if so, by what method, etc).	sampling hammer.
Drill sample recovery	 Method of recording and assessing core and chip sample recoveries and results assessed. Measures taken to maximise sample recovery and ensure representative nature of the samples. Whether a relationship exists between sample recovery and grade and whether sample bias may have occurred due to preferential loss/gain of fine/coarse material. 	trays and logged.
Logging	 Whether core and chip samples have been geologically and geotechnically logged to a level of detail to support appropriate Mineral Resource estimation, mining studies and metallurgical studies. Whether logging is qualitative or quantitative in nature. Core (or costean, channel, etc) photography. The total length and percentage of the relevant intersections logged. 	 All drilling was competently logged by Company geologists with all logging data digitised electronically into a Panasonic Toughbook. Logging codes were established prior to commencement of drilling operations by H & S Consultants and are a mixture of quantitative and qualitative data. Geological information consists of lithology descriptions, alteration, mineralisation, veining, weathering etc. All data is available in a digital format. All chip trays have been digitally photographed and stored in the Company NAS drive.
Sub-sampling techniques and sample preparation	 If core, whether cut or sawn and whether quarter, half or all core taken. If non-core, whether riffled, tube sampled, rotary split, etc and whether sampled wet or dry. For all sample types, the nature, quality and appropriateness of the sample preparation technique. 	 RC samples were collected from a cyclone with a cone splitter delivering 10% representative sampling per linear metre drilled. Duplicate samples were collected every 25 m and 75 m drilled in the drilling sequence with duplicate samples being a 50-50% split sample from the same cone splitter. ALS Laboratories dry the samples prior to crushing and



Criteria	JORC Code explanation	Commentary
	 Quality control procedures adopted for all sub- sampling stages to maximise representivity of samples. Measures taken to ensure that the sampling is representative of the in-situ material collected, including for instance results for field duplicate/second-half sampling. Whether sample sizes are appropriate to the grain size of the material being sampled. 	pulverising. All sample material from each RC sample submission is crushed and pulverized to a nominal 90% passing 75 μ m giving a 200 g representative sample from which a sub-sample of 30 g is taken for base metal analysis and a 50 g charge for gold.
Quality of assay data and laboratory tests	 The nature, quality and appropriateness of the assaying and laboratory procedures used and whether the technique is considered partial or total. For geophysical tools, spectrometers, handheld XRF instruments, etc, the parameters used in determining the analysis including instrument make and model, reading times, calibrations factors applied and their derivation, etc. Nature of quality control procedures adopted (e.g. standards, blanks, duplicates, external laboratory checks) and whether acceptable levels of accuracy (i.e. lack of bias) and precision have been established. 	 in Brisbane. Ag, As, Ba, Cu, Pb, S and Zn were determined by ALS (ME-ICP61) by ICP-AES on a four-acid digest. Au was determined using ALS method AA25 (fire assay with AAS on a 30g pulp). Sample preparation and base metal analysis was undertaken in Brisbane and Fire Assay undertaken by ALS in Townsville. The Company submits batches to ALS from drill programs as they come to hand. Reporting on QAQC



Criteria	JORC Code explanation	Commentary
		 within 3 standard deviations of certified values a success rate of 95.1% was achieved. Blank samples of barren gravel are inserted at 33m intervals. Internal laboratory QAQC reports are delivered by ALS with certification of assay method used and certified assay results. These results are delivered to the principal geologist, database manager and the Company
Verification of sampling and assaying	 The verification of significant intersections by either independent or alternative company personnel. The use of twinned holes. Documentation of primary data, data entry procedures, data verification, data storage (physical and electronic) protocols. Discuss any adjustment to assay data. 	data has been undertaken by the company database manager, Lisa Orr of Orr and Associates. The drill hole
Location of data points	 Accuracy and quality of surveys used to locate drill holes (collar and down-hole surveys), trenches, mine workings and other locations used in Mineral Resource estimation. Specification of the grid system used. Quality and adequacy of topographic control. 	 QMines has implemented a complete conversion by local mine surveyors of all historical drill collar surveys and local gridding utilised by previous explorers. The local work has been validated by MINECOMP Surveying. Conversion has been from local grids to GDA 94 MGA Zone 56. All drill hole collars listed in this release were picked up by hand held GPS with accuracy of +/-3m and these will be later picked up by and validated by the site surveyors. The Company has flown a Digital Terrain Model (DTM) using drone survey technology. The quality and accuracy of the DTM has been validated and processed independently of the data capture by MINECOP Surveying.
Data spacing and distribution	 Data spacing for reporting of Exploration Results. Whether the data spacing and distribution is sufficient to establish the degree of geological and grade continuity appropriate for the Mineral 	 The drill programs have been designed to validate historical drill hole data, expand the resource envelope and make new discoveries. Line and drill hole spacing is not applicable



Criteria	JORC Code explanation	Commentary
	Resource and Ore Reserve estimation procedure(s) and classifications applied.Whether sample compositing has been applied.	No composite sampling has been applied
Orientation of data in relation to geological structure	 Whether the orientation of sampling achieves unbiased sampling of possible structures and the extent to which this is known, considering the deposit type. If the relationship between the drilling orientation and the orientation of key mineralised structures is considered to have introduced a sampling bias, this should be assessed and reported if material. 	 vertical to give an optimal intersection angle with mineralisation. Angled holes from the current program have been oriented to reach otherwise inaccessible targets.
Sample security	• The measures taken to ensure sample security.	 Samples were collected directly from the cone splitter into individual numbered calico sample bags, then 4 calico bags are inserted into polyweave bags, sealed and tied. Polyweave bags were numbered in sequence and placed in large bulka bags. The bulka bags were then delivered by Company staff to a commercial freight depot in Rockhampton and shipped directly to the ALS Laboratory in Brisbane overnight.
Audits or reviews	• The results of any audits or reviews of sampling techniques and data.	 Sampling techniques were established by the Company geologist. Results were reviewed and validated by the Company database geology manager. Exploration results are not audited independently



Section 2 Reporting of Exploration Results

(Criteria listed in the preceding section also apply to this section.)

Criteria	JORC Code explanation	Commentary
Mineral tenement and land tenure status	 Type, reference name/number, location and ownership including agreements or material issues with third parties such as joint ventures, partnerships, overriding royalties, native title interests, historical sites, wilderness or national park and environmental settings. The security of the tenure held at the time of reporting along with any known impediments to obtaining a licence to operate in the area. 	Gold Pty Ltd and Rocky Copper Pty Ltd, through which the Company has a 100% beneficial interest in the Mt Chalmers Project. The Mt Chalmers Project is held in EPM 25935 and EPM 27428 located 25 kilometres east of the City of Rockhampton in coastal central Queensland, Australia. The project covers an area of historic gold and copper mining, which comprises an area of 198 km2.



Criteria	JORC Code explanation	Commentary
Exploration done by other parties	 Acknowledgment and appraisal of exploration by other parties. 	 INAL, CEC and Geopeko were generally recognized as highly competent exploration companies that used appropriate techniques for the time. Written logs and hardcopy sections of their work are considered good. Federation was a small explorer that was entirely focussed on defining the Mt Chalmers resource. They used a very competent geologist, Alex Taube, for the drilling program. Alex Taube is widely respected for his knowledge about VHMS deposits in North Queensland
Geology	 Deposit type, geological setting and style of mineralisation. 	 The Mt Chalmers mineralization is situated in the early Permian Berserker Beds, which occur in the fault-bounded Berserker Graben, a structure 120 km long and up to 15 km wide. The graben is juxtaposed along its eastern margin with the Tungamull Fault and in the west, with the Parkhurst Fault. The Berserker Beds consist mainly of acid to intermediate volcanics, tuffaceous sandstone and mudstone (Kirkegaard and Murray 1970). The strata are generally flat lying, but locally folded. Most common are rhyolitic and andesitic lavas, ignimbrites or ash flow tuffs with numerous breccia zones. Rocks of the Berserker Beds are weakly metamorphosed and, for the most part, have not been subjected to major tectonic disturbance, except for normal faults that are interpreted to have developed during and after basin formation. Late Permian to early Triassic gabbroic and dioritic intrusions occur parallel to the Parkhurst Fault. Smaller dolerite sills and dykes are common throughout the region and the Berserker Beds. Researchers have shown that the Mt Chalmers mineralization is a well-preserved, volcanic-hosted massive-



Criteria	JORC Code explanation	Commentary
		 sulphide ("VHMS - Kuroko style") mineralized system containing zinc, copper, lead, gold and silver. Mineral deposits of this type are syngenetic and formed contemporaneously on, or in close proximity to, the sea floor during the deposition of the host-rock units deposited from hydrothermal fumaroles, direct chemical sediments or replacements (massive sulphides), together with disseminated and stringer zones within these host rocks. The oldest rocks in the area, the 'footwall sequence' of pyritic tuffs, are seen only in the Mt Chalmers open pit and in drill holes away from the mine. The rock is usually a light coloured eutaxitic tuff with coarse fragments, mainly of chert, porphyritic volcanics and chloritic fiamme (fiamme are aligned, "flame-like" lenses found in welded ignimbrite and other pyroclastic rocks and indicate subaerial deposition. Eutaxitic texture, the layered or banded texture in this unit, is commonly caused by the compaction and flattening of glass shards and pumice fragments around undeformed crystals). The alteration (silicification, sericitization and pyritization) of this basal unit becomes more intense close to mineralization. The 'mineralized sequence' overlying the 'footwall sequence' consists mainly of tuffs, siltstones and shales and contains stratiform massive sulphide mineralization and associated exhalites: thin barite beds, chert and occasionally jasper, hematitic shale and thin layers of bedded disseminated sulphides. Dolomite has been recorded in the mineralized sequence close to massive sulphides. This sequence represents a hiatus in volcanic activity and a period of water-lain deposition.



Criteria	JORC Code explanation	Commentary
		 The 'hanging wall sequence' is a complex bedded series of unaltered crystal and lithic rhyolitic tuffs and sediments with breccia zones and occasional chert and jasper. A mainly conformable body of andesite, ranging from 10 m to 250 m thick, intrudes the sequence; it usually occurs just above the 'mineralized sequence'. A quartz-feldspar porphyry body intrudes the volcanic sequence and in places intrudes the andesite. The rocks in the mine area are gently dipping, about 200 to the north in the Main Lode mine area and similarly dipping south at the West Lode: the predominant structure is a broad syncline trending north-north-west. Slaty cleavage is strongly developed in some of the rocks, notably in sediments and along fold axes. Such cleavage is prominent in areas close to the mineralization. Doming of the rocks close to the mineralization has been interpreted by detailed work in the open cut to be largely due to localized horst block-faulting (Taube 1990), but the doming might also be a primary feature in part. Steep dips are localized and usually the result of block faulting. The Main Lode outcrop and West Lode outcrop are variably silicified rocks which, by one interpretation, may have been pushed up through overlying rocks in the manner of a Mont Pelée spine (Taube 1990), but in any case, form a dome of rhyolite / high level intrusions of the Ellrott Rhyolite. The surrounding mineralized horizon is draped upon the flanks of domal structures.
Drill hole Information	 A summary of all information material to the understanding of the exploration results including a tabulation of the following information for all Material drill holes: 	• Exploration Results are reported in the body of the relevant announcements in Table 1



Criteria	JORC Code explanation	Commentary
	 easting and northing of the drill hole collar elevation or RL (Reduced Level – elevation above sea level in metres) of the drill hole collar dip and azimuth of the hole down hole length and interception depth hole length. If the exclusion of this information is justified on the basis that the information is not Material and this exclusion does not detract from the understanding of the report, the Competent Person should clearly explain why this is the case.	
Data aggregation methods	 In reporting Exploration Results, weighting averaging techniques, maximum and/or minimum grade truncations (e.g. cutting of high grades) and cut-off grades are usually Material and should be stated. Where aggregate intercepts incorporate short lengths of high grade results and longer lengths of low grade results, the procedure used for such aggregation should be stated and some typical examples of such aggregations should be shown in detail. The assumptions used for any reporting of metal equivalent values should be clearly stated. 	 In reported exploration results, length weighted averages are used for any non-uniform intersection sample lengths. Length weighted average is (sum product of interval x corresponding interval assay grade), divided by sum of interval lengths and rounded to two decimal points. No top cuts have been considered in reporting of grade results, nor was it deemed necessary for the reporting of significant intersections. No metal equivalent values have been reported. Mt Chalmers VHMS is a polymetallic base and precious metal mineral system, cut off grades used by the Company in calculating mineralized intersections are 2,500 ppm Cu, 0.1 ppm Au and 1 ppm Ag, 0.5% Zn and 0.5% Pb. Metal Rice Assumptions and Recovery data used in calculating the Copper Equivalent has been reported to the market in December 2021 and is contained in the Mt Chalmers Resource Upgrade Report and can be seen on the Company Website https://wcsecure.weblink.com.au/pdf/QML/02460632.pdf
Relationship between	• These relationships are particularly important in the	• At Mt Chalmers, the drilling has generally intersected the mineralization at high angles.



Criteria	JORC Code explanation	Commentary
mineralisatio n widths and intercept lengths	 reporting of Exploration Results. If the geometry of the mineralisation with respect to the drill hole angle is known, its nature should be reported. If it is not known and only the down hole lengths are reported, there should be a clear statement to this effect (e.g. 'down hole length, true width not known'). 	 The majority of holes drilled at Mt Chalmers Copper Project are vertical in nature. Holes drilled on other dips are reported in the Significant Intercepts table. True widths in e.g. 60-degree dipping holes are not reported. True width at 60 degrees is approximately 87% of the down hole intersection.
Diagrams	• Appropriate maps and sections (with scales) and tabulations of intercepts should be included for any significant discovery being reported These should include, but not be limited to a plan view of drill hole collar locations and appropriate sectional views.	 Maps, sections, mineralized intersections, plans and drill collar locations are included in the body of the relevant announcement.
Balanced reporting	• Where comprehensive reporting of all Exploration Results is not practicable, representative reporting of both low and high grades and/or widths should be practiced to avoid misleading reporting of Exploration Results.	Table 1 in the body of the announcement
Other substantive exploration data	 Other exploration data, if meaningful and material, should be reported including (but not limited to): geological observations; geophysical survey results; geochemical survey results; bulk samples – size and method of treatment; metallurgical test results; bulk density, groundwater, geotechnical and rock characteristics; potential deleterious or contaminating substances. 	 CEC and Geopeko completed some brownfields exploration to assist with defining the resource including Induced Polarization surveys and Sirotem (electromagnetic method) surveys. Federation concentrated on defining the resource estimates. No other exploration data is considered meaningful at this stage. In 2021 QMines digitized the results of soil geochemical grids obtained from the Geological Survey of Queensland consisting of 19,000 samples collected by various workers for its use in ongoing target generation. INAL completed greenfields exploration in the 1960's and



Criteria	JORC Code explanation	Commentary
		1970's. Exploration included geological mapping, soil and rock chip sampling, costeaning and rotary percussion drilling
Further work	 The nature and scale of planned further work (e.g. tests for lateral extensions or depth extensions or large-scale step-out drilling). Diagrams clearly highlighting the areas of possible extensions, including the main geological interpretations and future drilling areas, provided this information is not commercially sensitive. 	• Infill and resource expansion drilling is being undertaken to upgrade and potentially expand the current resource estimates.

