



#### DISCLAIMER

The information contained in this presentation has been prepared by Magnetic Resources NL (MAU). This presentation is not an offer, invitation, solicitation or other recommendation with respect to the subscription for, purchase or sale of any securities in MAU. This presentation has been made available for information purposes only and does not constitute a prospectus, short form prospectus, profile statement or offer information statement. This presentation is not subject to the disclosure requirements affecting disclosure documents under Chapter 6D of the Corporations Act.

This presentation may contain certain forward-looking statements and projections regarding estimated, resources and reserves; planned production and operating costs profiles; planned capital requirements; and planned strategies and corporate objectives. Such forward looking statements/projections are estimates for discussion purposes only and should not be relied upon. They are not guarantee of future performance and involve known and unknown risks, uncertainties and other factors many of which are beyond the control of Magnetic Resources NL. The forward-looking statements/projections are inherently uncertain and may therefore differ materially from results ultimately achieved.

Magnetic Resources NL does not make any representations and provides no warranties concerning the accuracy of the projections and disclaims any obligation to update or revise any forward-looking statements/projects based on new information, future events or otherwise except to the extent required by applicable laws. While the information contained in this presentation has been prepared in good faith, neither MAU or any of its directors, officers, agents, employees or advisors give any representation or warranty, express or implied, as to the fairness, accuracy, completeness or correctness of the information, opinions and conclusions contained in this presentation. Accordingly, to the maximum extent permitted by law, none of MAU, its directors, employees or agents, advisers, nor any other person accepts any liability whether direct or indirect, express or limited, contractual, tortuous, statutory or otherwise, in respect of, the accuracy or completeness of the information or for any of the opinions contained in this presentation or for any errors, omissions or misstatements or for any loss, howsoever arising, from the use of this presentation.

#### **COMPETENT PERSON'S STATEMENT**

Information in this report that relates to Exploration is based on information reviewed or compiled by George Sakalidis BSc (Hons) who is a member of the Australasian Institute of Mining and Metallurgy. George Sakalidis is a director of Magnetic Resources NL.

He has sufficient experience which is relevant to the style of mineralisation and type of deposit under consideration and to the activity which he is undertaking to qualify as a Competent Person as defined in the 2012 edition of the 'Australasian Code for Reporting of Exploration Results, Mineral Resources and Ore Reserves'. George Sakalidis consents to the inclusion of this information in the form and context in which it appears in this report.

#### **ASX LISTING RULE 5.23**

The company has reported information contained in prior ASX announcements and has cross referenced these announcements. The Company confirms that is not aware of any information or assumptions since the announcements were made that would likely materially change the content of these announcements.

This announcement references prior ASX announcements dated 24/10/2022, 29/09/2022, 27/09/2022, 15/08/2022, 20/07/2022, 27/06/2022, 30/05/2022, 11/05/2022, 12/04 2022, 21/02/2022, 10/01/2022, 29/11/2021, 17/11/2021, 22/10/2021, 14/09/2021, 16/08/2021 08/07/2021, 23/06/2021, 3/06/2021, 29/04/2021 19/04/2021 15/02/2021 12/02/2021, 8/02 2021, 11/01/2021, 01/12/2020, 16/11/2020, 02/11/2020, 27/10/2020, 18/09/2020, 3/08/2020, 29/06/2020, 18/05/2020, 5/05/2020, 9/03/2020, 27/02/2020, 20/02/2020, 23/1/2020, 17/1/2020, 28/11/2019

This presentation has been authorised for release by George Sakalidis

## Why invest in Magnetic?



# Strategic location

Exceptional shallow gold discoveries...

... with upside at depth

Additional Ni-Cu-PGEs potential

Strategic review

- Prime, 100% owned tenements in the heart of Laverton and Leonora goldfields, Western Australia
- Established infrastructure with numerous processing facilities within trucking distance
- Continuous, 2km deposit discovered at surface, shallow dipping at HN9
- Exciting thick intersections including 25m @ 4.4 g/t from surface at Lady Julie Central
- Thick intersections at Lady Julie North 4, 40m at 1.8g/t from 60m, open down dip and to the SE.
- Maiden Combined Resource (Indicated and Inferred) announced 27/06/2022 13.1Mt @1.22g/t totaling 511,000oz at 0.5g/t cutoff. In addition, there is an Exploration Target of 2.6Mt to 3.5Mt @ 0.94g/t to 1.2g/t for 109,000oz Au to 135,000 Au at 0.5g/t cutoff. Depth of drilling averages only 71m on all projects and seismic indicates large depth potential across numerous major thrust zones.
- 4 projects, across 320sq km of ground, 90-150km from the Chalice Gold Mine's Julimar discovery
- Benjabbering Project has a 25km long sinuous aeromagnetic pattern of similar trend to Julimar
- Jefferies appointed to review strategic options to maximise shareholder value
- Blur Cap Mining appointed to advance early works including approvals and update economics.
- Potential to accelerate stand-alone projects through partnerships or other ownership outcomes

## **Corporate Overview**



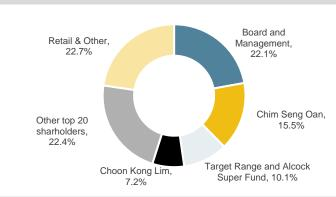
### **Capitalisation Summary**

ASX Code	MAU
Share price (as at 11-Nov)	\$0.76
Shares outstanding	228.6m
Party paid shares @ \$0.20	20.4m
Options	4.9m
Market capitalisation	\$173.7m
Cash (as at 30-Sep)	\$5.4m
Enterprise value	\$168.3m

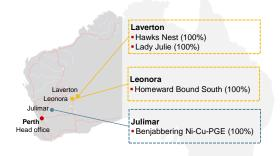
#### Share Price - Last 2 Years



#### **Top Shareholders**



#### **Location of Key Projects**



## Magnetic's Unique Approach to Exploration



### A successful track record of discovery using ground magnetics soil geochemistry and shallow seismic methods



**George Sakalidis**Founder and Managing Director

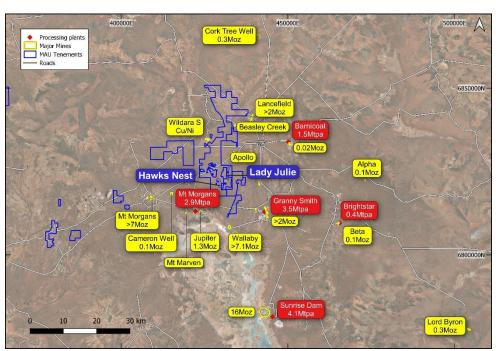
- Founding director and shareholder of the Company
- Exploration geophysicist with over 30 years' industry experience
- Has been involved in several significant mineral discoveries, including the Three Rivers and Rose gold deposits, the Dongara Mineral Sands Deposits and the Boonanarring-Gingin South-Helene Mineral Sands Deposits in Western Australia

- Hawks Nest Tenement granted
- RC drilling at HN3-7
- Soil sampling program indicates a highly significant goldin-soil anomaly over a 3km x 400m area
- Hawks Nest drilling outlines a near surface shallow dipping deposit over 2.5km x 200m
- Lady Julie & Homeward Bound tenements acquired
- Lady Julie drilling 41m at 2.6g/t from 32m. Seismic program outlines 8 extensive 6km NS thrust zones
- Lady Julie 4 tenements acquired, with drilling quickly delivering thick intersections including 28m at 2g/t
- 7,500m Lady Julie RC drilling program commenced, targeting mineralisation to 300m
- Maiden Combined Resource announced

### **Asset Overview**



### Gold exploration in a world class gold belt



#### **Our Assets**

- The company has 261km2 of prospective exploration tenements in the Laverton region and 213km2 in the Leonora Region
- Our 100% owned tenements are within 10-15km of operating gold mines of Dacian and Goldfields and many nearby processing plants.

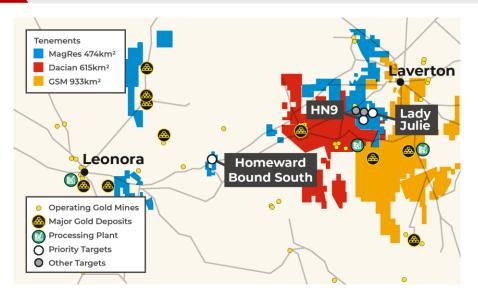
#### **Developments**

- Magnetic Resources have focused on key strengths utilising ground magnetics soil geochemistry and shallow seismic to discover and secure our projects
- A 2D shallow seismic survey and a passive seismic survey over a 30km² area has revealed 8 thrusts that come near surface that trend NS and are 6km in length. These thrusts appear to control mineralised areas including HN9 and Lady Julie and other potential areas are being investigated along the remaining thrusts areas
- Extensive shallow exploration at HN5, HN6, HN9 and Lady Julie -1723 RC holes for 123,026m averaging only 72m presenting tremendous upside at depth
- Maiden Combined Resources of 13.1Mt @ 1.22g/t Au totaling 511,000oz of gold at 0.5g/t cutoff with further upside expected from deeper drilling to + 200m depth in mid 2022 including E and SE extensions to Lady Julie North 4 deposit..

## Prolific Gold Producing Region



### Significant land holding in the world-class Laverton gold region



#### Location

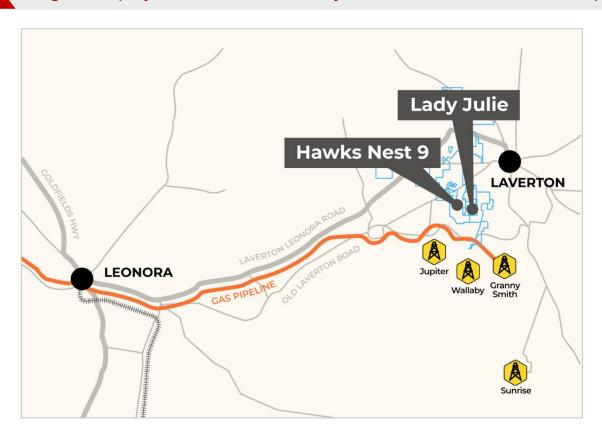
- The Leonora-Laverton district is well endowed with large world-class gold deposits having over 40Moz (mined plus resources), second to the Kalgoorlie region in WA
- A number of very large deposits are present including:
  - Wallaby (>7.1Moz mined plus resource)
  - Sunrise Dam (>16Moz mined)
  - Granny Smith (>2Moz mined)
  - Gwalia (7.3Moz mined plus resource)
  - Westralia (2.4Moz mined plus resource)
  - Jupiter (1.3Moz mined resource)
- Magnetic's Hawks Nest tenements are only 15km north of the Wallaby deposit, 35km north of the Sunrise Dam deposit and 10km NE of the Jupiter deposit

  multiple mills provide potential for toll treatment and M&A interest
- The objective of Magnetic Resources' gold exploration program is to identify large economic gold deposits of 1Moz or greater – using the interpretation of known geology, drilling, aeromagnetics, geochemistry of the region. Magnetics priority projects are Hawks Nest 9 (HN9) Lady Julie and Homeward Bound South.

## **Existing Infrastructure**



### Magnetic's projects are all close to key infrastructure and services required for exploration



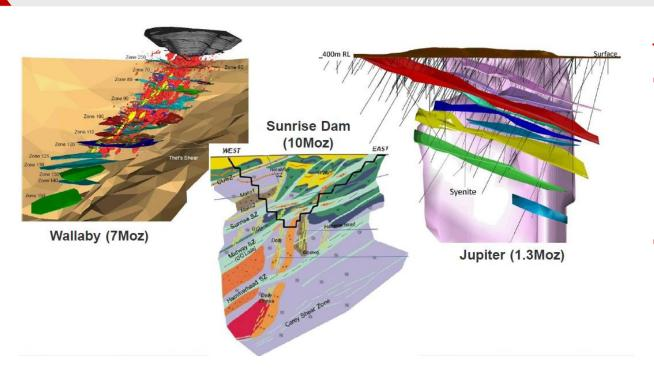
### **Supporting Infrastructure**

- All projects can be accessed from Leonora via the sealed Laverton to Leonora Highway and via regular commercial flights from Perth to Laverton and Leonora
- The Laverton area is well traversed by major sealed roads and a gas pipeline

## Regional Deposits – Schematic Cross Sections



### All Major gold deposits at Laverton have intrusions and stacked lodes



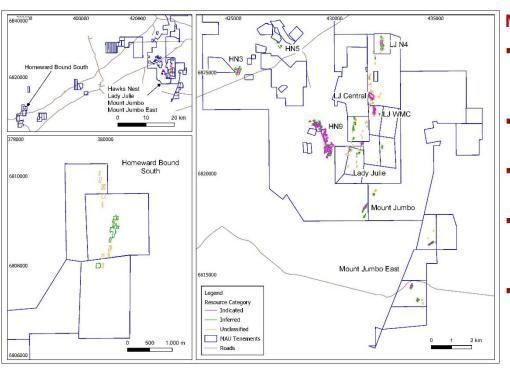
#### **Typical Laverton Characteristics**

- Deep seated intrusions some of which come to surface. Wallaby and Jupiter deposits have syenite intrusions that come close to surface. Sunrise has deeper intrusions that do not get to surface and are similar to our deposits
- Shallow-dipping stacked gold lodes or shear zones that continue at depth. Magnetic's HN9 and Lady Julie deposits are similar and have up to four stacked porphyry lodes

### Laverton and Homeward Bound Maiden Resources



Magnetic has recently announced its Maiden Resource 13.1Mt @1.22g/t Au for 511,000 oz at 0.5g/t cut-off



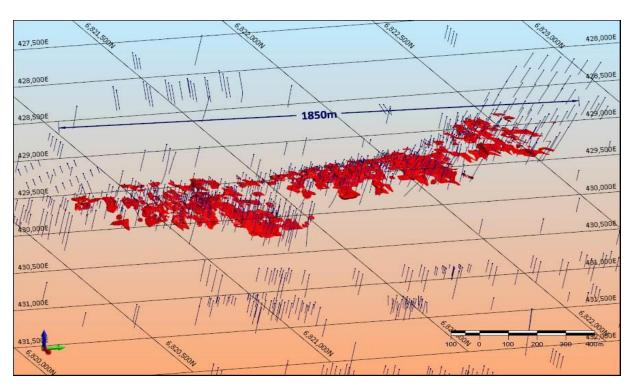
#### Maiden Resource

- Maiden Combined (Indicated and Inferred) Mineral Resources estimate: 13.1Mt @ 1.22g/t Au totaling 511,000oz of gold at 0.5g/t cut-off
- Shallow with 49% of the resources within 50m of surface and 87% within 100m of surface
- 87% of the contained gold is constrained using a gold price of AUD\$2,600/oz
- Exploration target of 2.6Mt to 3.6Mt @ 0.94g/t to1.2g/t Au for 109,000oz to 135,000oz Au at a 0.5g/t cut-off.
- Low discovery cost of \$24/ounce for all resources

## Hawks Nest 9 - Resource Perspective Map Looking West



HN9 Resource (Indicated and Inferred) 3.2Mt at 1.28g/t for 130,000oz within a 2km x 200m zone



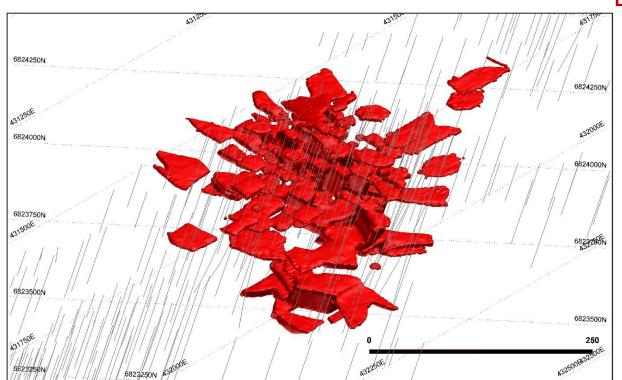
#### **HN9 Gold Resource**

- The HN9 (Indicated and Inferred) Resource of 3.2 Mt at 1.28 g/t for 130,000 oz is contained within three main zones within a 2km x 200m wide area and is largely within the Indicated Category (63%).
- Widespread surface and shallow east dipping and NE plunging NE trending thickened zone still open to the NE.
- Number of intersections start from surface including:
  - 12m at 1.5g/t from surface in MHNRC153
  - 8m at 2.5g/t from surface in MHNRC270
  - 7m at 4.8g/t from 11m in MHNRC456

## Lady Julie Central Resource Perspective Map looking west



Lady Julie Central Resource (Indicated and Inferred) 31.6Mt at 1.48g/t for 75,000oz within a 400m x 200m zone



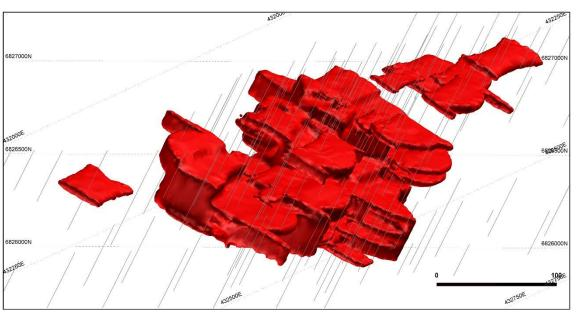
### **Lady Julie Central Gold Resource**

- The Lady Julie Central (Indicated and Inferred) Resource of 1.6 Mt at 1.48 g/t for 75,000 oz is 400m by 200m in area and is often 20-50m thick and is predominately an Indicated Category (90%).
- There is a significant Exploration Target 1.6Mt to 2.2Mt at 0.9g/t to 1.2g/t Au for 67,000oz to 83,000oz starting at the north side of Lady Julie Central Resource extending within 1km.
- There are some thicker intersections including a number of intersections that start from surface.
  - 25m at 4.4g/t from 0m in MLJRC348
  - 22m at 4.1g/t from 0m in MLJRC457
  - 40m at 1.5g/t from 0m in MLJRC482
  - 20m at 3.6g/t from0m in MLJRC545
  - 30m at 2.65 from 6m in MLJRC453
  - 39m at 1.6g/t from 7m in MLJRC295

## Lady Julie North 4 – Resource



Lady Julie North 4 Resource (Indicated and Inferred) 3.1Mt at 1.17g/t for 116,000oz within an 800 x 150m area



### **Lady Julie North 4 Gold Resource**

- The Lady Julie 4 (Indicated and Inferred) Resource of 2.7 Mt at 1.27 g/t for 109,000 oz covers an 850m x150m area and is open down dip and to the E and SSE, which augers well for the potential size.
- This deposit is expanding in size and new intersections have expanded the size by 200m to the north. Also, new surface intersections just south of the centre have expanded the width to greater than 150m EW. A thicker intersection of 32m at 1.7g/t from 144m is outside the current resource. A further programme of 15 RC holes for 2,580m with most of these holes aiming to enlarge the resource to the N and to the E and at depth..
- Lady Julie North 4 there are multiple thick and highgrade intersections, which includes:
  - 40m at 1.8g/t from 60m in MLJRC442
  - 28m at 2.1g/t from 36m in MLJRC439
  - 28m at 2.0g/t from 112m in MLJRC517
  - 20m at 1.7g/t from 48m in MLJRC641
  - 56m at 2.2g/t from 96m in MLJRC632
  - 32m at 1.7g/t from 144m in MLJRC629

## Laverton Project – Early works



HN9-Lady Julie Deposits early work programmes have begun with all approvals expected by September 2023, Blue Cap Mining are helping with all key approvals and to confirm the economic viability of the Laverton Projects

#### **Study Status**

- Flora contract awarded focusing on the Lady Julie deposits and potential access route for ore haulage. Work to start in early November 2022
- Fauna quote received for a broad regional assessment
- Hydrology contract awarded for a broad regional assessment of surface water. Work commencing late October 2022
- Groundwater awaiting quote
- Soil awaiting final quote
- DTM (digital terrain model) quote being finalized. Five areas encompassing the best economic potential are subject to detailed survey.
- Optimisation quote received, work to commence on completion of resource review and drilling at Lady Julie North 4 which is open at depth and to the east
- Native Title pending further discussions
- Heritage Survey pending further discussions

#### **Metallurgical testing**

- Metallurgical testing of Lady Julie Central ore and Lady Julie 4 ore (oxide/trans/fresh) to commence shortly
- Ore/waste characterization samples collected and metallurgical testing to commence shortly

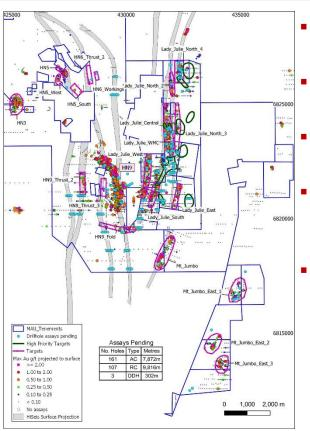
#### Resource review

 A review of key resources has commenced. BCM will expand on previous work to ensure the data The Lady Julie 4 (Indicated and Inferred) Resource of 2.7 Mt at 1.27 g/t for 109,000 oz covers an 850m x150m area and is open down dip and to the E and SSE, which augers well for the potential size

## **Laverton Deposits and Nearby Targets**



HN9, HN5, HN6, Lady Julie Central, Lady Julie WMC, Lady Julie 2 & 4, Mt Jumbo East, Mt Jumbo and ten new structural targets

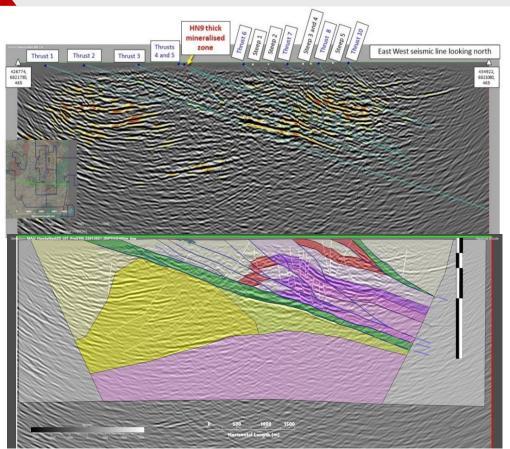


- Many deposits have been outlined within trucking distance to our neighbours nearby processing plants.
- Further drilling completed at Lady Julie North 4 and Mt Jumbo East with results pending.
- Ten large new targets (shown in green) have been located mainly to the northeast and south of Lady Julie Central.
- The best targets interpreted are where NNW and NE-trending structures intersect known and interpreted porphyry intrusions sometimes associated with mafic rocks
- This study opens up over 80% of the prospective land at Lady Julie in areas of cover and an AC drilling programme within these high priority targets has been completed with results pending.

## HN9 - Lady Julie 2D EW Shallow Seismic Results



### EW Seismic HN9 and Lady Julie



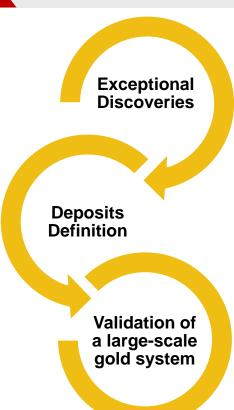
#### Seismic Results

- EW 8km long 2D shallow seismic section interpretation showing major thrusts 1 to 10 thrust packages that come close to surface associated with HN9 (1 to 5) and Lady Julie (6 to 10) and with great depth extents down to 2km
- Individual thrusts correlates with surface mineralisation at HN9 and Lady Julie
- Note the thrust fold repeats of the ultramafic (darker purple) and BIF (red) and steep faults which represent a potential fluid migration pathway and trap within the fold

## Summary of HN9 and Lady Julie Deposits



### Outstanding high grade / shallow intersections indicating highly economic mineralisation



#### Magnetic has found a number of shallow deposits which are mainly within the top 100m

- Maiden Combined Mineral Resources of 13.1Mt @ 1.22g/t Au totaling 511,000oz at a 0.5g/t cutoff.
- These shallow deposits optimize well and have 86% of the contained gold constrained within an open pit optimisation using a gold price of \$2600/oz

#### Shallow intersections will be further tested and defined in 2022

- Within a 1.5km x 6.5km Lady Julie strip ten new large structural targets have been identified
- Extension and down dip drilling at Lady Julie North 4

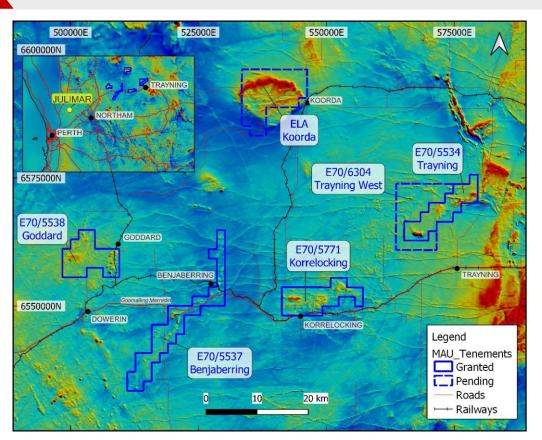
#### Depth drilling will seek to extend discoveries to validate a large-scale gold system

 The 2.5km long HN9 deposit and the adjacent Lady Julie Project will enhance the size of the resource, ultimately forming a large mining centre

## Ni-Cu-PGE Projects and Rare Earth Element Projects east of Julimar



Julimar lookalike areas east of Northam and REE areas further east and an existing iron ore royalty.



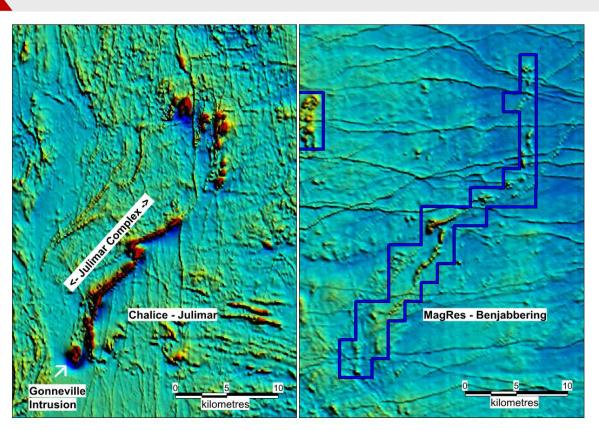
#### **Julimar**

- The Julimar discovery in March 2020 has led to a massive pegging rush covering 30,000 sq. km. The Julimar Intrusive Complex flags the existence of a new and unexplored West Yilgarn Ni-Cu-PGE Province along the western margin of the Archean Yilgarn Craton
- Six tenements 523 sq km start 90km northeast of the Julimar high grade palladium-rich Ni-Cu-PGE sulphides at Julimar, 60km NE of Perth
- Land access has been granted with the main Trayning landowner. Pow has been approved and AC drilling has been completed with very thick high grade REE intersections.

## Ni-Cu- PGE Projects east of Julimar



#### Julimar lookalike areas east of Northam



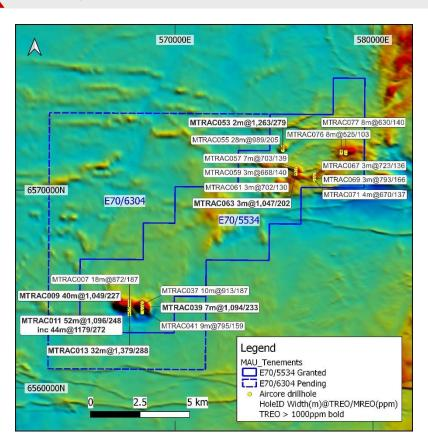
#### **Julimar**

- These projects were selected based on aeromagnetic interpretation after noting the structural setting of the Julimar complex and the Gonneville mineralised discrete magnetic Ni-Cu-PGE body
- The 111sq. km Benjabbering Project has a large 25km long sinuous aeromagnetic pattern that trends in a NE and N direction and is very similar to the Julimar trends and structures. Several thickened zones may represent possible feeder areas for potential Ni-Cu-PGE mineralisation
- Both the Trayning and Korrelocking Projects have a 2km discrete magnetic target prospective for a Gonneville intrusive

## Rare Earth Element Project east of Julimar



### Trayning has thick Rare Earth Element intersections



### **Trayning**

- Initial aircore drilling has intersected significant thicknesses of very anomalous shallow clay-hosted rare earth elements (REE) with thicker intersections of total rare earth oxides (TREO) including:
- 18m at 872ppm TREO from 52m in MTRAC007
- 40m at 1049ppm TREO from 28m in MTRAC009
- 52m at 1096ppm TREO from 12m IN MTRAC011
- 32m at 1379ppm TREO from 28m in MTRAC013
- 28m at 989ppm TREO from 4m in MTRAC055
- REE grades are highest and thickest at the 2km-long EW trending aeromagnetic anomaly in the southwest part of the exploration licence. Wide spaced drilling has been carried out on holes 100m apart with a line spacing of 650m, with REE enrichments and thicknesses remaining open in most directions

### Outlook



## Deep drilling to validate a world class system

Strategic review

## Definition of near surface discoveries

- Maiden Resource Defined. Key
   Resources at HN9, Lady Julie North
   Central and Lady Julie North 4
  - A core focus for the company going forward will now be to complete project studies to define the development and production opportunities that these Resources bring, in parallel to continued exploration and review of strategic opportunities which we continue to pursue with the support of Jefferies

- Review opportunities to maximise shareholder value
  - Partnership or transfer of ownership to third parties with strategic interest in either a standalone project or integration into regional operations
- Appointment of strategic review adviser and global investment bank

## **Jefferies**

- Utilisation of ground magnetics and soil geochemistry across 4 target projects
- Defined 1702 RC hole exploration program
- 120,628m drilling completed to avg. depth 71m
- Seismic testing confirms extensive thrust zones from depth with associated stack lodes / shear zones straddling these.

Define near surface, economic gold mineralisation / JORC resource and targets for deeper drilling program

 Confirming the existence of a large-scale mineralisation gold system at depth (indicative of mineralisation at nearby Sunrise and Granny Smith)

 Maximise shareholder value including assessment of all potential transaction options

