20 June 2023

More strong assays confirm highly promising clay-hosted rare earths discovery in WA

Second batch of assays reveal thick, shallow, high-grade rare earths; Mineralisation defined over 2.3km and remains open; Next drilling program due to commence early July

Highlights

- Latest assays from the Bencubbin Rare Earths Project reveal more thick, high-grade intersections from near surface including:
 - o <u>23m @ 1,862ppm TREO from 12m,</u> including 12m @ 2,405ppm TREO; and
 - o <u>34m @ 1,276ppm TREO from 8m,</u> including 4m @ 2,112ppm TREO
- Mineralisation is hosted in a well-developed clay profile over a rare earth element (REE) enriched granite. Importantly, the results show the mineralisation is consistently high-grade and starts from just 4m depth in places
- Recent results have also returned the highest proportion of high-value magnet rare earth oxides with up to 34% MREO. This includes Neodymium (Nd) and Praseodymium (Pr), Dysprosium (Dy) and Terbium (Tb)
- Mineralisation has already been identified over 2.3km of strike and remains completely open in all directions. Follow-up drilling is planned to commence early next month
- Mineralisation appears to be associated with a distinct 23km-long magnetic anomaly on the margin of the granite, most of which remains untested
- Majors, including Rio Tinto and IGO, are actively exploring for REE in the same area, with IGO's Lake Campion project established specifically to target clay-hosted REEs
- Bencubbin rare earths exploration is being conducted in parallel with Cygnus' extensive lithium exploration program in James Bay, Canada; Separate teams assigned to lithium and rare earths
- At Pontax lithium project, the maiden JORC Resource is set for release in late July/early August; New summer drilling programs are planned for Pontax and the Auclair lithium projects

<u>Cygnus Managing Director David Southam said</u>: "This second batch of strong assays confirms that we have a highly promising rare earths find in WA.

"We have established the presence of the four high-value magnet rare earths, we know the results are high-grade and that the mineralisation is thick and starts just 4m from the surface. We also know that it extends over a 2.3km strike length and remains open in all directions.

"With the maiden lithium Resource at our Pontax project now being finalised, Cygnus has two outstanding avenues for creating value: lithium in James Bay and rare earths in WA.

"We have ongoing exploration in our lithium and rare earths assets, ensuring there will be strong newsflow over coming months".

Cygnus Metals Limited (ASX:CY5) is pleased to announce that a second batch of assays has confirmed the significant rare earths potential of the Bencubbin Project in WA.

In December 2022, Cygnus completed a 34-hole air core program in the north-east of the Bencubbin Project (800km²) to test a distinct magnetic anomaly. The program successfully defined a rare earth element enriched felsic suite with a well-developed clay profile over at least 2.3km of strike. Recently received assays have returned thick, near surface, high grade intersections which include:

- <u>23m @ 1,862ppm TREO from 12m, including 12m @ 2,405ppm TREO</u>
- 34m @ 1,276ppm TREO from 8m, including 4m @ 2,112ppm TREO

These results are in addition to the previously reported assays which include:

- <u>19m @ 1,541ppm TREO from 8m,</u> including 11m @ 1,960ppm TREO and 4m @ 2,356ppm TREO
- <u>25m @ 1,117ppm TREO from 32m,</u> including 9m @ 1,608ppm TREO

Significantly, REE mineralisation demonstrates consistent grades and continuity in a well-developed enriched clay profile, with mineralisation starting from just 4m depth in places. To date, 34 holes have been drilled across the project identifying greater than 1,000ppm TREO over at least 2.3km with mineralisation completely open in all directions. The latest results continue to show that mineralisation appears to exhibit an association with a significant magnetic anomaly in the geophysics, interpreted to be the margin of a granitic body. This anomaly is 23km long with current drilling only covering 2.3km of this feature, highlighting the potential for significant scale REE mineralisation.

The latest results have also delivered the highest magnet rare earth oxide (MREO) proportions to date with up to 34% MREO. MREO is comprised of the high value rare oxides including Neodymium (Nd), Praseodymium (Pr), Dysprosium (Dy) and Terbium (Tb) that are used in magnets for electric motors. The MREO content of clay-hosted REE deposits is often a key value driver, with demand set to continue due to their role in EV production and the use of high-intensity magnets in electric motors and other clean energy applications. Governments of Australia, US, EU, Canada and the UK have listed Rare Earths as critical minerals for their strategic and economic importance in the transition to a renewable energy future and they highlight a need for local sources to secure supply for these elements.

The Bencubbin Project is ideally located due to geology, hydrology and land use. The levels and type of saline weathering of regional scale fertile granites and pegmatites produces an environment which can allow clay-hosted REE deposits to form. The project is also located on freehold farmland with access agreements in place and strong community support and engagement.

As a result, this area is becoming a significant region of clay-hosted REE exploration, with both IGO and Rio Tinto positioning themselves in the region. IGO in particular has a significant ground position, known as the Lake Campion Project, which has been established specifically for clay hosted REE exploration and high value heavy rare earths (HREE).

Follow Up Exploration

Follow-up air core drilling is due to commence in early July to both infill and extend the current known mineralisation. In addition, a regional program of auger drilling is planned to step out significantly along strike testing the 23km long magnetic feature, of which only 2.3km has been tested to date. Geophysics is also being considered as a tool to map out the depth to basement and to target areas of thick clay development.



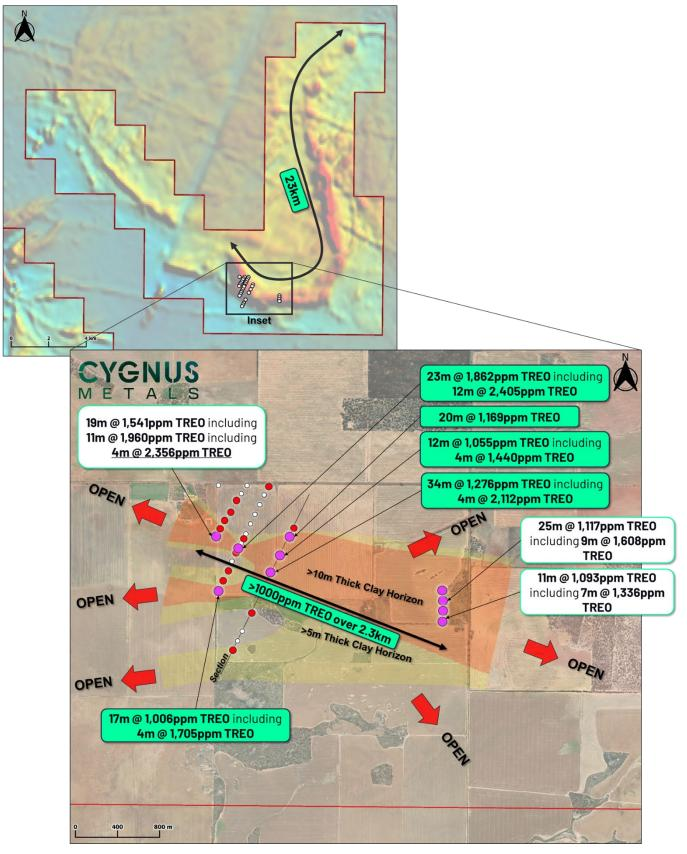


Figure 1: Above – Current limited drill coverage over distInct 23km long magnetic anomaly. Below – Thick (>10m) clay horizon at >1000ppm TREO over 2.3km of strike and open in all directions. For previously released results (white boxes) refer to CY5's ASX announcement dated 7 June 2023.

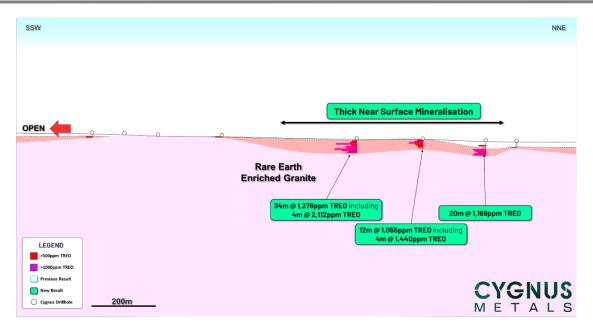


Figure 2: Significant clay profile up to 34m developed over rare earth enriched granite. Mineralisation is high grade and near surface.

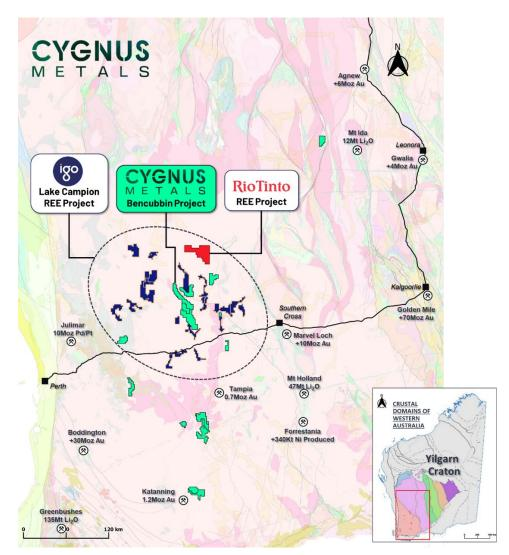


Figure 3: The location of the Bencubbin Project relative to IGO's Lake Campion Project. This area is considered highly prospective for clay-hosted rare earths.

For and on behalf of the Board

David Southam Managing Director T: +61 8 6118 1627 E: info@cygnusmetals.com

Media For further information, please contact:

Paul Armstrong Read Corporate +61 8 9388 1474

About Cygnus Metals

Cygnus Metals Limited (ASX: CY5) is an emerging exploration company focussed on advancing the Pontax Lithium Project (earning up to 70%) and the Auclair Lithium Project in the world class James Bay lithium district in Canada, as well as the Bencubbin Rare Earths Project and Snake Rock Project in Western Australia. The Cygnus Board of Directors and Technical Management team has a proven track record of substantial exploration success and creating wealth for shareholders and all stakeholders in recent years.

Cygnus Metals' tenements range from early-stage exploration areas through to advanced drill-ready targets.

Competent Persons Statements

The information in this announcement that relates to new Exploration Results is based on and fairly represents information and supporting documentation compiled by Mr Duncan Grieve, a Competent Person who is a member of The Australasian Institute of Geoscientists. Mr Grieve is the Chief Geologist and a full-time employee of Cygnus Metals and holds shares in the Company. Mr Grieve has sufficient experience relevant to the style of mineralisation under consideration and to the activity which he is undertaking to qualify as a Competent Person as defined in the 2012 edition of the "Australasian Code for Reporting of Exploration Results, Mineral Resources and Ore Reserves". Mr Grieve consents to the inclusion in this announcement of the matters based on this information in the form and context in which it appears.

The information in this announcement that relates to previously reported Exploration Results has been previously released by Cygnus Metals in its ASX Announcement dated 7 June 2023 and Cygnus Metals confirms that it is not aware of any new information or data that materially affects the information included in the original market announcement and the form and context in which the Competent Person's findings are presented have not been materially modified from the original market announcement.

APPENDIX A – Details of Air Core Drillholes

Coordinates given in GDA94 MGA Zone 50.

Hole ID	East	North	RL	Azimuth	Dip	EOH
WBAC0001	593191	6582259	338	0	-90	9
WBAC0002	593146	6582177	336	0	-90	6
WBAC0003	593103	6582087	333	0	-90	6
WBAC0004	593060	6581994	331	0	-90	3
WBAC0005	593016	6581905	334	0	-90	5
WBAC0006	592971	6581807	337	0	-90	5
WBAC0007	592930	6581721	339	0	-90	7
WBAC0009	592841	6581548	335	0	-90	7
WBAC0010	592802	6581454	337	0	-90	10
WBAC0011	592757	6581366	340	0	-90	11
WBAC0012	592712	6581271	345	0	-90	21
WBAC0013	592903	6581671	337	0	-90	36
WBAC0014	592949	6581763	333	0	-90	14
WBAC0015	592710	6582270	332	0	-90	3
WBAC0016	592981	6582269	329	0	-90	6
WBAC0017	592930	6582191	330	0	-90	3
WBAC0018	592884	6582127	333	0	-90	9
WBAC0019	592827	6582015	339	0	-90	10
WBAC0020	592769	6581938	340	0	-90	10
WBAC0021	592730	6581857	342	0	-90	28
WBAC0023	593429	6581862	335	0	-90	19
WBAC0024	593389	6581777	337	0	-90	45
WBAC0025	593300	6581607	342	0	-90	29
WBAC0026	593206	6581428	343	0	-90	42
WBAC0027	593030	6581057	351	0	-90	4
WBAC0030	592847	6580706	360	0	-90	12

APPENDIX B – Significant intercepts

A cut-off grade of 800ppm TREO was applied and a maximum of 4m of internal dilution was allowed. TREO and MREO are rounded to the nearest whole number and MREO assays are rounded to one decimal place. Significant intersections include all intervals greater than 800ppm TREO.

Hole ID	From	То	Interval	TREO	MREO	Pr ₆ O ₁₁	Nd ₂ O ₃	Tb ₄ O ₇	Dy ₂ O ₃
WBAC0010	4	9	5	874	189	40.8	137.5	1.6	8.7
WBAC0011	8	10	2	815	167	32.5	115.4	2.6	16.9
WBAC0012	4	21	17	1,006	219	49.2	156.0	2.2	12.0
including	8	12	4	1,705	256	113.9	376.7	4.4	23.8
WBAC0013	12	35	23	1,862	489	99.1	362.0	4.5	23.9
including	20	32	12	2,405	649	128.8	482.5	6.0	31.5
WBAC0014	13	14	1	829	150	34.8	107.9	1.3	6.4
WBAC0020	9	10	1	838	180	38.4	127.7	2.0	11.7
WBAC0021	12	16	4	804	189	37.1	139.4	1.9	11.0

Hole ID	From	То	Interval	TREO	MREO	Pr ₆ O ₁₁	Nd ₂ O ₃	Tb ₄ O ₇	Dy ₂ O ₃
WBAC0024	24	44	20	1,169	259	52.0	191.7	2.2	12.6
WBAC0025	4	16	12	1,055	273	53.7	207.0	2.0	9.8
including	8	12	4	1,440	395	80.0	302.1	2.3	10.9
WBAC0026	8	42	34	1,276	294	62.5	216.3	2.4	12.6
including	12	16	4	2,112	642	122.6	500.4	3.4	15.2
&	28	36	8	1,883	392	88.4	279.9	3.7	19.6

 $\mathbf{MREO} = Pr_6O_{11} + Nd_2O_3 + Tb_4O_7 + Dy_2O_3$

 $\textbf{TREO} = La_2O_3 + CeO_2 + Pr_6O_{11} + Nd_2O_3 + Sm_2O_3 + Eu_2O_3 + Gd_2O_3 + Tb_4O_7 + Dy_2O_3 + Ho_2O_3 + Er_2O_3 + Tm_2O_3 + Yb_2O_3 + Y_2O_3 + Lu_2O_3 + Lu_2$

APPENDIX C

Bencubbin AC Drilling- 2012 JORC Table 1

Section 1 Sampling Techniques and Data

Criteria	JORC Code explanation	Commentary
Sampling techniques	Nature and quality of sampling (eg cut channels, random chips, or specific specialised industry standard	 Samples from AC drilling were collected in one metre intervals in a bucket at the rig with a cyclone- mounted cone splitter, and placed on the ground in a pre-cleared area.
	measurement tools appropriate to the minerals under investigation, such as down hole gamma sondes, or handheld XRF instruments, etc). These examples should	 Four metre composites were then collected by spear sampling individual AC samples and loaded into a numbered calico bag.
	not be taken as limiting the broad meaning of sampling.	 QAQC samples consisting of standards inserted into the sample sequence at a rate of 1 in 25.
		• Each AC sample (whether composite or individual split) weighed approximately one to three kilograms.
		• All AC samples were sent to ALS Laboratories in Perth for crushing and pulverising to produce a 25 gram sample charge for analysis by fire assay. Multi-Element Ultra Trace method combining a four-acid digestion with ICP-MS instrumentation, performed with a combination of ICP-AES & ICP-MS.
	Include reference to measures taken to ensure sample	 4m composite sample pulps were then tested for multielement including REE with ICP-AES & ICP-MS at ALS utilising ME-MS61R and bottom of hole samples were tested with a borate fusion followed by ICP-MS utilising ICP-MS81r.
		 Drillholes were logged and sampled by a qualified and experienced Cygnus Gold geologist.
		 Sampling including QAQC was done under Cygnus Metals standard procedures.
	representivity and the appropriate calibration of any measurement tools or systems used.	The laboratory also applied their own internal QAQC protocols.
	Aspects of the determination of mineralisation that are	AC holes were sampled over 1m intervals by cone-splitting.
	Material to the Public Report. In cases where 'industry standard' work has been done	 All samples are pulverised at the lab to 85% passing -75µm to produce a 25g charge for Fire Assay with an ICP-AES finish.
	this would be relatively simple (eg 'reverse circulation	 Bottom of hole samples were assayed for Multielement through a four acid digest and MEMS61.
	drilling was used to obtain 1 m samples from which 3 kg was pulverised to produce a 30 g charge for fire assay'). In	Bottom of hole samples were assayed for REE through Borate fusion and MEMS81R.
	other cases more explanation may be required, such where there is coarse gold that has inherent samplin	 Composite clay/weathered samples were assayed for Multielement through a four acid digest and MEMS61r.
	problems. Unusual commodities or mineralisation types (eg submarine nodules) may warrant disclosure of detailed information.	Samples are analysed by ALS Laboratories in Perth.

Criteria	JORC Code explanation	Commentary
Drilling techniques	Drill type (eg core, reverse circulation, open-hole hammer, rotary air blast, auger, Bangka, sonic, etc) and details (eg core diameter, triple or standard tube, depth of diamond tails, face-sampling bit or other type, whether core is oriented and if so, by what method, etc).	 Aircore drilling with a blade bit was completed to "refusal", giving 1-2m of fresh bedrock sample. Drill holes were vertical. The program was supervised by experienced Cygnus Metals geologists
Drill sample recovery	Method of recording and assessing core and chip sample recoveries and results assessed. Measures taken to maximise sample recovery and ensure representative nature of the samples. Whether a relationship exists between sample recovery and grade and whether sample bias may have occurred due to preferential loss/gain of fine/coarse material.	 One metre samples were collected in buckets via a cyclone on the rig. Sample recovery was estimated visually and was generally around 80-90% but may be as low as 30-40% in some near surface samples.
Logging	Whether core and chip samples have been geologically and geotechnically logged to a level of detail to support appropriate Mineral Resource estimation, mining studies and metallurgical studies.	 Samples were wet sieved and logged for colour, weathering, grain size, major lithology (where possible) along with any visible alteration, sulphides or other mineralisation. The entire hole is logged by experienced geologists employed by Cygnus Metals using Cygnus Metals' logging scheme. The level of detail is considered sufficient for early-stage exploration of the type being undertaken here.
	Whether logging is qualitative or quantitative in nature. Core (or costean, channel, etc) photography.	Geological logging of core is qualitative and descriptive in nature.All chip trays are photographed.
	The total length and percentage of the relevant intersections logged.	All holes are logged over their entire length.
Sub-sampling techniques and sample preparation	If core, whether cut or sawn and whether quarter, half or all core taken. If non-core, whether riffled, tube sampled, rotary split, etc and whether sampled wet or dry. For all sample types, the nature, quality and appropriateness of the sample preparation technique. Quality control procedures adopted for all sub-sampling stages to maximise representivity of samples. Measures taken to ensure that the sampling is representative of the in-situ material collected, including for instance results for field duplicate/second-half sampling.	 Samples were composited over 4m intervals with a 1m 'end of hole' sample also collected. Samples were generally dry. All samples were prepared at the ALS Laboratory in Perth. All samples were dried and pulverised to 85% passing 75µm and a sub sample of approximately 200g retained. A nominal 25g charge was used for the fire assay analysis. The procedure is industry standard for this type of sample and analysis. Sample sizes are considered appropriate given the particle size and the need to keep 4m samples below a targeted 3kg weight which meet the targeted grind size using LMS mills used in sample preparation by ALS.

Criteria	JORC Code explanation	Commentary
	Whether sample sizes are appropriate to the grain size of the material being sampled.	
Quality of assay data and laboratory	The nature, quality and appropriateness of the assaying and laboratory procedures used and whether the technique is considered partial or total.	 Samples were analysed using ALS method ME-MS61r which is a four-acid digest with an ICP-MS or ICP-OES finish depending on the element being reported with Cygnus requesting analyses for 48 elements and REE's. Four acid digestion is considered a 'near total' digest.
tests		 Bottom of hole samples are potentially more resistive and thus assaying was conducted by ALS Geochemistry Perth using a lithium borate fusion at 1025 deg C followed by nitric + hydrochloric + hydrofluoric acid digestion of the melt and ICP-MS finish for a 32 element suite including the REEs and Y (ALS method ME-MS81).
	For geophysical tools, spectrometers, handheld XRF instruments, etc, the parameters used in determining the analysis including instrument make and model, reading times, calibrations factors applied and their derivation, etc.	None used.
	Nature of quality control procedures adopted (eg standards, blanks, duplicates, external laboratory checks) and whether acceptable levels of accuracy (i.e. lack of bias) and precision have been established.	 Laboratory QC procedures involve the use of internal certified reference material as assay standards, along with blanks, duplicates and replicates.
		 Cygnus has submitted a mix of Certified Reference Materials (CRMs) and blanks at a rate of five per 100 samples.
		Umpire checks are not required for early stage exploration projects.
Verification of sampling and	The verification of significant intersections by either independent or alternative company personnel.	Significant results are checked by the Project Geologist and Exploration Manager
assaying	The use of twinned holes.	No drillholes were twinned.
	Documentation of primary data, data entry procedures, data verification, data storage (physical and electronic) protocols.	 All field logging is carried out on a laptop digital software. Logging data is submitted electronically to the Database Manager based in Perth. Assay files are received from the lab electronically and all data is stored in the Company's SQL database managed by Expedio Ltd in Perth.
	Discuss any adjustment to assay data.	There were no adjustments to the assay data.
Location of data points	Accuracy and quality of surveys used to locate drill holes (collar and down-hole surveys), trenches, mine workings and other locations used in Mineral Resource estimation.	 AC collars were located by handheld GPS, which are considered accurate to ±3m in Northing and Easting.
	Specification of the grid system used.	• The grid system used is MGA94 Zone 50 (GDA94).
	Quality and adequacy of topographic control.	• Drill hole locations were determined by handheld GPS with a nominal accuracy of +/- 5 metres.



Criteria	JORC Code explanation	Commentary
Data spacing and distribution	Data spacing for reporting of Exploration Results.	 Drillhole spacing is varied for each hole initially at 100m with some areas reduced to 50m. Spacing between lines is 250m, 400m and 1500m. The spacing is considered appropriate for this type of early exploration.
	Whether the data spacing and distribution is sufficient to establish the degree of geological and grade continuity appropriate for the Mineral Resource and Ore Reserve estimation procedure(s) and classifications applied.	No resource estimation is made.
	Whether sample compositing has been applied.	• Samples were composited over 4m intervals except for the 'end of hole' sample, which is a single, 1m sample of the last metre of drilling.
Orientation of data in relation to	Whether the orientation of sampling achieves unbiased sampling of possible structures and the extent to which this is known, considering the deposit type.	 Drilling was vertical due to no known dip of stratigraphy. Clay horizons are horizontal and therefore vertical drillholes would provide the most unbiased sample.
geological structure	If the relationship between the drilling orientation and the orientation of key mineralised structures is considered to have introduced a sampling bias, this should be assessed and reported if material.	 Clay horizons are interpreted to be horizontal, no bias is considered to have been introduced by the drilling orientation.
Sample security	The measures taken to ensure sample security.	 Samples are placed in calico bags which are placed in larger polyweave bags and transport to the laboratory in Perth by the supervising Cygnus geologist. Sample dispatches are accompanied by supporting documentation, signed by the site project geologist, which outline the submission number, number of samples and preparation/analysis instructions.
		Drill holes are logged prior to being sampled.
		• ALS maintains the chain of custody once the samples are received at the preparation facility, with a full audit trail available via the ALS Webtrieve site.
Audits or reviews	The results of any audits or reviews of sampling techniques and data.	• Sampling and assaying techniques are considered to be industry standard. At this stage of exploration, no external audits or reviews have been undertaken.

Section 2 Reporting of Exploration Results

(Criteria listed in the preceding section also apply to this section.)

Criteria	JORC Code explanation	Commentary
Mineral tenement and land tenure status	Type, reference name/number, location and ownership including agreements or material issues with third parties such as joint ventures, partnerships, overriding royalties, native title interests, historical sites, wilderness or national park and environmental settings.	 The drill holes reported here were all drilled within E70/5617 (Welbungin) which is owned 100% by Cygnus. The landownership within E70/5617 is mostly freehold with the exception of small reserves set aside by the government for infrastructure or nature conservation. Cygnus has Land Access Agreements according to the Mining Act 1978 (WA) with the underlying landowners that own the ground. Cygnus has signed a standard Indigenous Land Use Agreement (ILUA) for E70/5169.
	The security of the tenure held at the time of reporting along with any known impediments to obtaining a licence to operate in the area.	 The Welbungin tenement (E70/5617) is in good standing with the Western Australian Department of Mines, Industry Regulation and Safety (DMIRS). Cygnus is unaware of any impediments for exploration on this licence.
Exploration done by other parties	Acknowledgment and appraisal of exploration by other parties.	No historical exploration has been completed on the tenement for REE deposits.
Geology	Deposit type, geological setting and style of mineralisation.	• The Welbungin REE Project is located within granitic basement of the western Yilgarn Craton. Numerous pegmatite occurrences are known within the Mukinbudin district and the GSWA maps show pegmatite zones in the adjacent tenure on the Bencubbin (SH50-11) 1:250,000 geological map sheet. Recent geological interpretation from GSWA indicates numerous types of granites are present in the region. Cygnus Metals is exploring for ionic clay-hosted REE enriched deposit.
		• Several large pegmatite bodies have been mapped and, in many instances, quarried for either quartz or feldspar; these include the Mukinbudin pegmatite, Karloning pegmatite, Gillet's (Couper's) pegmatite and Cosh's (Whyte's North) pegmatite. These pegmatites are all intruding a quartz-monzonite host.
Drill hole Information	 A summary of all information material to the understanding of the exploration results including a tabulation of the following information for all Material drill holes: easting and northing of the drill hole collar elevation or RL (Reduced Level – elevation above sea level in metres) of the drill hole collar dip and azimuth of the hole down hole length and interception depth hole length. 	• All requisite drillhole information is tabulated elsewhere in this release. Refer Appendix A of the report.

Criteria	JORC Code explanation	Comm	entary			
	If the exclusion of this information is justified on the basis that the information is not Material and this exclusion does not detract from the understanding of the report, the Competent Person should clearly explain why this is the case.					
Data aggregation methods	In reporting Exploration Results, weighting averaging techniques, maximum and/or minimum grade truncations (eg cutting of high grades) and cut-off grades are usually Material and should be stated.		EO was applied wit tal equivalents have	h a maximum internal dilu	tion of 4m allowed.	a cut off grade of 800ppm ated below: 1.176 1.148 1.146 1.143 1.142 1.139 1.137
	Where aggregate intercepts incorporate short lengths of high-grade results and longer lengths of low-grade results, the procedure used for such aggregation should be stated and some typical examples of such aggregations should be shown in detail. The assumptions used for any reporting of metal equivalent values should be clearly stated.	• TR			Y₂O₃ O ₃ + Eu ₂ O ₃ + Gd ₂ O ₃ + T	1.27
		gra	e, length weighted average o v that cut-off. Lu2O3, Nd2O3, Pr6O11,			

Criteria	JORC Code explanation	Commentary
Relationship between mineralisation widths and intercept lengths	These relationships are particularly important in the reporting of Exploration Results. If the geometry of the mineralisation with respect to the drill hole angle is known, its nature should be reported. If it is not known and only the down hole lengths are reported, there should be a clear statement to this effect (eg 'down hole length, true width not known').	 The geometry of the clay layers is interpreted from the limited data as flat and these intersections are interpreted as true thickness. Mineralised intercepts are assumed to be true width with drillholes drilled vertically.
Diagrams	Appropriate maps and sections (with scales) and tabulations of intercepts should be included for any significant discovery being reported These should include, but not be limited to a plan view of drill hole collar locations and appropriate sectional views.	 Included elsewhere in this release. Refer figures in the body text. These images are deemed appropriate for the level of exploration completed.
Balanced reporting	Where comprehensive reporting of all Exploration Results is not practicable, representative reporting of both low and high grades and/or widths should be practiced to avoid misleading reporting of Exploration Results.	All results with total assays are reported.
Other substantive exploration data	Other exploration data, if meaningful and material, should be reported including (but not limited to): geological observations; geophysical survey results; geochemical survey results; bulk samples – size and method of treatment; metallurgical test results; bulk density, groundwater, geotechnical and rock characteristics; potential deleterious or contaminating substances.	• None.
Further work	The nature and scale of planned further work (eg tests for lateral extensions or depth extensions or large-scale step- out drilling). Diagrams clearly highlighting the areas of possible extensions, including the main geological interpretations and future drilling areas, provided this information is not commercially sensitive.	 Cygnus Metals intends to effectively test the extent of this REE clay enrichment once required government approvals are completed. Further work will include mapping, sampling and is likely to include additional aircore drilling