

# INDIGENOUS PARTNERS ACKNOWLEDGEMENT

We would like to say Gchi Miigwech to our Indigenous partners. GT1 appreciates the opportunity to work in the Traditional Territory and remains committed to the recognition and respect of those who have lived, travelled, and gathered on the lands since time immemorial. Green Technology Metals is committed to stewarding Indigenous heritage and remains committed to building, fostering, and encouraging a respectful relationship with Indigenous Peoples based upon principles of mutual trust, respect, reciprocity, and collaboration in the spirit of reconciliation.



# CORPORATE SNAPSHOT

ASX CODE

\$0.47 SHARE PRICE \$129.8M

MARKET CAP

\$104.2

EV

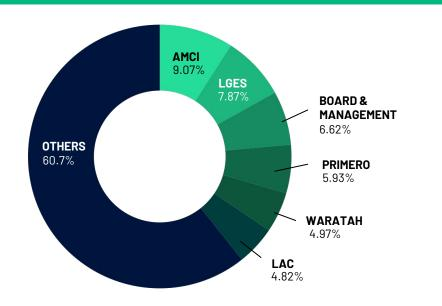
\$25.6M CASH

\$0 DEBT 276.1M SHARES ON ISSUE

**5.8M** OPTIONS

**18.5M** PERFORMANCE RIGHTS

#### **SHARE REGISTER**



#### SHARE PRICE PERFORMANCE





# COMPANY **OVERVIEW**

24.5Mt<sup>1</sup>

TOTAL JORC MINERAL RESOURCE ESTIMATE

LITHIUM PROJECT AREAS

2025

PLANNED FIRST SPODUMENE CONCENTRATE PRODUCTION

1.14%

AVERAGE LI20 GRADE

56k Ha

560KM<sup>2</sup> LAND HOLDING

50-60Mt

0.8 to 1.5% LI<sub>2</sub>0 **EXPLORATION TARGET ACROSS PRIMARY SITES**  Extensive Portfolio of projects in Tier-1 jurisdiction



# **Company Highlights**

#### Tier-1, low risk mining jurisdiction

- Prime position to support the North American EV market
- Supportive and proactive Government

Established, highly experienced local team in Thunder Bay and Toronto, Ontario

Strong leadership by a team who boast extensive experience in project execution

Moving from an Explorer to Developer with multiple works streams running in parallel while we rapidly grow our resources and develop our path to production



Seymour has an existing Mineral Resource estimate of 9.9 Mt @ 1.04% Li<sub>2</sub>0 (comprised of 5.2 Mt at 1.29% Li<sub>2</sub>0 Indicated and 4.7 Mt at 0.76% Li<sub>2</sub>0 Inferred) and Root has a Mineral Resource Estimate of 14.6 Mt @ 1.21% Li,0. Refer to GT1 ASX release dated 17 October 2023, 22.5Mt Mineral Resource base across Ontario Lithium Projects. 2. The potential quantity and grade of Exploration Targets is conceptual in nature, there has been insufficient exploration to estimate a Mineral Resource in these areas and it is uncertain if further exploration will result in the estimation of a Mineral Resource in these areas For detail refer to Appendix Exploration Targets

# **BOARD AND MANAGEMENT**

Extensive experience and proven track record of rapidly advancing and delivering lithium projects globally



**JOHN YOUNG** Non-Executive Chairman

Highly experienced geologist

Co-founder and previous Executive Director of Pilbara Minerals Ltd a A\$11.8b lithium company



**CAMERON HENRY** 

**Executive Director** 

20 years' experience managing and operating public companies. Founding Managing Director of Primero Group, a global EPC company that specialises in the design, construction and operation of minerals processing facilities and specifically hard rock Lithium



**PATRICK MURPHY** Non-Executive Director

Managing Director at AMCI Group, an experienced investment firm with a portfolio of exploration and development interests



**ROB LONGLEY** 

Non-Executive Director

Geologist with +30 years' experience in global resources across a range of commodities

Managing Director of Asra Minerals, previously CEO/MD of Ardiden and GM Geology at Sundance Resources



# **EXECUTIVE TEAM**



**LUKE COX**Chief Executive Officer



SCOTT GILBERT

**Chief Financial Officer** 



**JOHN WINTERBOTTOM** 

**GM Technical Services** 



MATT HERBERT
Chief Operation Officer



**NATHAN SIMS** 

VP Operations - Exploration



**ROGER SOUCKEY** 

**VP HR and Communities** 





# WHY ONTARIO? TIER-1 MINING JURISTDICTION

\$1.5b

>\$25b

In Strategic Innovation Fund (SIF), funding to support processing critical minerals

Committed in battery minerals supply chain since 2021

\$369b

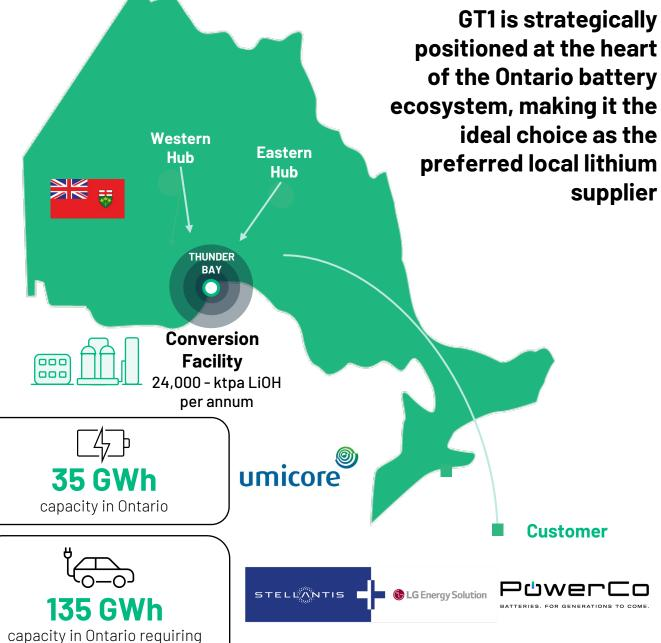
\$80b

Towards green energy infrastructure and projects -U.S. Inflation Reduction Act 2022

Canada's investment plan aimed at promoting clean energy and sustainable infrastructure



- https://www.miningweekly.com/article/canada-unveils-criteria-for-c15bn-funding-for-critical-mineral-projects-2023-07-17All
- news/2023/03/29/canada-u-s-clean-energy-ira-00089284
- https://www.umicore.com/en/newsroom/umicore-confirms-expansion-of-its-ev-battery-materials-production-footprint-with-





# SUPPLY CHAIN ROCK TO EV-BATTERY





GT1 Organic Growth



Exploration

GT1 Resources



Resource

GT1 Inorganic Growth



Regional Resources

#### **CONCENTRATE**

Spodumene **Process Plant** 



Spodumene **Process Plant** 



#### **CONVERT**

LITHIUM CONVERSION **FACILITY** 



Convert raw spodumene Concentrate to Li OH

+ Strategic Partnership

#### CAM

**CATHODE ACTIVITY** 

MATERIAL FACILITY

#### **BATTERY**

# **BATTERY MANUFACTORING.**



Combines multiple chemical feeds for Li-ion batteries

# **FACILITY**

000

Constructs Li-ion batteries

#### CAR

**CAR MANUFACTORING** 

**FACILITY** 







Constructs Electric vehicles









general motors



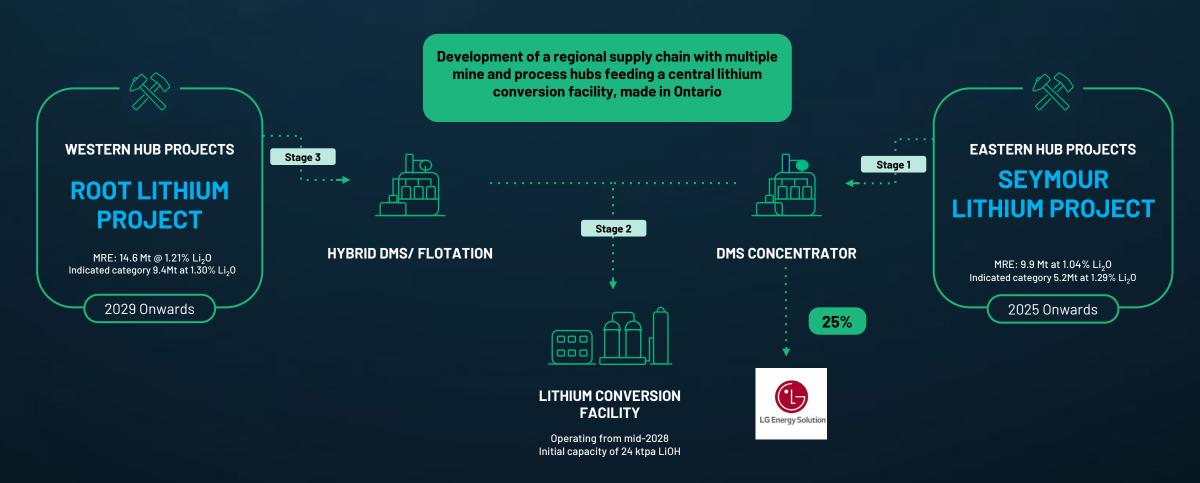






# PIONEERING ONTARIO'S LITHIUM FUTURE

3 stage integrated strategy to become the first Concentrates and Chemicals producer in the region



Seymour has an existing Mineral Resource estimate of 9.9 Mt @ 1.04% Li<sub>2</sub>0 (comprised of 5.2 Mt at 1.29% Li<sub>2</sub>0 Indicated and 4.7 Mt at 0.76% Li<sub>2</sub>0 Inferred). 1 and Root has an Inferred Mineral Resource Estimate of 12.6 Mt @ 1.21% Li<sub>2</sub>0. Refer to GTI ASX release dated 17 October 2023, Significant Resource & Confidence Level increase at Root Bay

<sup>2.</sup> Potential lithium chemical conversion facility capacities presented are to be evaluated by the Company as part of its downstream and integrated feasibility study work, which is targeted for completion in H1 CY24. The numbers are not projections of future production and investors are cautioned not to rely on the potential plant capacities as being indicative of forecast production volumes.

<sup>3.</sup> All proposed production dates quoted are indicative

The potential quantity and grade of Exploration Targets is conceptual in nature, there has been insufficient exploration to estimate a Mineral Resource in these areas and it is uncertain if further exploration will result in the estimation of a Mineral Resource in these areas For detail refer to Appendix Exploration Targets

# **INTEGRATED PROJECT -** FLOWSHEET

Conventional mining and conversion processes

#### **Concentrators**

- Seymour: Crushing and Dense Media Separation (DMS)
- **Root:** Crushing, DMS, milling, magnetic removal, mica and spodumene flotation

# **Conversion Facility**

Thunder Bay: Analcime by-product that can be treated and potentially used for civil/fill applications.

**Optimisations are under evaluation** to potentially re-organize the process flowsheet and eliminate process steps





LITHIUM HYDROXIDE PROCESS

ROOT SPODUMENE PROCESS

FTA 2025

FTA 2028

FTA 2029



Potential lithium chemical conversion facility capacities presented are to be evaluated by the Company as part of its downstream and integrated feasibility study work, which is targeted for completion in H1CY24. The numbers are not projections of future production and investors are cautioned not to rely on the potential plant capacities as being indicative of forecast production volumes.

# WORLD CLASS INFRASTRUCTURE

The Integrated Project located in Northern Ontario, one of the premier regions in the world for lithium exploration, with proximity to infrastructure, car manufacturers, battery storage and major high-tech population centres compared to other provinces in Canada



**ALL WEATHER ROAD ACCESS** 



**HEAVY HAULAGE AND** WIDE LOAD CAPABILITY



**ALL-WEATHER AIRPORTS** 



**HYDRO POWER ACCESS** 



TRANS CANADIAN RAIL ACCESS



DEEP SEA PORT **ACCESS** 





# INDICATIVE TIMELINE TO PRODUCTION

#### Stage 1: Eastern Hub

Integrated PEA Release
Permitting and Approvals
Feasibility Study - Seymour
FID and Financing
Construction
Spodumene Concentrate Production

#### Stage 2: Lithium Hyrdroxide Production

Due Diligence and Permitting Feasibility Studies - LiOH Partnering and Finance Construction Commissioning & Production

#### Stage 3: Western Hub

Resource Drilling
Feasibility Studies - Root
Permitting & Approvals
Construction
Production





# STRATEGIC HIGHLIGHTS

First ever Offtake agreement executed and A\$20m strategic Investment from LG Energy Solution

Transformational 24.5 million tonne resource base across Ontario Projects

LOI signed for conversion facility in Thunder Bay with due diligence underway

> SIF Funding application submitted

Strategic partnerships with prominent industry players such as Lithium Americas Corp, Primero, LG Energy Solution, and **AMCI Group** 

Renewed exploration agreement with Whitesand First Nation solidifying support for Seymour, Falcon and Junior projects

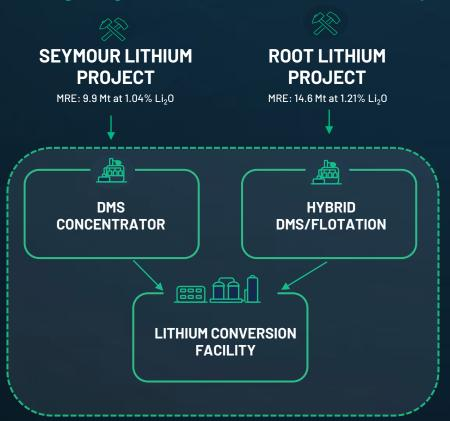
Acquisition of Junior Lithium Project, significant potential to add to GT1's eastern-hub resource base



# PRELIMINARY ECONOMIC ASSESSMENT

The full potential of our mineral endowment will be unlocked through Pit to Product Lithium Business Development

Integrating mine, concentrator and conversion plant



Delivering a sustainable long-term lithium hydroxide supply to the Canadian supply chain

#### Study to Include

- A sustainable, valuable vertically integrated lithium operation
- Combined Economics for both Concentrators and Conversion Facility
  - Capital and operating costs
- Project life estimate
- Integrated site plan including Concentrators and Lithium Conversion facility process design
- Construction timeline and path forward over a 3-stage development
- Mechanical
- Environmental Studies
- Permitting Process
- Favourable Infrastructure and logistics
- Future upside growth opportunities
- Planned release 04 23





# Stage 1: EASTERN HUB

OWNERSHIP	100% Owned
AREA	32,720 Hectares
RESOURCE (Current)	9.9Mt @ 1.04% Li <sub>2</sub> 0 (with 5.2Mt @ 1.29% Indicated)
EXPLORATION TARGET	22 to 26 Mt @ 0.8 to 1.5% Li <sub>2</sub> 0
DRILLING	74,667m
STAGE	Pre-Development
EXPECTED FIRST PRODUCTION	2025





# **SEYMOUR**

Central processing facility located at Seymour

Potential to add satellite pits from the Junior and Falcon projects

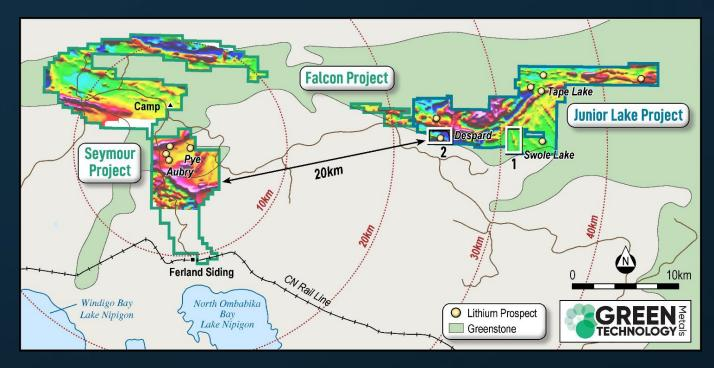
#### **Mineral Resource**

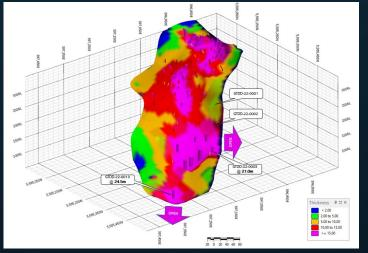
- Increased geological confidence with +50% in the Indicated category
- 7736m infill drilling program underway to increase mineral resource confidence

#### **Exploration upside**

Exploration coverage to date has been predominately around Aubry complex, leaving the vast majority of the project as exploration upside:

- North Aubry UG potential
- South Seymour unexplored
- Further exploration west of the Aubry Complex
- Northern Seymour geochemical exploration due to glacial cover
- Junior tenements recently acquired within circa 20kms









# **GREEN LITHIUM PRODUCTION IN CANADA**



# Minimal environmental impact – small operation

Designed with minimal ground impact

- Minimised footprint only~500ha
- 2 open pits staged North and South Aubry
- Dry stacked tailings



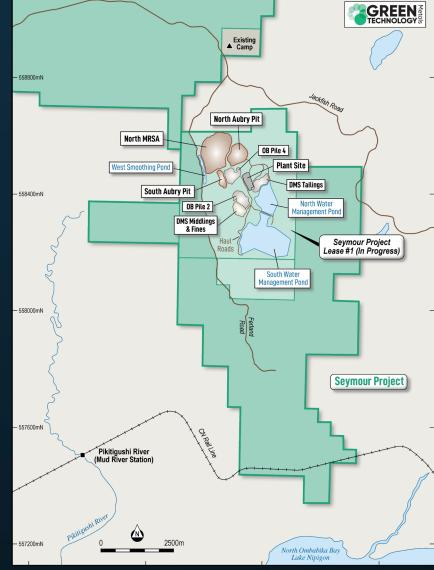
# No chemicals in processing

DMS only concentrator – NO CHEMICAL REAGENTS USED



# **Zero Water Discharge**

For life of mine: water is stored without any runoff into the surrounding environment until it is treated and pumped to back into the mine pits, with land revegetated





# SEYMOUR PROJECT - Progress Plant layout and sections







# PERMITTING SCHEDULE

# 2021 - 2022

✓ Baseline data collection

Technical studies & engineering

✓ Indigenous consultation

Pre-submission consultation with government agencies

# 2023

- √ 3 years of baseline data completed
- Indigenous consultation In progress
- Project design completed to support permit applications
- Public Consultation Underway

Submit permit applications

MNRF Class EA (RSFD)

#### 2024

Obtain permits

Commence construction

Lease claims

On-going consultation

Timber clearing

On-going monitoring







# TESTWORK - Concentrator

Conventional mining processes utilising industry expertise

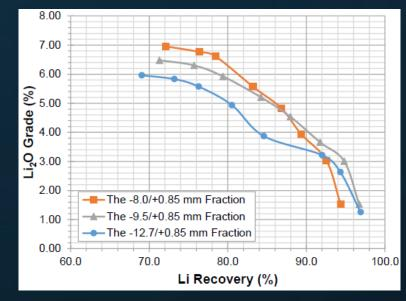
**Seymour -** Very coarse, clean in nature - Spodumene

## HLS

- Completed Achieved a 72% recovery.
- Demonstrating Seymour's coarse grain spodumene is amenable to DMS.
- Opportunity for further optimisation on liberation/size fractions and DMS processing methods.

# **DMS - Pilot Program**

- Program is completed with results due in October
- Ore taken from multiple parts of ore body to present a representative sample of ore variability for Seymour Definitive Feasibility Study mid 2024
- 100t bulk sample taken piloting to commence in new year to produce 10t of concentrate



Seymour HLS - Grade/Recovery curve

•							
Description	HLS SG	Mass Distribution	% Li <sub>2</sub> 0	% Fe <sub>2</sub> O <sub>3</sub>	Li <sub>2</sub> 0	Fe <sub>2</sub> O <sub>3</sub>	
HLS non-mag <sup>1</sup> product	2.82	12.7	6.0	1.2	72.6	19.2	
HLS mag <sup>1</sup> product	2.82	3.6	1.3	9.1	4.5	34.7	
HLS tailings	-2.65	46.7	0.0	0.2	2.0	9.3	
Flotation feed (fines and middlings)	-	37.0	0.6	0.9	20.9	36.9	
Total feed	-	100	1.1	0.9	100	100	

Seymour HLS - 8mm size fraction results

HLS on master composite - crush size 8 mm

Grade

Distribution

# JUNIOR LITHIUM PROJECT

Potential to significantly add to Eastern-hub resource base

# **LCT spodumene-bearing pegmatites**

measuring up to 40 meters in length and approximately 6 meters in width surface exposure

# Significant lithia grade up to 3.23% Li<sub>2</sub>0

returned from rock chip samples

# Proven grade and multiple occurrences

with the potential to significantly add to GT1's eastern-hub resource base

# Similar magnetic signatures to Root Bay

indicating the likelihood of stacked pegmatites or a potentially fertile intrusive system

Sample	Name	E	N	Туре	Li <sub>2</sub> 0 %
F713162	Despard	422507	5586337	Float	3.23
F713124	Despard	422504	5586341	Outcrop	2.56
F712692	Tape Ridge Peg	433191	5591393	Outcrop	2.97
F712769	Tape Ridge Peg	433193	5591392	Float	2.67
F712693	Tape Ridge Peg	433192	5591389	Outcrop	2.11



Despard surface outcrop with Spodumene crystals in pegmatite mass (Easting 422504, Northing 5586341)



# Stage 2: CONVERSION FACILITY

OWNERSHIP	Under option
AREA	25 Hectares
STAGE	Preliminary Economic Assessment
PRODUCTION	2028





# **CONVERSION FACILITY**

Stage 1 - proposed circa 20-25 kt capacity

Stage 2 - plant/site layout confirmed for additional train

Proposed Alkali leach flow sheet - analcime by-product that can be treated and potentially used for civil/fill applications. Flow sheet currently being implemented on projects globally - specifically Tesla (Texas Hydroxide Facility), Keliber (Finland) & Piedmont (Tennessee Lithium)

### 550 Shipyard Drive undergoing full due diligence

- Optioned property, strategically positioned industrial land
- Environmental studies assessments well underway

# Ongoing Government meetings for funding and permitting

C\$1.5B available for critical minerals downstream processing through SIF

Strategic Innovation Funding (SIF) applications lodged for assessment and supported by LGES

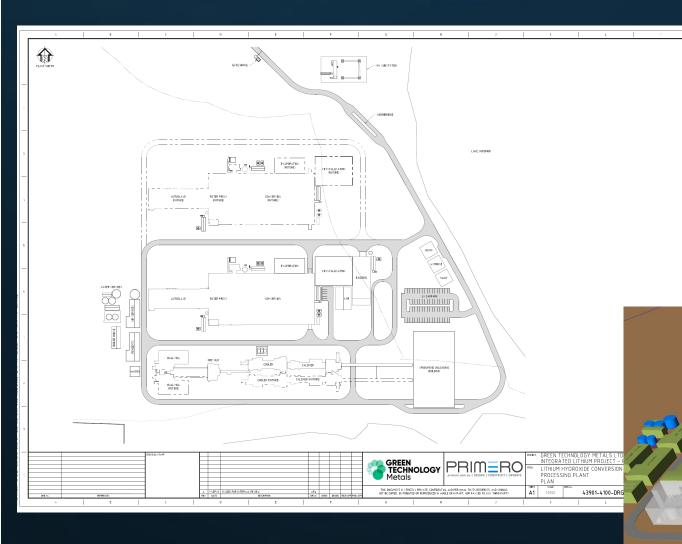
### **Conversion test work advancing**

- Concentrate sample complete and shipped to FLS Pyro Utah, USA
- Bench scale Conversion to Lithium Hydroxide test work underway





# **CONVERSION FACILITY**



- Initial emissions studies underway complete Oct 23
- Geotechnical investigation work commenced
- Serviced site power, natural gas, water and municipal sewer.
- Grid power Hydropower connection 115kV line adjacent to the property
- Port and rail access within 2kms module/delivery for construction access from US.
- Truck access for delivery of concentrate main highway not disturbing local traffic

# Stage 3: WESTERN HUB

OWNERSHIP	100% Owned
AREA	23,095 Hectares
RESOURCE (Current)	14.6Mt @ 1.21% Li <sub>2</sub> 0
EXPLORATION TARGET	20-24Mt @ 0.8 to 1.5% Li <sub>2</sub> 0
DRILLING	42,000m
STAGE	Preliminary Economic Assessment
EXPECTED FIRST PRODUCTION	2028/9





# **WESTERN HUB**

# **Root Bay**

#### **Excavation**

The original Root Bay outcrop was only exposed when the local forestry came through and cleared roads and trees. GT1 teams have been successfully trenching the ridge and exposing LCT pegmatites East and West of the original find.

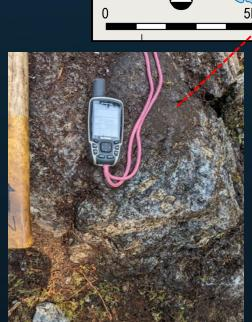
#### **Exploration**

Geologists have been logging and sampling numerous occurrences along the ridge with visual Spodumene, creating numerous follow up drill targets.









590000mE

**McCombe** 4.5Mt @ 1.01% Li<sub>2</sub>O JORC Resource

McCombe

Ontario


Root Lake

Morrison

Root Lake O

- 5648000mN

- 5640000mN



600000mE

Untested



GREEN STECHNOLOGY

Rockchip Samples Li<sub>2</sub>O ppm

**4** 300 - 500+

**200 - 300** 

**100 - 200** 

Lithium Prospect

**△** < 100

~

**Root Project** 

Untested Untested

Root Bay 10.1Mt @ 1.29% Li<sub>2</sub>O JORC Resource





# **ROOT BAY - Deep Potential**

# **Root Bay**

#### **Thickness**

The stacked pegmatites within the Root Bay area progressively get thicker from East to West with Pegmatite #6 on the west averaging 18m thickness.

#### Depth

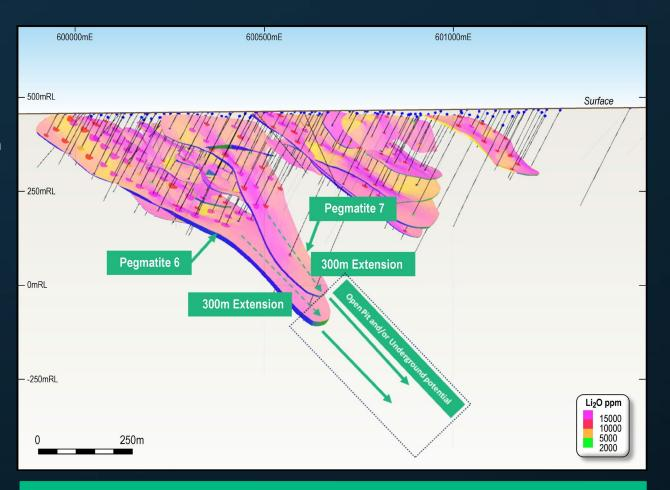
All of the pegmatites are open at depth with the capability to extend further. The first two down dip extension holes targeting open pit and underground resource growth at the Root Bay deposit have successfully demonstrated that thick, high-grade pegmatites exist to at least 300m downdip from current drill depth extents.

#### Convergence

Potential to find the 'feeder zone' with further testing along strike and at depth. Being a stacked system there is potential with many similar global examples where the pegmatites converge towards a central feeder zone hosting bonanza grades and thickness.

#### **Testing**

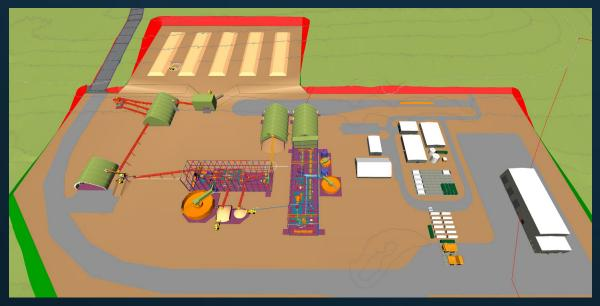
Diamond drilling has already commenced by extending previously drilled holes and targeting down dip resource extensions to significantly increase tonnage within the economic boundaries of Open Pit and Underground scenarios.



Initial results from the first two holes confirms the Root Bay deposit extends downdip by at least 300m, providing a strong underground exploration target.




# ROOT PROJECT - Plant layout & sections





- High grade finer grained spodumene however still coarse against benchmarks
- Hybrid DMS/Flotation concentrator envisaged better recoveries
- Proposed standard Tailings Storage Facility (TSF)
- Standard permitting timelines federal permits most likely required
- Potential for upsizing mill throughput
- Hydro power 132kV with 2 kms of facility





# MCCOMBE & MORRISON

#### **McCombe**

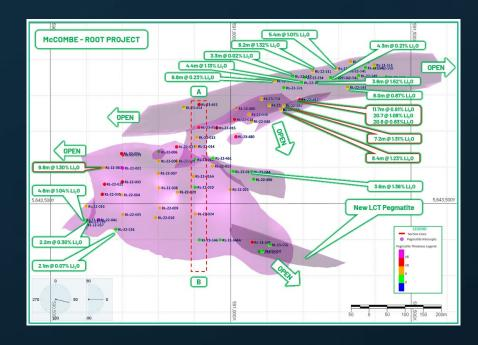
- Maiden inferred JORC Resource 4.5 @ 1.01% Li<sub>2</sub>0 Exceptional high-grade drill success Highest Grade Drill Intercept to date 4.06% Li<sub>2</sub>0
- Thick and continuous high grade spodumene pegmatites from surface

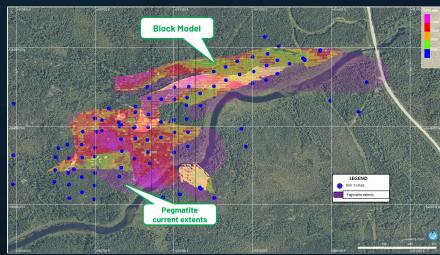
#### **Morrison**

- Historical drilling delineated several kilometers of Spodumene LCT pegmatites
- Open along strike and down dip, high-grade lithium assays returned from maiden drill hole 10.6m @ 1.25% Li<sub>2</sub>0 from 54.0m











# COMMUNITY

#### "FIRST NATION DRILLING" JV

- GT1 and our drilling partner G4 Drilling have been working on an indigenous JV drilling initiative for the past year with Lac Seul community.
- The formation of a new Company "First Nation's Drilling" represents an incredible opportunity to create jobs and revenue and ensuring the benefits of drilling on Lac Seul traditional territory flow through to the Lac Seul community as they are currently drilling at the Root Bay project.

#### **NORTHERN COLLEGE**

- 6 students from Northern College out at the Root Project for the next 3-4 weeks
- Running a Surface Diamond Drilling Program with GT1 & G4 drilling for practical piece of the required training at college
- As well as getting the experience of working at a remote project and living in camp while they learn.











# Stage 4: ADDITIONAL PROJECTS

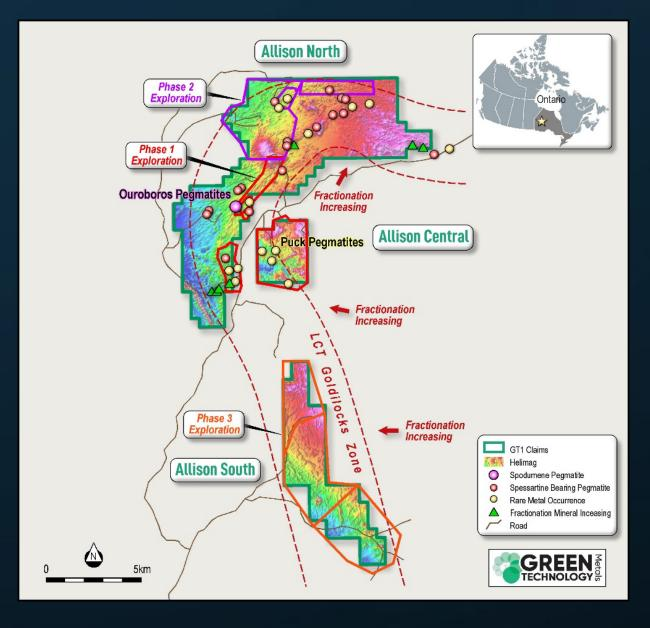




# **ALLISON**

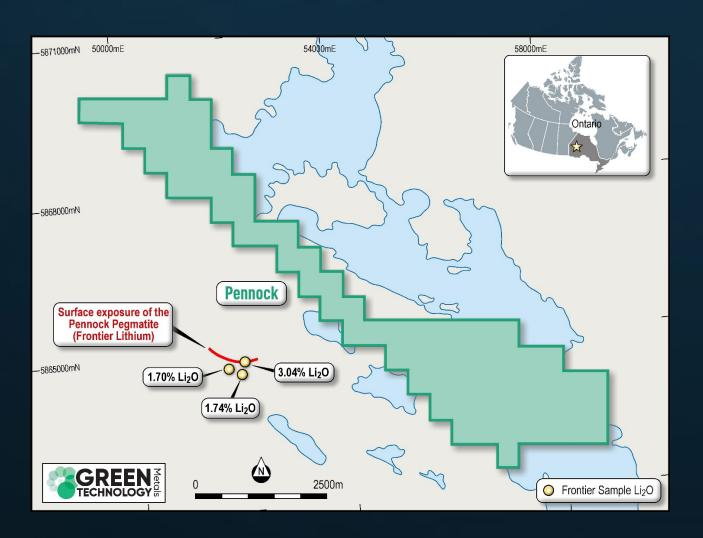
AREA	9,444 Hectares
STAGE	Exploration

- Located 42km from the Root Lithium Project and easily accessible by road
- Believed to be the source of LCT pegmatite occurrences in the region
- 3 claim blocks; North, Central and South lie on the edge of a fertile granite believed to be the source of LCT pegmatite occurrences in the region
- Largest documented intrusive system in Ontario prospective for LCT pegmatites and remains relatively untested, prospective for further discoveries
- Multi-phase exploration will continue over the next quarter to identify potential drill targets





# PENNOCK



AREA	1389 Hectares
STAGE	Exploration

An extensive reconnaissance program is underway over the entire Pennock project.

Pennock is located adjacent to Frontier Lithium's Pennock Pegmatite, that has a 30x16m spodumene-bearing outcrop with results from Frontiers channel sample B00192364 averaging 2.97% Li<sub>2</sub>0

This outcrop is visible in satellite imagery and shows a general sweeping trend towards GT1's Pennock property

# WHAT IS NEXT?

- Root Bay further drilling
- Seymour DMS Test work results October
- Conversion Test work Q4 2023 & ongoing
- Integrated PEA Q4 2023
- Junior maiden drilling program Q1 2024
- Seymour MRE update
- Finalisation of partnering process for downstream
- DFS: Seymour Mine and Concentrator Q2 2024
- Seymour Financial Investment decision
- PFS: Lithium Conversion Facility Q4 2024



# Contacts

# Chief Executive Officer Luke Cox

L1, 338 Barker Rd, Subiaco

Perth, Western Australia 6008

Email: info@greentm.com.au

**Investor Relations and Media** 

#### **Jacinta Martino**

Email: ir@greentm.com.au

# **Share registry**

#### **Automic Group**

Email: hello@automic.com.au

ASX GT1





# APPENDIX | MINERAL RESOURCE ESTIMATE

Project	Tonnes (Mt)	Li₂0 (%)
Root Project		
Root Bay		
Indicated	9.4	1.30
Inferred	0.7	1.14
Total	10.1	1.29
McCombe		
Inferred	4.5	1.01
Total	14.6	1.21
Seymour Project1		
North Aubry		
Indicated	5.2	1.29
Inferred	2.6	0.93
South Aubry Inferred	2.1	0.55
Total	9.9	1.04
Combined Total	24.5	1.14

For full details of the Seymour Mineral Resource estimate, see GT1 ASX release dated 23 June 2022, Interim Seymour Mineral Resource Doubles to 9.9Mt. For full details of the Root Mineral Resource estimate, see GT1 ASX release dated 17 October 2023, 22.5Mt Significant Resource & Confidence Level increase at Root Bay. The Company confirms that it is not aware of any new information or data that materially affects the information in that release and that the material assumptions and technical parameters underpinning this estimate continue to apply and have not materially changed.



# APPENDIX | DISCLAIMER

Important information: Green Technology Metals Limited (ASX GT1) ACN 648 657 649 (the "Company") is the issuer of this presentation.

Not a disclosure document: This presentation is not a disclosure document for the purposes of Chapter 6D of the Corporations Act 2001(Cth)("Corporations Act") and does not purport to include the information required of such a disclosure document. It has not been lodged with or approved by any regulatory authority, such as the Australian Securities and Investments Commission ("ASIC") or the Australian Securities Exchange ("ASX").

Forward-looking statements: This presentation contains forward-looking statements. Those forward-looking statements reflect views held only as at the date of this presentation. Any such statement is subject to inherent risks and uncertainties. Actual events or results may differ materially from the events or results expressed or implied in any forward-looking statement, and such deviations are both normal and to be expected, investors must make their own assessment about the likelihood of a matter, about which a forward looking statement is made, occurring. The Company makes no representation about the likelihood of a matter, about which a forward-looking statement is made, occurring. The Company and its directors, employees, agents, advisers and consultants: give no representation or warranty to a recipient of this presentation as to the accuracy or completeness of the statements contained in this presentation or in relation to any other matter; and to the fullest extent permitted by law, disclaim responsibility for and have no liability to a recipient of this presentation for any error or omission in or for any statement in this presentation.

Reliance on presentation: A recipient of this presentation must make their own assessment of the matters contained herein and rely on their own investigations and judgment in making an investment in the Company. This presentation does not purport to contain all of the information a recipient of this presentation requires to make an informed decision whether to invest in the Company. Specifically, this presentation does not purport to contain all the information that investors and their professional advisers would reasonably require to make an informed assessment of the Company's assets and liabilities, financial position and performance, profits, losses and prospects. To the maximum extent permitted by law, the Company, its related bodies corporate (as that term is defined in the Corporations Act 2001 (Commonwealth of Australia)) and the officers, directors, employees, advisers and agents of those entities do not accept any responsibility or liability including, without limitation, any liability arising from fault or negligence on the part of any person, for any loss arising from the use of this presentation or its contents or otherwise arising in connection with it. The Company does not undertake to provide any additional or updated information whether as a result of new information, future events or results or otherwise.

Not a recommendation or financial advice: The information in this presentation is not a recommendation to acquire securities in the Company and does not constitute financial advice. Any person who intends to subscribe for securities must conduct their own investigations, assessment and analysis of the Company and its operations and prospects and must base their investment decision solely on those investigations and that assessment and analysis. Prospective investors should consult their own legal, accounting and financial advisers about an investment in the Company.

No other material authorised: The Company has not authorised any person to give any information or make any representation in connection with any proposed offer of securities.

No New Information: The information in this release that relates to Mineral Resource Estimates for the Ontario Lithium Projects was released on the ASX dated 23 June 2022, "Interim Seymour Mineral Resource Doubles" 19 April 2023, "GT1 Mineral Resources Increased to 14.4MT" and 7 June 2023, 22.5Mt Mineral Resource base across Ontario Lithium Projects. The Company confirms that it is not aware of any new information or data that materially affects the information in the releases and that the material assumptions and technical parameters underpinning these estimates continue to apply and have not materially changed.



# APPENDIX | COMPETENT PERSONS STATEMENT

The information in this Presentation that relates to the Exploration Results is based on activities carried out by Mr Luke Cox. Mr Cox has sufficient experience which is relevant to the style of mineralisation and type of deposit under consideration and the activity they are undertaking to qualify as Competent Persons as defined in the 2012 Edition of the Australasian Code for Reporting of Exploration Results, Mineral Resources and Ore Reserves (JORC Code 2012). Mr Cox consents to the inclusion in this Presentation of the matters based on the information in the form and context in which it appears in this Presentation. Mr Cox is the Chief Executive Officer of the Company and holds securities in the Company. The Company confirms there have been no material changes to exploration results since first reported in accordance with Listing Rule 5.7.

# APPENDIX | EXPLORATION TARGETS

#### Qualifying Statement for the Exploration Targets

The potential quantity and grade is conceptual in nature, there has been insufficient exploration to estimate a Mineral Resource and it is uncertain if further exploration will result in the estimation of a Mineral Resource

#### Geological Setting

All the Claims (Seymour, Root Junior & Wisa) host lithium bearing pegmatites which sit within the fractioned lithium zone close to their magmatic source

#### Strike

Drilling, surface sampling, aerial ortho-mosaics and topographic mapping (LiDAR) have been used to determine the approximate strike length of the pegmatites

#### Depth

Drilling at Seymour and Root have confirmed the pegmatites can exceed 250m in depth, thus a depth of 500m has been applied

#### Thickness

Implicit Modelling has been utilised to determine the thickness of the pegmatites and then extrapolated along strike and down dip using the parameters mentioned above

#### Tonnage

Specific gravity of 2.78 has been applied to the implicit model volumes to determine the tonnage

#### Grade

The Seymour and Root JORC Resource hosted Inferred grades ranging from 0.8 to 1.5% Li<sub>2</sub>0, this has been used for the Exploration Targets

#### **Exploration Activities**

Exploration targets are planned to be tested by field mapping and drilling over the next 36 months

