



# Exploring the Yilgarn Craton, a global epicentre of mineral wealth

Investor Presentation – November 2023

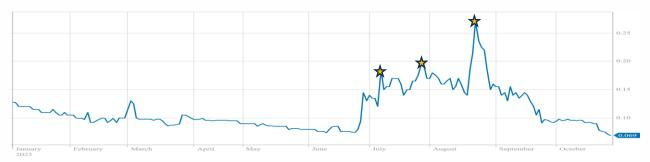
## Corporate Snapshot

### **Corporate Overview**

Shares on issue	79,372,506*
Listed Options on issue	13,237,497
Unlisted Options on issue	48,268,720**
Share price @ 25 <sup>th</sup> October 2023	\$0.075
Market Cap @ 25 <sup>th</sup> October 2023	\$5.9m
Cash @ 30 <sup>th</sup> September 2023	\$2 million

<sup>\*</sup> Includes 29,715,002 subject to escrow restrictions until 12 April 2024

#### **Share Price Year to Date**



#### **Board of Directors**



Peter Lewis
Non-Executive Chair
Peter is a QLD-based
businessman with a long
career in the property
sector. He is a former
Director of Ray White and
Richard Ellis Group.



John Traicos
Non-Exec Director
John is a lawyer with 30+
years' experience in legal and
corporate affairs. He has
acted as a commercial and
legal manager to several
resources companies.



Peter Michael
Non-Exec Director
Peter has 20+ years'
experience in the
property sector. He is
also a Non-Executive
Director of Argent
Minerals (ASX: ARD).

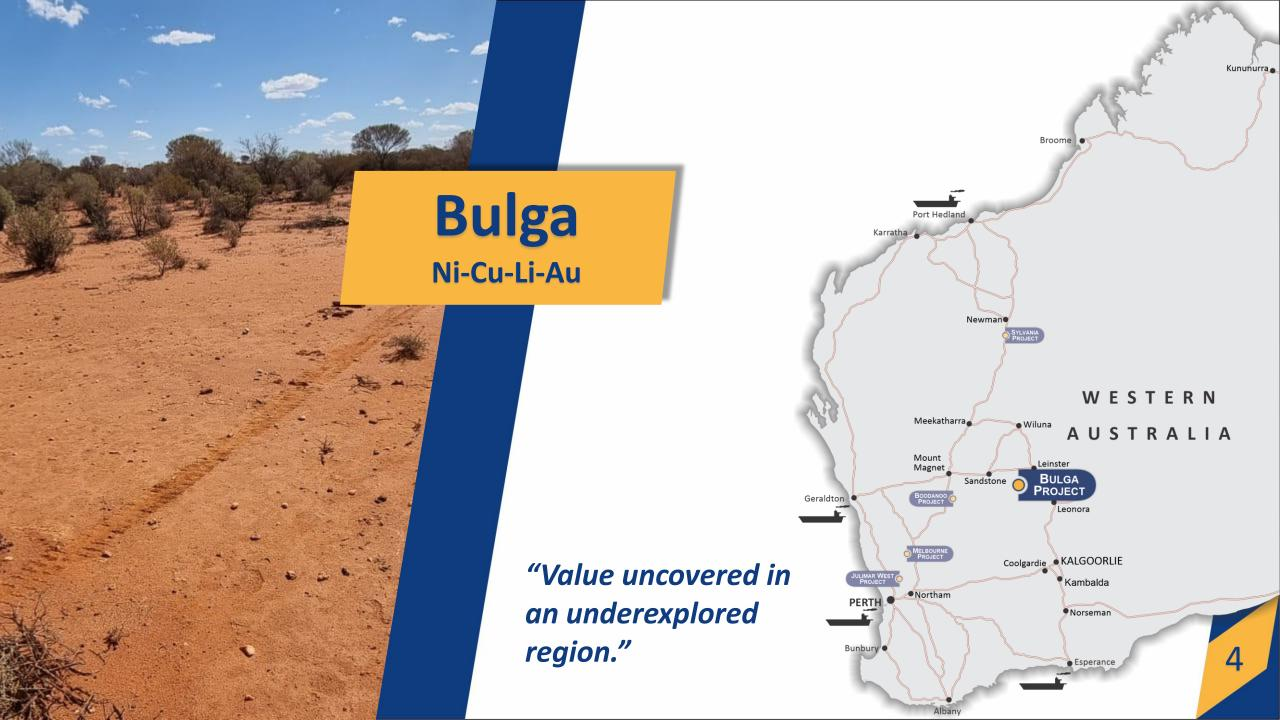
<sup>\*\*</sup> Varying exercise prices and expiry dates with some options subject to escrow restrictions.

## Why Invest in WYX?

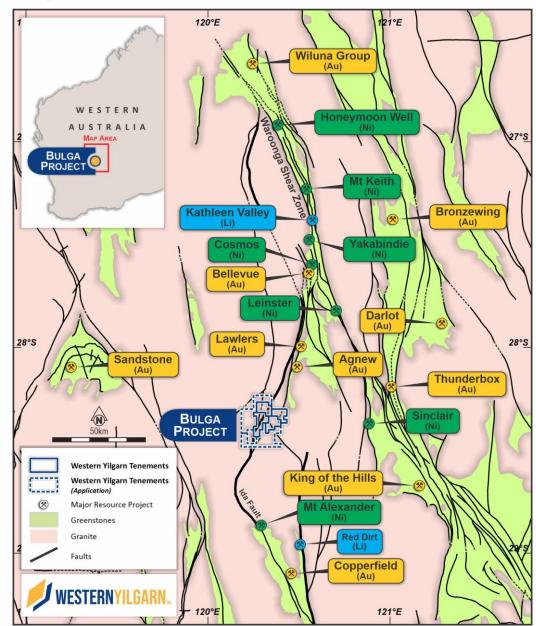
#### WYX's strategy is to invest, develop, vend or surrender

- 5 early-stage WA assets with significant upside for Ni-Cu-Co,
   Au and Li mineralisation
  - 1. Bulga Ni-Cu-Li-Au
  - 2. Julimar West Ni-Co-PGE
  - 3. Boodanoo Li-Ni
  - 4. Sylvania Li-Cu-Au
  - 5. Melbourne Cu-Au
- Low volume of shares on issue with minimal risk of dilution
- Strong portfolio of projects with strategy to maintain inventory
- Majors now targeting the Ida Province include Mineral Resources, Rio Tinto and Hancock Prospecting



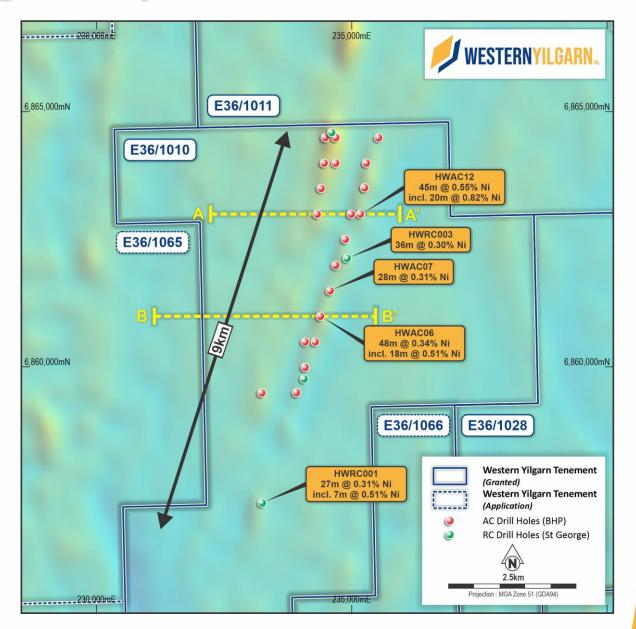


- Most advanced project in WYX portfolio
- Review of historical drilling results highlighted extensive nickel mineralisation
- Broad zones of nickel-cobalt mineralisation varying from 2m to 48m delineated by aircore and RC
- Mineralised horizons contain anomalous platinum and palladium credits
- Intercepts located over a 9km trend containing a highly fertile and unexplored ultramafic belt
- Company has expanded its tenement holding from 154km<sup>2</sup> to 477km<sup>2</sup>
- Currently infill drilling with 1338 holes on a 100m
   x 200m pattern



#### **Multi-Phase Drilling Program**

- Multiple targets confirmed:
  - Three LCT pegmatite targets
  - Five Ni-Cu-PGE targets
  - One lower order gold targets
- Phase 1 Auger drilling program targeted potential LCT pegmatites within a 7km by 2km anomaly
- Ni-Co-Cu target defined over 2km length coinciding with geophysics targets
- Phase 2 auger drilling geochemical program complete with over 2,000 samples at Intertek Laboratories
- Auger geochemistry programme continues
- Planning underway for RC drilling program





Significant results from historic drilling define exciting intercepts including:

#### • HWAC12:

45m @ 0.55% Ni, 229 ppm Co from 24m
 including 20m @ 0.83% Ni, 312 ppm Co from 24m

#### HWAC06:

48m @ 0.34% Ni, 174 ppm Co from 48m
 including 18m @ 0.51% Ni, 246 ppm Co from 48m

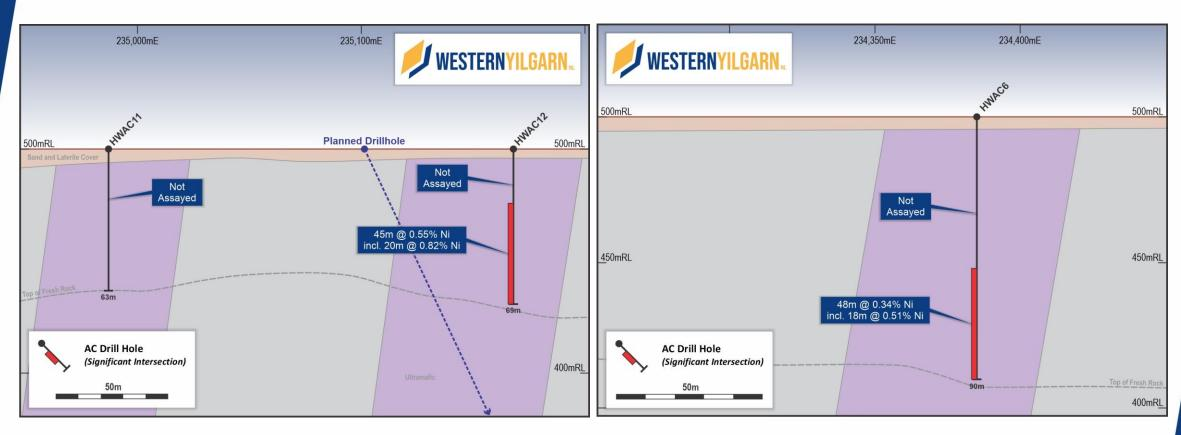
#### HWRC001:

27m @ 0.31% Ni, 177 ppm Co from 56m
 including 7m @ 0.51% Ni, 334 ppm Co from 56m



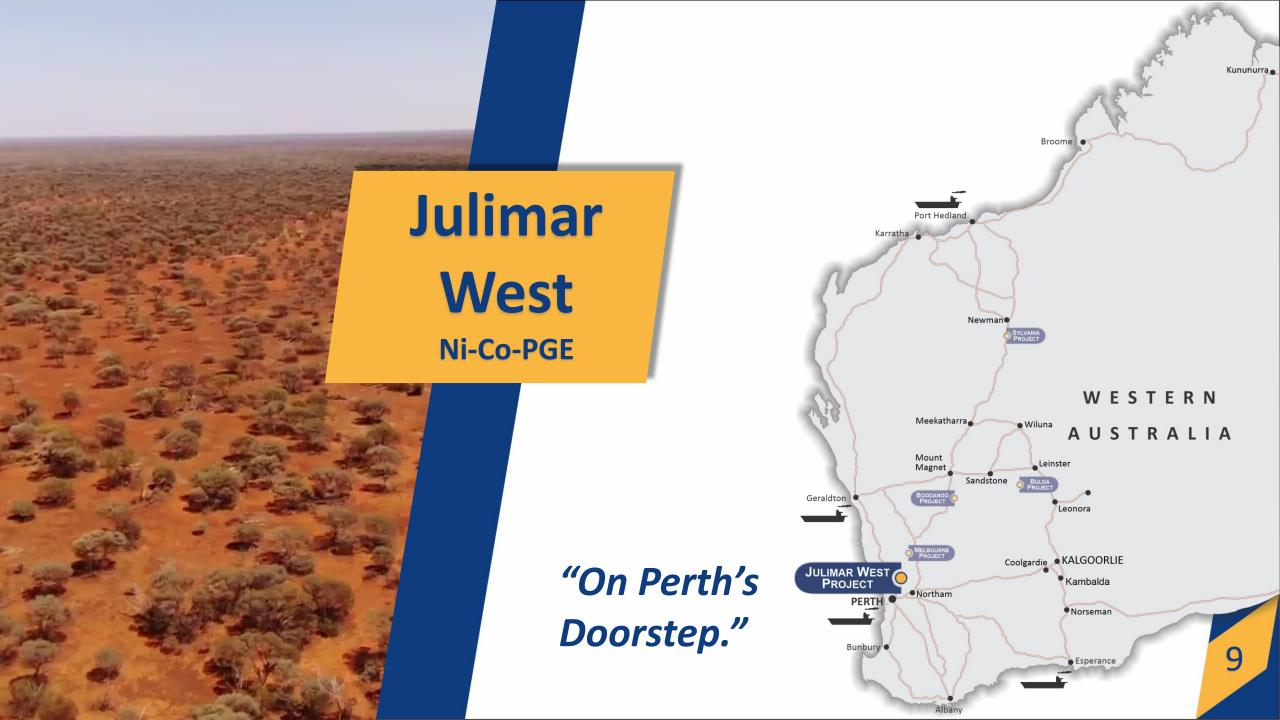






**Cross Sections** 

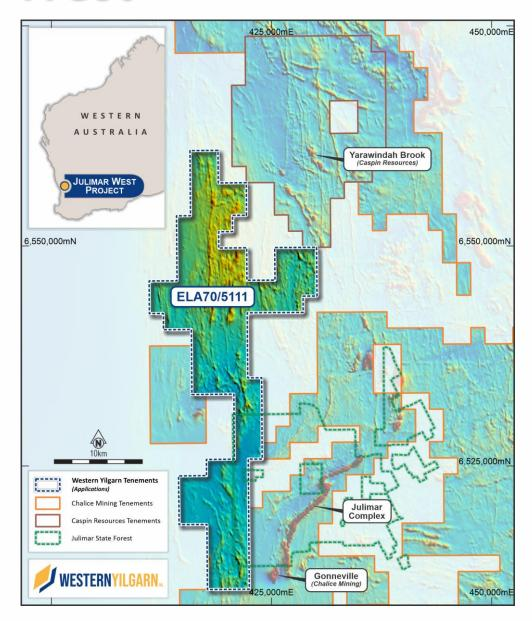




## Julimar West

#### Prime location close to a major discovery

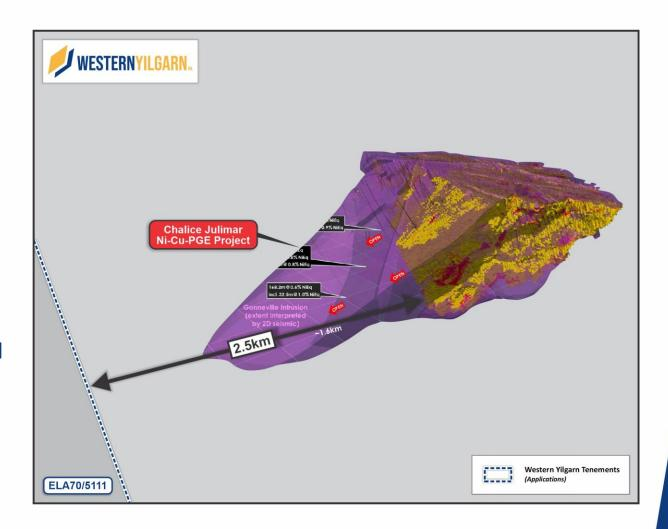
- Exploration program to commence following grant of ELAs
- 349km² project area within Darling Ranges, 75km from Perth
- Lease boundary 2.5km from Chalice Mining (ASX: CHN) Gonneville discovery
- Potential for Gonneville Intrusion continuing at depth into Julimar West
- Desktop review of historic data highlights multiple exciting targets



## **Julimar West**

#### **Desktop Review Completed**

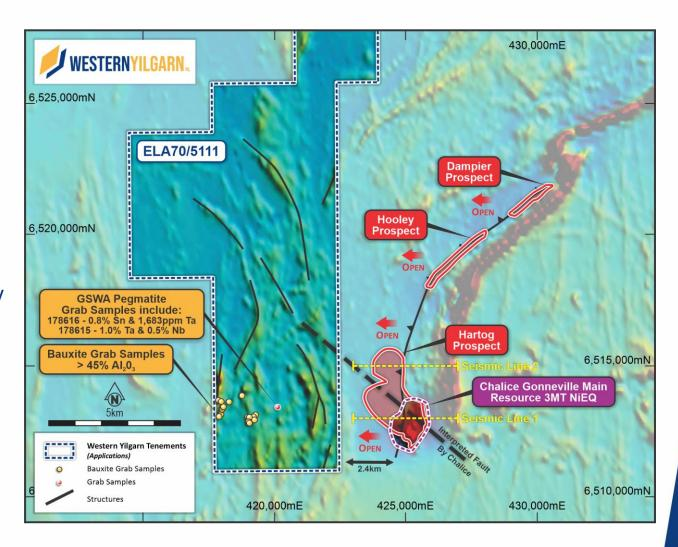
- Review included CHN announcements and WAMEX data from DMIRS
- Key targets defined include:
  - Potential for Gonneville Intrusion continuing at depth into Julimar West Project
  - Repetitions of Gonneville mineralisation interpreted in WYX ground
  - Mineralised pegmatites identified in field
  - GSWA grab samples returned significant
     Tin, Niobium and Tantalum results along
     with anomalous Lithium
  - Potential for gold in northern section




## **Julimar West**

#### **Upcoming Exploration Program**

- Staged program includes:
  - AEM 400m x 200m massive sulphide conductors
  - A first pass Soil or Auger Surface
     Geochemistry program on a regional
     400m by 100m
  - Geophysics: Magnetics, Gravity Survey and Potential Seismic survey
- Drilling to follow targets defined by above program
- Program subject to grant of Exploration Lease ELA 70/5111

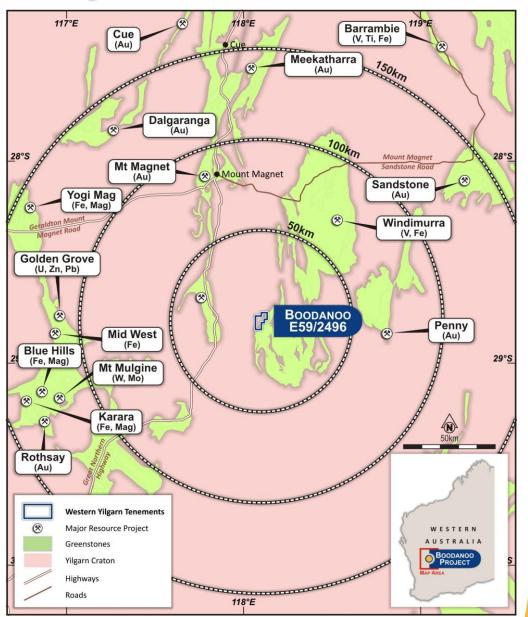




## **Boodanoo Project**

#### WYX second most explored project

- ~90km south of Mount Magnet comprising two granted exploration licences (E59/2496) for ~51km²
- Two-phase (519 holes) Auger Geochemistry program completed
- Multiple targets highlighted
  - Potential gold target associated with main North/South shear zone
  - Lithium bearing pegmatite target identified over a 3km x 2km anomaly



## **Boodanoo Project**

#### **Auger Geochemistry results**

- Two-phase, 519-hole auger program completed
- Assays confirm ~2km long Lithium Caesium Tantalum (LCT) target
- Holes located on 1,600m lines spaced
   100m apart
- Holes drilled between 2m and 10m in depth
- Results under further review prior to next phase of exploration
- Infill and extension auger geochemistry campaign planned




Figure 3. LCT Pegmatite target (Pathfinder elements)



## Sylvania Project

- Located in Tier 1 mining region of the Pilbara,
   Western Australia
- 370km² landholding comprises two non-contiguous leases Sylvania North and Sylvania South
- Site access finalised with Aboriginal custodians with excellent synergies developed
- Observation and stream sediment sampling completed at Sylvania South. Samples in Lab
- Low impact site activities completed in October
   2023
- Follow-up of historical exploration eagerly anticipated





## Sylvania Project

#### **Sampling Program – Sylvania South Project**

- WYX and Karlka Nyiyiparli Aboriginal Corp (KNAC) team completes observation and stream sediment sampling
- Collaborative partnership with KNAC expanded into field operations
- Excellent synergy with Traditional Owners
- 31 samples uplifted for assay giving 90% coverage of the permit
- Sylvania South (E52/4177) covers an area of 235km<sup>2</sup>







#### -ASX : WYX

## Management & Consultants



**Gavin Rutherford**General Manager



**Kevin Woodthorpe**Commercial Manager



Melissa Chapman
Joint Company Secretary



**Beau Nicholls**Principal Consultant



Stephen Sudgen
Geochemist



**Kim Frankcombe**Geophysicist



#### **GAVIN RUTHERFORD**

General Manager +61 8 6166 9107 ir@westernyilgarn.com.au

#### **BEN CREAGH**

Media & Investor Relations +61 (0) 417 464 233 benc@nwrcommunications.com.au

Subscribe to our mailing list at: westernyilgarn.com.au/

**ASX: WYX**