





Important Notice



Summary Information

This presentation has been prepared by Alto Metals Limited (the "Company"). This Presentation contains summary information about the Company and its activities which is current at the date of this Presentation. The information in this Presentation is of a general nature and does not purport to be complete nor does it contain all the information which a prospective investor may require in evaluating a possible investment in the Company or that would be required in a prospectus or product disclosure statement prepared in accordance with the requirements of the Corporations Act.

The historical information in this Presentation is, or is based upon, information that has been released to the Australian Securities Exchange (ASX). This Presentation should be read in conjunction with the Company's other periodic and continuous disclosure announcements lodged with the ASX, which are available at www.asx.com.au

Not an offer

This Presentation is not an offer or an invitation to acquire Shares or any other financial products and is not a prospectus, product disclosure statement or other offering document under Australian law (and will not be lodged with ASIC) or any other law. This Presentation is for information purposes only and is not an invitation or offer of securities for subscription, purchase or sale in any jurisdiction. It should not be considered as an inducement to make an invitation or offer with respect to the New Shares. No agreement to subscribe for securities in the Company will be entered into on the basis of this Presentation. This Presentation is provided on the basis that to the maximum extent permitted by law, neither the Company nor its officers, shareholders, related bodies corporate, partners, affiliates, employees, representatives and advisers make any representation or warranty (express or implied) as to the accuracy, reliability, relevance or completeness of the material contained in the document and nothing contained in the document is, or may be relied upon as a promise, representation or warranty, whether as to the past or the future. The Company hereby excludes all warranties that can be excluded by law. The information in this document does not take into account the objectives, financial situation or particular needs of any person. Nothing contained in this document constitutes investment, legal, tax or other advice.

Forward-looking statements

This document may contain certain forward-looking statements. Such statements are only predictions, based on certain assumptions and involve known and unknown risks, uncertainties and other factors, many of which are beyond the Company's control. Actual events or results may differ materially from the events or results expected or implied in any forward-looking statement. The inclusion of such statements should not be regarded as a representation, warranty or prediction with respect to the accuracy of the underlying assumptions or that any forward looking statements will be or are likely to be fulfilled. The Company undertakes no obligation to update any forward-looking statement to reflect events or circumstances after the date of this document (subject to legal disclosure requirements).

Mineral Resources

The references in this Presentation to Mineral Resource estimates for the Sandstone Gold Project were reported in accordance with Listing Rule 5.8 in the following announcements:

- a) "Significant increase in shallow gold resource at Sandstone Gold Project" dated 3 April 2023
- b) "Sandstone Mineral Resource increases to 635,000oz gold" dated 23 March2022;
- c) Indomitable: announcement titled "Maiden Gold Resource at Indomitable & Vanguard Camps, Sandstone WA" dated 25 September 2018; and
- d) Ladybird: announcement titled "Alto increases Total Mineral Resource Estimate to 290,000oz, Sandstone Gold Project" dated 11 June 2019.

The Company confirms that it is not aware of any new information or data that materially affects the information included in the previous market announcement noted above and that all material assumptions and technical parameters underpinning the Mineral Resource estimates in the previous market announcements continue to apply and have not materially changed.

Exploration Results

The references in this Presentation to Exploration Results for the Sandstone Gold Project were reported in accordance with Listing Rule 5.7 in the following announcements:

22 Jul-19, 16 Mar-20, 2 Apr-20, 22 Apr-20, 27 May-20, 29 Sep-20, 2 Oct-20, 5 Feb-21, 8 Mar-21, 13 Apr-21, 13 May-21, 2 Jun-21, 1 Jul-21, 2 Aug-21, 19 Aug-21, 25 Aug-21, 9 Sep-21, 5 Oct-21, 28 Oct-21, 4 Nov-21, 8 Dec-21, 17 Dec-21, 31 Jan-22, 14 Feb-22, 27 Apr-22, 18 May-22, 28 Jun-22, 14 Jul-22, 10-Aug-22, 31-Aug-22, 10-Oct-22, 20-Oct-22, 9 Nov-22, 24 Nov-22 20 Dec-22, 13 Feb-23, 3 April-23, 2 May-23, 18 May-23, 23 Jun-23, 4 Aug-23, 28 Aug-23, 19 Sep-23, 25 Oct-23, 20 Nov-23, 6 Dec-23.

The Company confirms that it is not aware of any new information or data that materially affects the information included in the previous market announcements noted above.



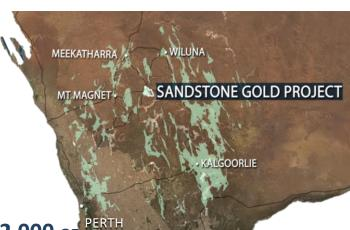
Unlocking the value of an entire gold field



Sandstone Gold Project, Western Australia



Strategic ground position of +740km² over the Sandstone Greenstone Belt, in Western Australia Surrounded by multi-Moz gold deposits and producing mines





Large and growing open-pitable gold resource.

Shallow, open-pit resource 17.6Mt @ 1.5 g/t gold for 832,000 oz

 Optimised within A\$2,500/oz pit-shell, captures 80% of the unconstrained MRE of 23.5Mt @ 1.4 g/t gold for 1.05Moz

- Shallow resource over 90% of the total ounces 150m from surface.
- Resources are <u>OPEN</u> at depth and along strike
- Excellent gold recoveries up to 98%

Sandstone Gold Project has produced over 1.3 Moz gold since the 1890's



Underexplored: Significant discovery potential remains.

Very limited drilling below 100m depth

- Multiple regional & historical targets
- Well funded + Ongoing Exploration Regional exploration commencing shortly.

Corporate Overview

Funded and tight register

Share price ¹	\$0.028
Shares on issue	722m
Market capitalisation (undiluted)	\$20m
Cash ²	\$3.5m
Debt	Nil
Enterprise value	\$16.5m
Mgt performance rights ³	18.3m
Ev / pit constrained resource oz	\$20/oz
Wind 15	
	Horizon Gold 9%
Top 20 hold ~61%	GS Group
~61%	8% on Selection 3%

3. Management Performance Rights – 1.5Moz (9m) and Feasibility Study (9m)

Board and management team with a proven track record of discoveries and success

Mark Connelly, Non-executive Chairman

Corporate +30 years exp. Chairman of Calidus, Chesser. Previously Chairman of West African Resources and MD & CEO of Papillion acquired by B2 Gold

Matthew Bowles, Managing Director

Corporate finance / resource exec. +25 years exp. Previously Rio Tinto, EY M&A, Chief Development Gryphon Minerals

Richard Monti, Non-executive Director

Geologist, Corporate +30 years exp. Previously Anaconda Nickel, MD Azimuth

Ed Baltis, Consultant

Targeting specialist with +25 year's exp. across Africa and Australia. Previously held a number of senior exploration roles with Gold Fields Ltd and involved numerous significant discoveries including 1.3 Moz Invincible at St Ives.

Barry Bourne, Consultant

Senior geophysicist/geologist with +25 year's exploration experience across various minerals in Africa, Australasia, Americas and Europe. Has previously held a number of senior executive technical roles incl. 12 years with Barrick.



Broker Coverage







2023 Updated MRE Highlights



A robust, open-pit gold resource that remains open along strike and at depth

Total Indicated & Inferred

Open-Pit Gold Resource

832_{koz}

@ 1.5 g/t gold

Optimised and Pit constrained
A\$2,500/oz using a 0.5 g/t cut off

Unconstrained MRE

1.05_{Moz}

@ 1.4 g/t gold

Total Resources incl. classified material outside the optimized pit-shells Using a 0.5 g/t cut off

Shallow Mineral Resources

Open from surface

90 % of the MRE is within top 150m

Resource are **OPEN along strike**and untested at depth.

Major Gold Corridor

.20km

Numerous deposits and targets hosted with a major NW/SE trending corridor **Excellent Metallurgy**

up to 98% gold recoveries in fresh

Avg. 93% across oxide and transitional

Dominant Landholding over an historic gold field

 740_{km^2}

Covers the majority of the Sandstone Greenstone which hosts multiple historic mines and a plethora of targets

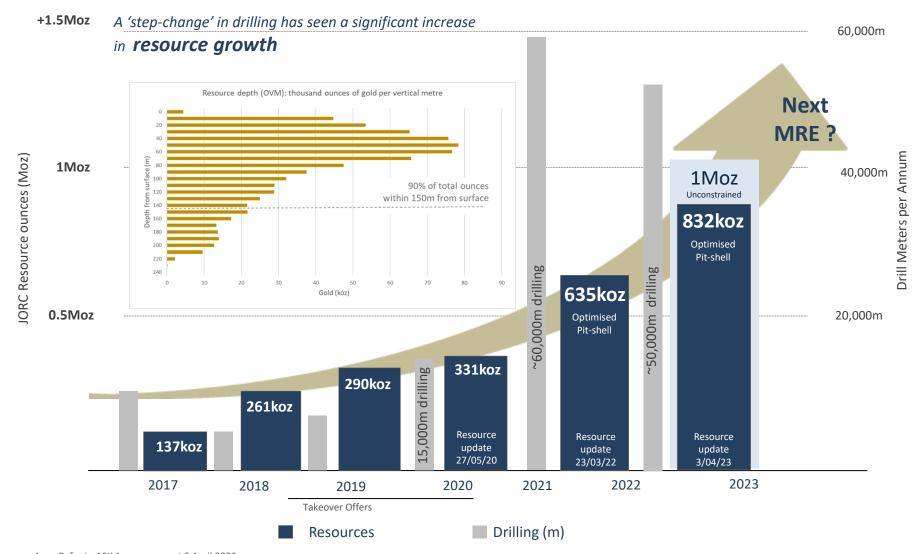
^{1.} Refer to ASX Announcement 3 April 2023 (MRE)

^{2.} Refer to ASX Announcements 23 March 2022 and 2 October 2020 (Metallurgy)

A Growing Shallow Gold Resource



Drilling focused on adding quality shallow ounces – depth potential yet to be tested...



Recent Exploration Highlights



2023 program has delivered some of the highest grade gold results to date from Indomitable

- Near surface, high-grade oxide results Indomitable hosted within a 20km gold corridor
 - o **16m @ 13.1 g/t gold** fr 19m, incl **3m @ 62.2 g/t gold** fr 29m (SRC918)
 - o **16m @ 7.2 g/t gold** from 65m, incl. **4m @ 24.2 g/t gold** from 74m (SRC928)
 - O 25m @ 7.5 g/t gold from 41m, incl 6m @ 22.3 g/t gold from 56m (SRC853)
 - 80m @ 1.6 g/t gold from 21m, incl 10m @ 5.2 g/t gold from 43m (SRC808)
 - 15m @ 2.8 g/t gold from 44m, incl 3m @ 12.4 g/t gold from 45m (SRC826)
- 2 Continuity of thick, high-grade gold at +3km Lords granodiorite
 - o **67m @ 2.3 g/t gold** from 172m, incl. **6m @ 5.4 g/t gold** from 179m (SRC576)
 - O 45m @ 3.2 g/t gold from 161m, incl. 5m @ 17.0 g/t gold from 162m (SRC432)
 - o **91m @ 2.8 g/t gold** from 56m, incl. **27m @ 5.1 g/t gold** from 72m (SRC257)



Located in a world class gold address



Surrounded by multi-million ounce gold deposits and operating mines



Western Australia – one of the best mining jurisdictions

Rated #2 in Fraser Institute
 2022 World Mining Investment
 Attractiveness Index

Major orogenic gold field

- +740km² Greenstone Belt
- 100% tenement ownership
- Granted Mining Leases
- Historical Production +1.3Moz

Excellent infrastructure

- Sealed highway to project
- Mobile coverage
- Local airstrip
- NGI interconnecting gas pipeline (under construction)



An Underexplored Greenstone Belt

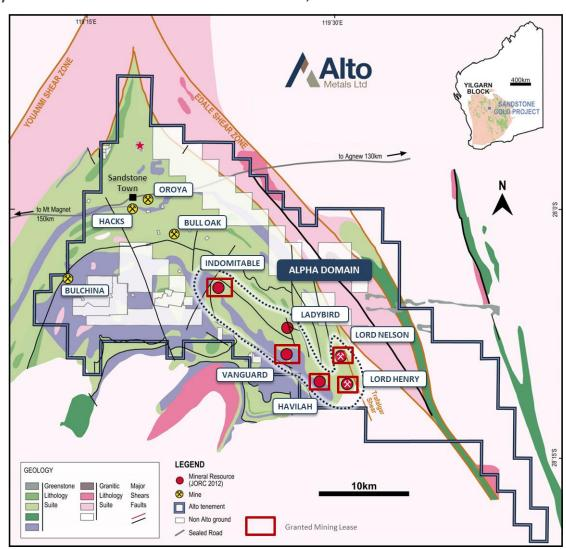
Dominant +740km² over the majority of the Sandstone Greenstone Belt, Western Australia

Sandstone Greenstone Belt

- Located between the major Edale and Youanmi Shear Zones
- Greenstones and major structural systems are highly prospective
- Previous exploration focused on oxide material
- Multiple historic pits and drill targets

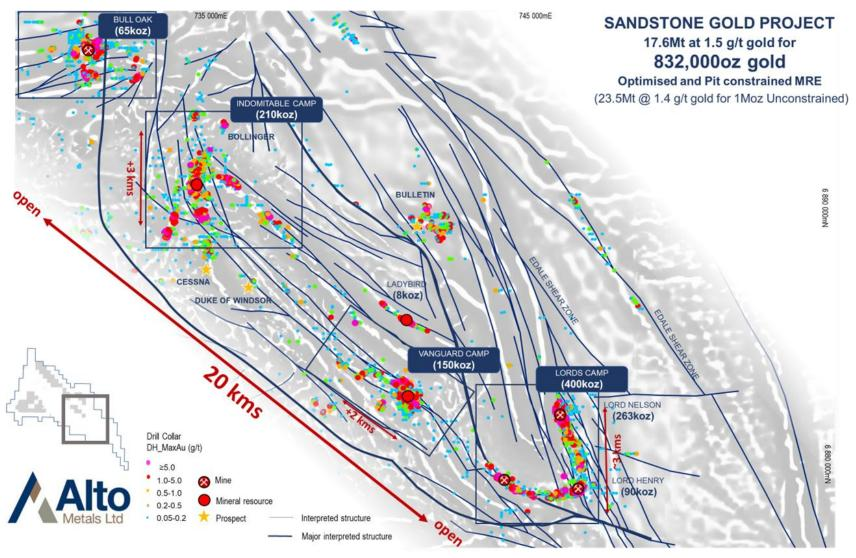
Alto's Focused Exploration Strategy – Alpha Domain

- 20km long gold corridor
- Hosts current resource
- Resources are open
- Granted mining leases
- Focus on extensions of known gold mineralisation



Alpha Domain – 20km long gold corridor

A large NW trending corridor hosting multiple regional gold deposits and targets



Lords Camp



A 3km long granodiorite hosting two historic, shallow, high-grade oxide mines

Lord Nelson mineralisation below the pit

- **67m @ 2.3 g/t gold** from 172m
- **48m @ 3.4 g/t gold** from 214m
- **45m @ 3.2 g/t gold** from 161m
- **36m @ 2.0 g/t gold** from 203m
- **16m @ 5.2 g/t gold** from 240m
- **17m @ 3.5 g/t gold** from 200m

Orion lode - 200m south of Lord Nelson

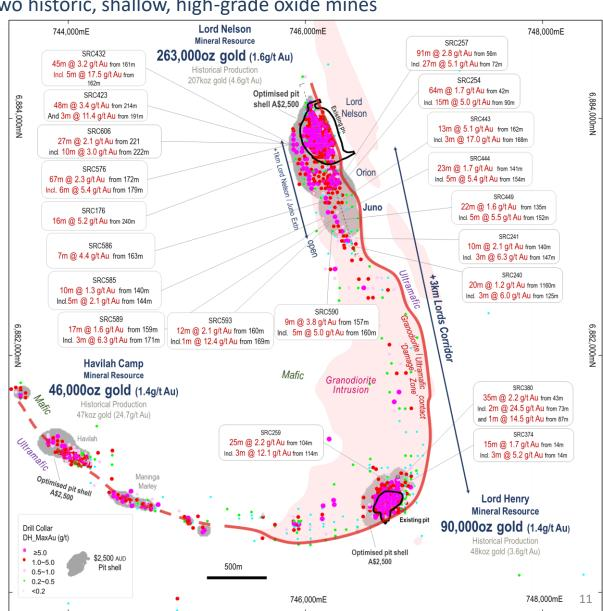
- **91m @ 2.8 g/t gold** from 56m
- **64m @ 1.7 g/t gold** from 44m
- **29m @ 3.5 g/t gold** from 49m

Juno lode - 400m south of Lord Nelson

- **13m @ 5.1 g/t gold** from 162m
- 23m @ 1.7 g/t gold from 141m
- 22m @ 1.6 g/t gold from 135m

Central Zone

• 20m @ 1.2 g/t gold from 116m

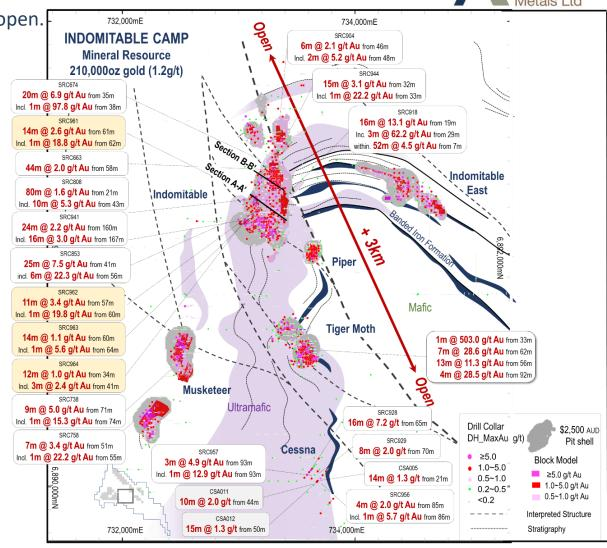


Indomitable – a large and growing gold system



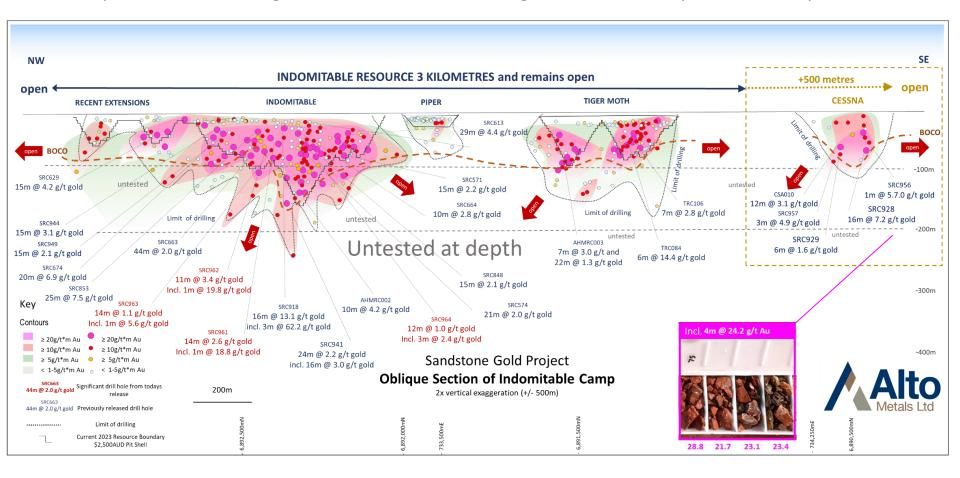
Defined over +3kms and remains open.

- Updated Mineral Resource Estimate
 5.4Mt @ 1.2g/t gold for 210,000oz
- +3 km long x 1 km wide gold trend within a larger +20 km gold corridor
- Major NW trending structure, <u>open</u> from surface and down plunge
- Recent drill results incl.
 - **16m @ 13.1 g/t gold** from 19m
 - **16m @ 7.2 g/t gold** from 65m
 - **25m @ 7.5 g/t gold** from 41m
 - **80m @ 1.6 g/t gold** from 21m
 - **13m @ 4.6 g/t gold** from 24m
 - **15m @ 4.2 g/t gold** from 30m
 - **44m @ 2.0 g/t gold** from 58m
 - **29m @ 4.4 g/t gold** from 29m



Indomitable – a significant oxide footprint

Wide spread near-surface gold mineralisation is a strong indication of the potential at depth

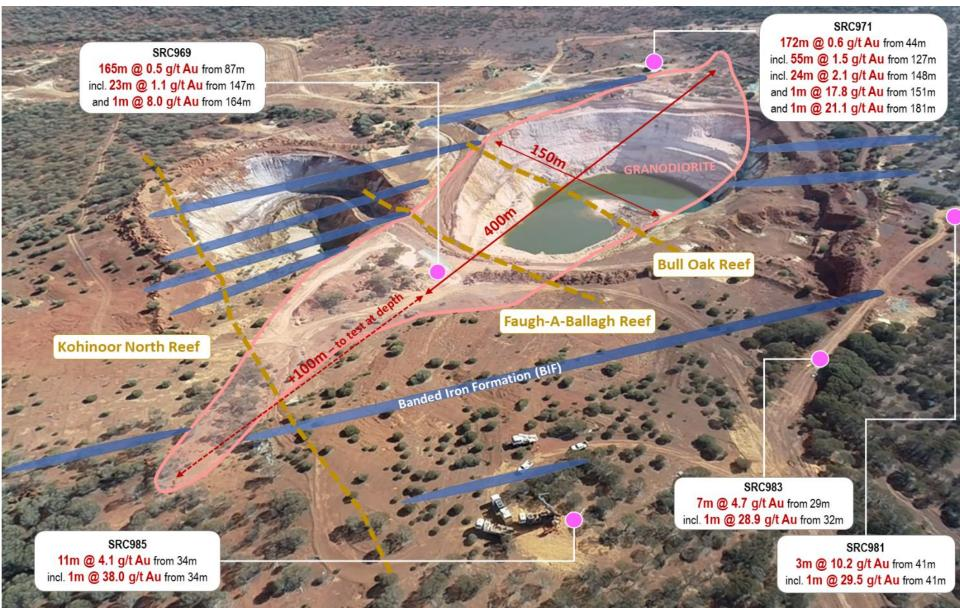


"Indomitable has a very large oxide footprint, which is often the key to finding much larger high-grade gold deposits at depth"

Bull Oak Mine – Another Lord?



Multiple stacked lodes within a granodiorite



Bull Oak Mine – Another Lord?



Multiple stacked lodes within a granodiorite

SRC971 was drilled in the north-east part of the deposit near the interpreted margin of the granodiorite. The drilling passed through the oxide zone and intersected mafic rocks and a wide interval of banded-iron-formation (BIF) intermixed with granodiorite, interpreted to be the contact of the Bull Oak intrusive

Significant assay results include:

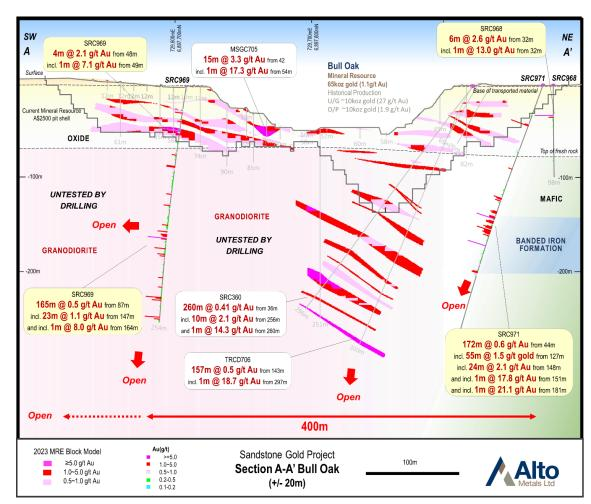
55m @ 1.5 g/t gold from 127m, incl.

24m @ 2.1 g/t gold from 148m, incl.

1m @ 17.8 g/t gold from 151m, and.

1m @ 21.1 g/t gold from 181m

within an overall intercept of 172m @ 0.64 g/t gold from 44m (SRC971)

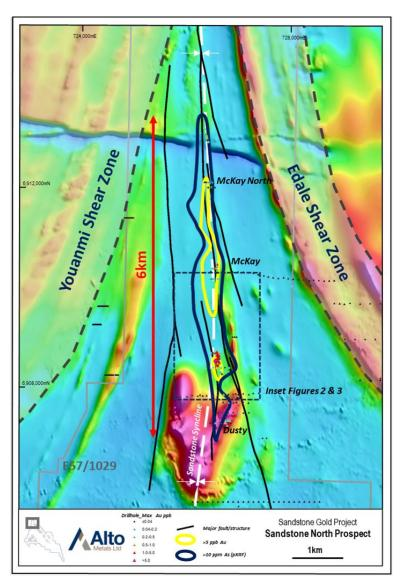


The style of mineralisation at Bull Oak appears to be similar to that observed at Lord Henry, with multiple stacked lodes within the granodiorite.

Sandstone North – 6km Long Regional Gold Target Alto

Low-cost regional exploration is continuing to deliver

- Major new 6 kilometre long gold and pathfinder anomaly identified from surface soil samples at Sandstone North.
- The location of the anomaly correlates with a major north-south trending interpreted shear zone along a regional fold axis, in a similar position along strike to the high-grade Sandstone North prospect.
- The gold anomaly is coincident with elevated levels of Arsenic (As) and Lead (Pb), which are pathfinder elements associated with orogenic gold mineralisation and conform to the interpreted structural controls and geological models of the known mineralisation in the area.
- Limited previous drilling at Sandstone North has returned multiple high-grade results



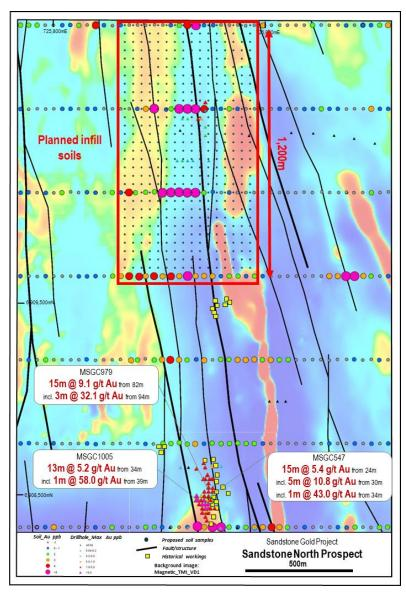
Sandstone North – Infill soils program



Low-cost regional exploration is continuing to deliver

- Strongest gold response occurs across two adjacent lines in a favourable lithological and structural location similar to known gold mineralisation defined by drilling.
- Infill soils over an initial 1,200 x 600m target area on 40m spacing about to commence to refine the target area prior to drilling.





Sandstone North – High-Grade Gold Target



Limited historical drilling has returned multiple high-grade gold results

Limited previous drilling at Sandstone North has returned multiple high-grade results incl.:

• 15m @ 9.1 g/t gold from 82m

incl. **3m @ 32.1 g/t** gold from 94m (eoh)

• 13m @ 5.2 g/t gold from 34m

incl. **1m @ 58.0 g/t** gold from 39m

15m @ 5.4 g/t gold from 24m

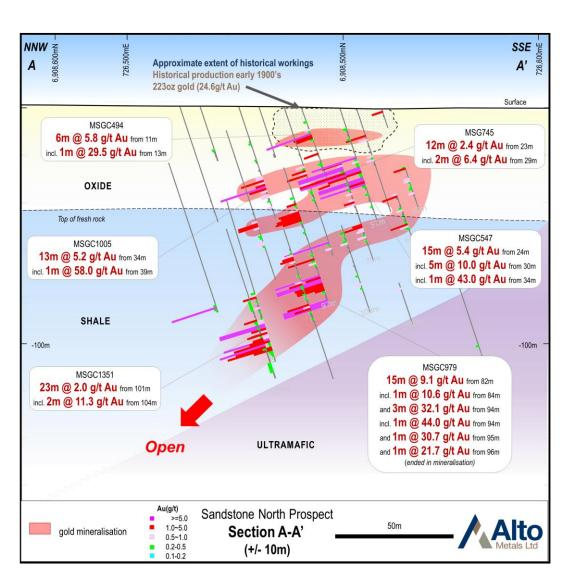
incl. **5m @ 10.8 g/t** gold from 30m

• 23m @ 2.0 g/t gold from 101m

incl. **2m @ 11.3 g/t gold** from 104m

Mineralisation remains open along strike and down plunge, with the vast majority of the overall 6km target remaining undrilled.

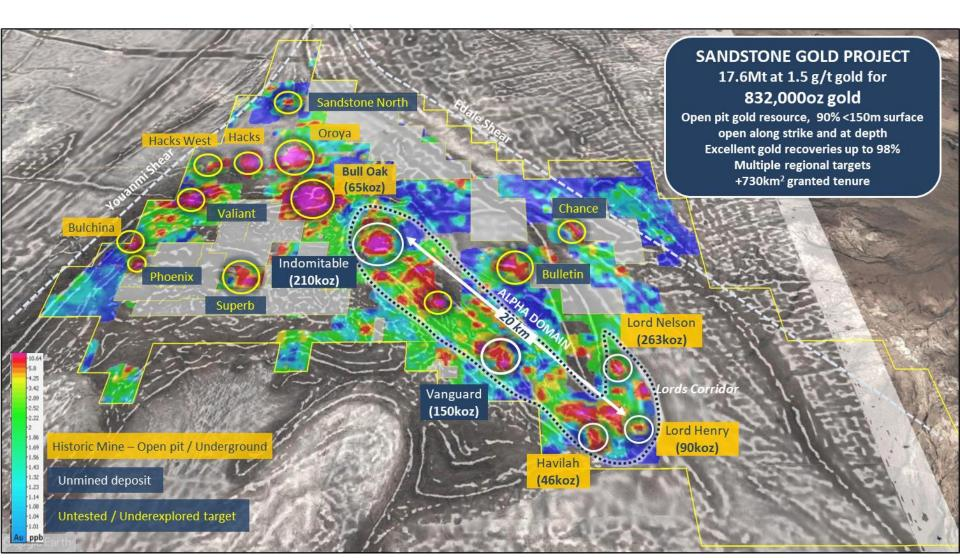
Mineralisation style and geological setting, with gold mineralisation hosted within sulphidic quartz veins in sediments, close to an ultramafic contact.



Multiple regional targets, remain to be tested



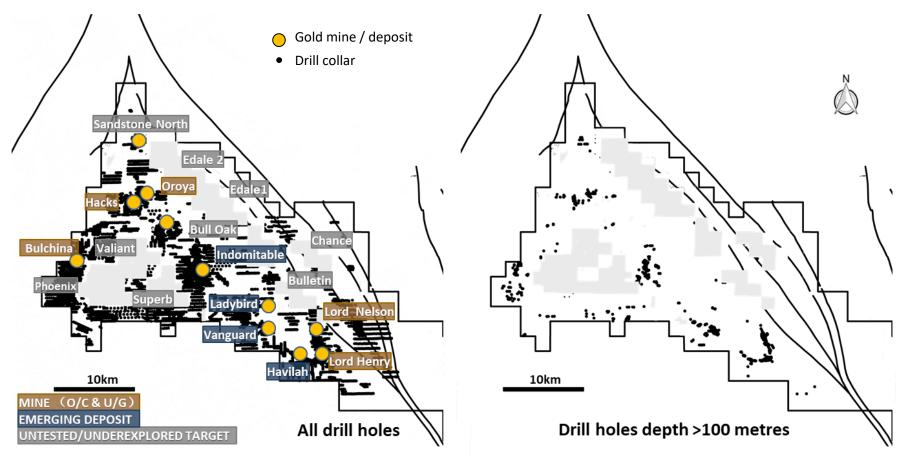
Significant pipeline of untested/underexplored targets outside the Alpha Domain



Historical drilling just scratched the surface...



Majority of historical drilling was less than 100m depth



- Historical drilling (pre 2010) average drill depth
- RAB/AC = 36 metres
- RC = 41 metres

Why Alto?

Unlocking the value of an entire Western Australian gold field



Advanced Gold Explorer in Western Australia.

a Tier One Mining Jurisdiction



Dominant land position ~740km² over a historic gold field in WA. Historic production of over 1.3Moz



Large and growing open-pitable gold resource.

Resources are open and defined along a 20km long gold corridor



Underexplored: Significant discovery potential remains.

Limited drilling >100m depth, multiple regional & historical targets



Low-cost regional exploration underway – ongoing newsflow.

Systematic exploration driving growth



Alto offers exposure to the significant exploration and growth potential of a historic and underexplored Archean greenstone belt

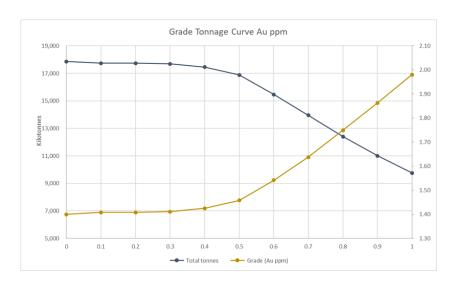
Interim Resource Update – April 2023

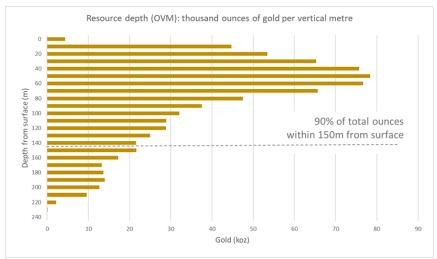


Optimised, pit-shell constrained MRE

Mineral Resource Estimate for the Sandstone Gold Project as at April 2023									
Classification	Cut-off grade (g/t gold)	Tonnes (Mt)	Grade (g/t gold)	Contained gold (koz)					
Total Indicated	0.5	4.3	1.6	226					
Total Inferred	0.5	13.3	1.4	606					
TOTAL	0.5	17.6	1.5	832					

Updated Mineral Resources reported at a cut-off grade of 0.5 g/t gold within the optimised pit-shell. Minor discrepancies may occur due to rounding of significant figures.





Interim Resource Update – April 2023



Optimised, pit-shell constrained MRE

Mineral Resource Estimate for the Sandstone Project - April 2023										
		Indicated			Inferred			TOTAL		
Dunamant Cut Off	Tonnes	Grade	Gold Ounces	Tonnes	Grade	Gold Ounces	Tonnes	Grade	Gold Ounces	
Prospect	Prospect Cut-Off	(Mt)	(g/t)	(koz)	(Mt)	(g/t)	(koz)	(Mt)	(g/t)	(koz)
Lord Nelson	0.5	1.5	2.1	100	3.5	1.4	163	5.0	1.6	263
Lord Henry	0.5	1.6	1.5	77	0.3	1.2	13	1.9	1.4	90
Havilah Camp	0.5				1.0	1.5	46	1.0	1.5	46
Vanguard Camp	0.5	0.4	2.0	26	1.9	1.6	124	2.3	2.0	150
Indomitable Camp	0.5	8.0	0.9	23	4.6	1.1	187	5.4	1.2	210
Bull Oak	0.5				1.9	1.1	65	1.9	1.1	65
Ladybird	0.5				0.1	1.9	8	0.1	1.9	8
Total		4.3	1.6	226	13.3	1.4	606	17.6	1.5	832

Updated Mineral Resources reported at a cut-off grade of 0.5 g/t gold and are constrained within a A\$2,500/oz optimised pit shells based on mining parameters and operating costs typical for Australian open pit extraction deposits of a similar scale and geology. Mineral Resources for Lord Henry, Vanguard Camp, Havilah Camp, Piper, Tiger Moth and Ladybird deposits have not been updated. Minor discrepancies may occur due to rounding of appropriate significant figures.

The references in this presentation to Mineral Resource estimates for the Sandstone Gold Project were reported in accordance with Listing Rule 5.8 in the following announcements:

- (a): Lord Nelson, Indomitable Camp, Bull Oak: announcement titled: "Significant increase in shallow gold resources at Sandstone Gold Project" 3 Apr 2023;
- (b): Indomitable & Vanguard Camp: announcement titled: "Maiden Gold Resource at Indomitable & Vanguard Camps, Sandstone WA" 25 Sep 2018;
- (c): Havilah & Ladybird: announcement titled: "Alto increases Total Mineral Resource Estimate to 290,000oz, Sandstone Gold Project" 11 June 2019; and
- (d): Lord Henry, Lord Nelson, Vanguard Camp & Havilah Camp: announcement titled: "Sandstone Mineral Resource increased to 635,000oz of gold" 23 March 2022.

The Company confirms that it is not aware of any new information or data that materially affects the information included in the previous market announcement noted above and that all material assumptions and technical parameters underpinning the Mineral Resource estimates in the previous market announcement continue to apply and have not materially changed.

Unconstrained MRE

Unconstrained classified material for the Sandstone Project by deposit - April 2023										
		Indicated			Inferred			TOTAL		
Prospect Cut-Off	Cut Off	Tonnes	Grade	Gold Ounces	Tonnes	Grade	Gold Ounces	Tonnes	Grade	Gold Ounces
	(Mt)	(g/t)	(koz)	(Mt)	(g/t)	(koz)	(Mt)	(g/t)	(koz)	
Lord Nelson	0.5	1.5	2.1	100	4.1	1.4	191	5.6	1.6	291
Lord Henry	0.5	1.6	1.5	78	0.6	1.1	20	2.2	1.4	98
Havilah Camp	0.5				1.2	1.3	54	1.2	1.3	54
Vanguard Camp	0.5	0.4	2.0	26	3.4	1.4	191	3.8	1.5	217
Indomitable Camp	0.5	8.0	0.9	23	7.3	0.9	265	8.1	0.9	288
Bull Oak	0.5				2.5	1.1	90	2.5	1.1	90
Ladybird	0.5				0.1	1.9	8	0.1	1.9	8
Total		4.3	1.6	227	19.2	1.3	819	23.5	1.4	1,046

Reported at a cut-off grade of 0.5 g/t gold. Mineral Resources for Lord Henry, Vanguard Camp, Havilah Camp, Piper, Tiger Moth and Ladybird deposits have not been updated. Minor discrepancies may occur due to rounding of appropriate significant figures.





Level 2, 12-14 Thelma Street, West Perth WA | T: +61 8 9381 2808 E: admin@altometals.com.au | W: altometals.com.au



