

### Australian Securities Exchange Announcement

### 20 February 2024

King River Resources Ltd (ASX:KRR) is pleased to provide an update on its drilling plans for 2024 as well as to announce new geophysical targets at the Langrenus area (previously referred to as Lonestar trend).

Last year, KRR allocated a \$2M drill budget to follow up on targets generated from its extensive 2023 geophysics programme including targets at the Tennant Creek East, Rover East, Kurundi and Barkly Projects which are along strike of geophysical and geological trends associated with known deposits of high-grade copper and gold including Rover, Bluebird and Mauretania.

RC Drilling is planned to commence next week, with the first phase focusing on Tennant Creek East. Three main areas will be tested starting at the Commitment area (4 RC holes planned for 800m), followed by the Langrenus area (10 holes for 1,500m), then at the Providence area to follow up on last year's drilling which discovered ironstone, alteration and structure associated with gravity and dipole-dipole induced polarization (DDIP) anomalies with assays results from the 1,700 samples still pending (ASX: KRR 18/12/2023).

Further drilling phases will be completed at the other project areas during the year as interpretation of the 2023 geophysical results continues.

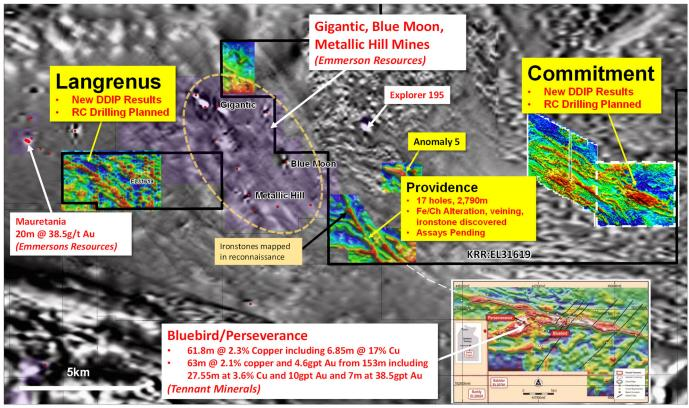


Figure 1: Location of Commitment and Langrenus in relation to Gigantic/Metallic Hill deposits, Mauretania and Tennant Minerals Bluebird-deposit. Magnetics (black and white) and gravity (coloured), insert is Tennant Minerals Gravity map.

#### Commitment

Commitment is situated 4km north west of Tennant Minerals Bluebird deposit where recent results returned a diamond drill intersection of 61.8m @ 2.3% Copper intersection including 6.85m @ 17% Cu (Massive Sulphide Zone) – (ASX:TMS 12/2/24) and previous best results included 63m @ 2.1% copper and 4.6gpt Au from 153m including 27.55m at 3.6% Cu and 10gpt Au and 7m at 38.5gpt Au (ASX:TMS 17/8/22).



Drilling at Commitment will target new geophysical targets based on DDIP, gravity and magnetics (KRR ASX 18/12/23) associated with geochemically anomalous ironstone discovered in 2020.

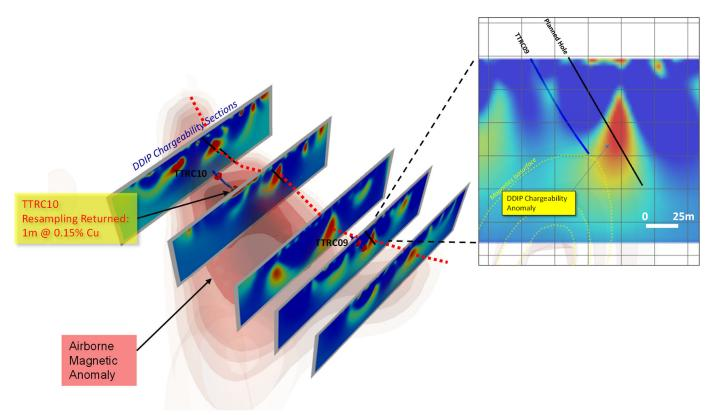


Figure 2: DDIP lines across the Commitment airborne Magnetic anomaly where geochemicaly anomalous ironstones were intersected in previous RC holes. Proposed holes shown as black lines (final hole positions may change), previous drilling shown as blue lines.

#### Langrenus (previously Lone Star Trend)

The Langrenus target area is situated 700m along strike of the Hopeful Star historic workings and 1km along strike of the Mauretania prospect where Emmerson returned best drill result of 20m @ 38.5g/t Au in a diamond drill hole. Resource figures for Mauretania have been reported at 256,216t at 3.5g/t Au for 28,974oz Au (ASX: ERM 6/4/22) and are said to remain open and unexplored at depth. This Mauretania – Hopeful Star trend extends onto EL31619 and can be seen in detailed gravity and magnetic work by KRR (Figure 3).

Twelve DDIP sections were completed along this trend, during KRR's 2023 geophysical programme, with results complimenting the previous gravity and magnetic targets in this area.

Three priority target areas have been identified for drill testing (Figure 3 and 4) with a total of 8 holes for 1,500m proposed:

- Target 1: This target is only 700m from the Hopeful Star historical mine on the Mauretania trend. DDIP work in 2023 identified a continuous chargeability anomaly parallel to the mineralised trend. Previous drilling by KRR is to the north of this anomaly did not test this newly identified target.
- Target 2: A DDIP chargeability anomaly coincident with a significant gravity anomaly down plunge of previous KRR drill hole TTRC049 which intersected a broad geochemically anomalous zone of fracturing, veining and iron stone alteration including a narrow zone (<1m) of magnetite ironstone.



• Target 3: A Coincident DDIP chargeability and gravity anomaly close to the intersection of two NE gravity trends.

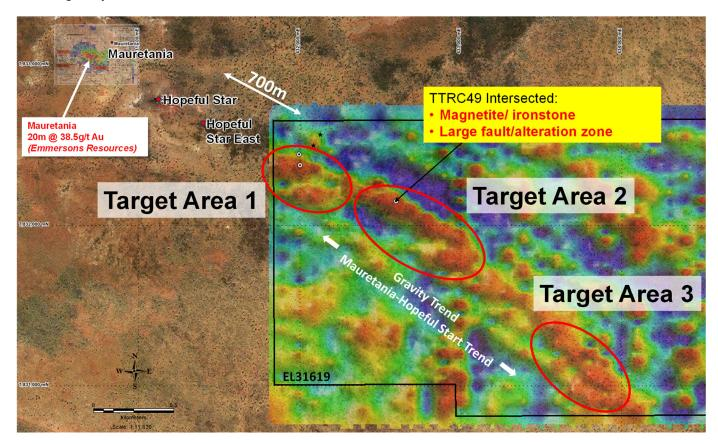


Figure 3: Mauretania/Hopeful Star trend into KRR's EL31619 at Langrenus, 3 main target areas with 3D inserts showing DDIP anomalies and gravity anomalies, translucent geophysical image is 1vd gravity.

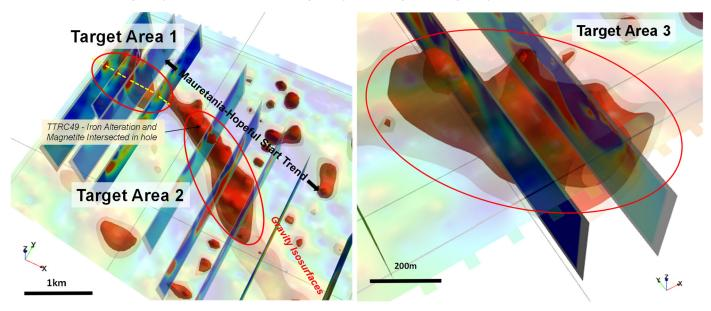


Figure 4: 3D view of DDIP sections at Langrenus. Red isosurfaces – gravity; coloured cross sections - DDIP chargeability; transparent surface - 1vd gravity image.



#### Conclusions

KRR expects to generate further drill targets as the processing and interpretation of the 2023 geophysical results continues for the remaining project areas and the market will be updated on these progressively. As priority targets are generated further drilling will be proposed with a total of 13,500m of RC drilling to be allocated to priority targets for 2024.

The KRR 2023 Geophysical program and location of the Providence, Langrenus and Commitment projects are summarised below in Figure 6:

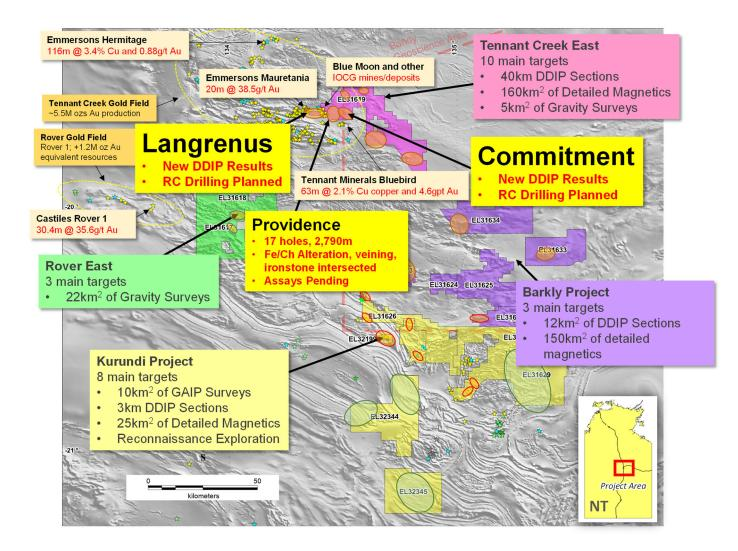


Figure 5: 2023 Geophysical Exploration Programme Completed for Tennant Creek Projects.

This announcement was authorised by the Chairman of the Company.

#### **Anthony Barton**

Chairman King River Resources Limited Email: info@kingriverresources.com.au Phone: +61 8 92218055



#### **Competent Persons Statement**

The Australasian Code for Reporting of Exploration Results, Mineral Resources and Ore Reserves (the 'JORC Code') sets out minimum standards, recommendations and guidelines for Public Reporting in Australasia of Exploration Results, Mineral Resources and Ore Reserves.

The information in this report that relates to Exploration Results is based on information compiled by Ken Rogers and Andrew Chapman and fairly represents this information. Mr. Rogers is the Chief Geologist and an employee of the Company, and a member of both the Australian Institute of Geoscientists (AIG) and The Institute of Materials Minerals and Mining (IMMM), and a Chartered Engineer of the IMMM. Mr. Chapman is a Consulting Geologist contracted with the Company and a member of the Australian Institute of Geoscientists (AIG). Mr. Rogers has sufficient experience of relevance to the styles of mineralisation and the types of deposits under consideration, and to the activities undertaken, to qualify as a Competent Person as defined in the 2012 Edition of the Joint Ore Reserves Committee (JORC) Australasian Code for Reporting of Exploration Results, Mineral Resources and Ore Reserves. Mr Chapman and Mr. Rogers consent to the inclusion in this report of the matters based on information in the form and context in which it appears.



254 Adelaide Tce Perth WA 6000

PO Box Z5518, Perth WA 6831

PHONE: +61 (0)8 9221 8055 FAX: +61 (0)8 9325 8088 WEB: www.kingriverresources.com.au



# TABLE 1NT TENEMENTS TREASURE CREEK PTY LTD(wholly-owned subsidiary of King River Resources Limited)

Tenement	Project	Ownership	Comment
EL31617		100%	
EL31618		100%	
EL31619		100%	
EL31623		100%	
EL31624		100%	
EL31625		100%	
EL31626		100%	
EL31627		100%	
EL31628	Tennant Creek	100%	
EL31629		100%	
EL31633		100%	
EL31634		100%	
EL32199		100%	
EL32200		100%	
EL32344		100%	
EL32345		100%	
MLC629		100%	
ML32745		100%	Application

Note:

EL = Exploration Licence (granted)



Appendix 1: King River Resources Limited JORC 2012 Table 1 The following section is provided to ensure compliance with the JORC (2012) requirements for the reporting of exploration results: SECTION 1 : SAMPLING TECHNIQUES AND DATA

Criteria	JORC Code explanation	Commentary			
Sampling Techniques	Nature and quality of sampling (e.g. cut channels, random chips, or specific specialised industry standard measurement tools appropriate to the minerals under investigation, such as down hole gamma sondes, or handheld XRF instruments, etc.). These examples should not be taken as limiting the broad meaning of sampling.		•	•	nt drilling at Providence and the nus (previously called Lone Star
Sampling       Include reference to measures taken to ensure sample representivity         Techniques       and the appropriate calibration of any measurement tools or systems         (continued)       used.         Aspects of the determination of mineralisation that are Material to the Public Report.         In cases where 'industry standard' work has been done this would be relevant to a public Report.	Geophysical field data is collected by the contracted survey companies then reviewed by their geophysicist before submitted to geophysical consultants employed by KRR - Core Geophysics – for further review, this review work is ongoing during the survey and also after the survey for final processing.				
	where there is coarse gold that has inherent sampling problems. Unusual commodities or mineralisation types (e.g. submarine nodules)	IP Geophysics was c	collected by Core Geo	physics using the follo	owing equipment:
	may warrant disclosure of detailed information.	ltem	Make / Model	Specifications	
		IP Transmitter	5kW GDD	Power: 5kW Max Voltage: 2,400V Max Current: 20A	
		IP Receiver	Smart EM24	Channels: 8/16	
		Receiver Cables	Multicore cable, inline connection and electrode take outs	Conductors: 5 x 0.2mm <sup>2</sup>	_
		Current Transmission Wire	Single core double insulated rubber flexible	Conductor Area: 4mm <sup>2</sup> Conductor: single, flexible Insulation: 1.3mm Current Rating: 55A	-
		Potential Electrodes	T+R Fatboy 3A	CuSO4 porous pots	
		<ul> <li>A total of 11</li> <li>Array Type:</li> <li>Receiver Di</li> <li>Receiver State</li> <li>Receiver Ling</li> </ul>		ed with the specificatio	the project during May 2023. ons summarised below.

## KING RIVER RESOURCES LIMITED

Criteria	JORC Code explanation	Commentary
		<ul> <li>Transmitter Station Spacing: 50 m</li> <li>Tx/Tx Line Spacing: 200m</li> <li>Line Direction: various</li> <li>Transmitter Frequency: 0.125Hz (2 sec time base)</li> </ul>
		Current RC Programme
		RC Sampling: All samples from the RC drilling are taken as 1m samples. Samples are sent to NAL Laboratory in Pine Creek for assaying.
		Appropriate QAQC samples (standards, blanks and duplicates) are inserted into the sequences as per industry best practice. Samples are collected using cone or riffle splitter. Geological logging of RC chips is completed at site with representative chips being stored in drill chip trays.
		Onsite XRF analysis is conducted on the fines from RC chips using a hand-held Niton XRF Model XL3T 950 Analyser. These results are only used for onsite interpretation and preliminary assessment subject to final geochemical analysis by laboratory assays. It is mentioned in the text that lead was detected by the niton – actual values are not quoted and the results are used as an interpretive tool for further drill hole design.
		The RC drilling rig has a cone splitter built into the cyclone on the rig. Samples are taken on a one meter basis and collected directly from the splitter into uniquely numbered calico bags. The calico bag contains a representative sample from the drill return for that metre. This results in a representative sample being taken from drill return, for that metre of drilling. The remaining majority of the sample return for that metre is collected and stored in a green plastic bag marked with that specific metre interval. The cyclone is blown through with compressed air after each plastic and calico sample bag is removed. If wet sample or clays are encountered, then the cyclone is opened and cleaned manually and with the aid of a compressed air gun.
		Geological logging of RC chips is completed at site with representative chips being stored in drill chip trays. Downhole surveys of dip and azimuth are conducted using a single shot camera every 50m to 100m to detect deviations of the hole from the planned dip and azimuth (every 10m for close spaced infill drilling. The drill-hole collar locations were recorded using a hand held GPS, which has an accuracy of +/- 10m. At a later date the drillhole collar may be surveyed with a DGPS to a greater degree of accuracy (close spaced infill drilling is pegged and picked up with DGPS).
		Aspects of the determination of mineralisation that are Material to the Public Report.



Criteria	JORC Code explanation	Commentary
		RC Sampling: Sampling is done from the 1m splits in altered or mineralised rock and at 4m composites in unaltered/unmineralised rock.
		KRR Samples are assayed by NAL Laboratory for multi <elements (inductively="" a="" acid="" analysis="" and="" assay="" assayed="" atomic="" au="" being="" by="" coupled="" dependent="" digest="" either="" element="" emission="" fire="" followed="" for="" four="" grade="" icp<aes="" icp<aes.<="" icp<ms="" is="" mass="" multi="" on="" or="" plasma="" processed="" ranges).="" spectrometry)="" spectroscopy)="" td="" using="" with=""></elements>
		Laboratory QAQC procedures summary:
		Following drying of samples at 85°C in a fan forced gas oven, material <3kg was pulverised to 85% passing 75µm in a LM<5 with samples >3kg passing through a 50:50 riffle split prior to pulverisation. Fire assay was undertaken on a 30g charge using lead flux Ag collector fire assay with aqua regia digestion and ICP <aes 0.25g="" a="" acid="" acids="" and="" combination="" completed="" determination="" digestion.="" element="" finish.="" for="" four="" hydrofluoric="" icp<aes="" icp<ms="" including="" instrumentation.<="" methodology="" multiple="" near="" of="" on="" td="" total="" undertaken="" using="" was="" with=""></aes>
Drilling techniques	Drill type (e.g. core, reverse circulation, open <hole (e.g.="" air="" and="" auger,="" bangka,="" blast,="" core="" details="" diameter,="" etc.)="" hammer,="" rotary="" sonic,="" td="" triple<=""><td>Current RC Programme</td></hole>	Current RC Programme
lechniques	or standard tube, depth of diamond tails, face <sampling bit="" or="" other<br="">type, whether core is oriented and if so, by what method, etc.).</sampling>	The RC drilling uses a 140 mm diameter face hammer tool. High capacity air compressors on the drill rig are used to ensure a continuously sealed and high pressure system during drilling to maximise the recovery of the drill cuttings, and to ensure chips remain dry to the maximum extent possible.
Drill sample recovery	Method of recording and assessing core and chip sample recoveries and results assessed.	Current RC Programme
loovery	Measures taken to maximise sample recovery and ensure representative nature of the samples.	RC samples are visually checked for recovery, moisture and contamination.
	Whether a relationship exists between sample recovery and grade and whether sample bias may have occurred due to preferential loss/gain of fine/coarse material.	Geological logging is completed at site with representative RC chips stored in chip trays and core in diamond core trays.
		RC Samples are collected using cone or riffle splitter. Geological logging of RC chips is completed at site with representative chips being stored in drill chip trays.
		To date, no detailed analysis to determine the relationship between sample recovery and grade has been undertaken for any drill program. This analysis will be conducted following any economic discovery.
		The nature of IOCG mineralisation within ironstones is considered to significantly reduce any possible issue of sample bias due to material loss or gain.



Criteria	JORC Code explanation	Commentary
Logging	<ul> <li>Whether core and chip samples have been geologically and geotechnically logged to a level of detail to support appropriate Mineral Resource estimation, mining studies and metallurgical studies.</li> <li>Whether logging is qualitative or quantitative in nature. Core (or costean, channel, etc.) photography.</li> <li>The total length and percentage of the relevant intersections logged.</li> </ul>	<ul> <li><i>Current RC Programme</i></li> <li>Geological logging is carried out on all drill holes with lithology, alteration, mineralisation, structure and veining recorded.</li> <li>Logging of records lithology, mineralogy, mineralisation, structures (foliation), weathering, colour and other noticeable features. Selected mineralised intervals were photographed in both dry and wet form.</li> <li>All drill holes are geologically logged in full and detailed lithogeochemical information is collected by the field XRF unit to help determine potential mineralised intersections. The data relating to the elements analysed is used to determine further information regarding the detailed rock composition and mineralised intervals.</li> </ul>
Sub <sampling techniques and sample preparation</sampling 	<ul> <li>If core, whether cut or sawn and whether quarter, half or all core taken.</li> <li>If non<core, and="" dry.<="" etc.="" li="" or="" riffled,="" rotary="" sampled="" sampled,="" split,="" tube="" wet="" whether=""> <li>For all sample types, the nature, quality and appropriateness of the sample preparation technique.</li> <li>Quality control procedures adopted for all sub<sampling li="" maximise="" of="" representivity="" samples.<="" stages="" to=""> <li>Measures taken to ensure that the sampling is representative of the in situ material collected, including for instance results for field duplicate/second<half li="" sampling.<=""> <li>Whether sample sizes are appropriate to the grain size of the material being sampled.</li> </half></li></sampling></li></core,></li></ul>	<ul> <li><i>Geophysics:</i></li> <li>The UAV survey was flown with a PAS H100 Rotary Wing Electric helicopter with onboard GNSS GPS receiver accuracy of Vertical: ±0.5 m, Horizontal: ±1.5 m (hovering).</li> <li>The Gravity survey was completed with a Scintrex CG-5 Autograv meter which has an accuracy of 0.01mgal.</li> <li>The DDIP survey was carried out with a GDD Tx4 Transmitter along with a SmartEM24 receiver.</li> <li><i>Current RC Programme</i></li> <li>There is no diamond drilling reported, any core is sampled half core using a core saw.</li> <li>RC samples are collected in dry form. Samples are collected using cone or riffle splitter when available. Geological logging of RC chips is completed at site with representative chips being stored in drill chip trays.</li> <li>Assay preparation procedures ensure the entire sample is pulverised to 75 microns before the sub-sample is taken. This removes the potential for the significant sub-sampling bias that can be introduced at this stage.</li> <li>Field QC procedures maximise representivity of RC samples and eliminate sampling errors, including the use of duplicate samples. Also the use of certified reference material including</li> </ul>



Criteria	JORC Code explanation	Commentary
		<ul> <li>assay standards and with blanks aid in maximising representivity of samples.</li> <li>For fire assay a run of 78 client samples includes a minimum of one method blank, two certified reference materials (CRMs) and three duplicates. For the multi<element 35="" 9001:2008.<="" a="" analytical="" and="" blank,="" certified="" client="" consists="" crms="" duplicates.="" facility="" is="" iso="" li="" lot="" method="" method,="" minimum="" of="" one="" qc="" samples="" the="" to="" two="" up="" with=""> <li>Field duplicates were taken every 20<sup>th</sup> sample for RC samples.</li> <li>The sample sizes are considered to be appropriate to correctly represent the gold/silver mineralisation at the Project based on the style of mineralisation, the thickness and consistency of the intersections and the sampling methodology.</li> </element></li></ul>
Quality of assay data and laboratory tests	The nature, quality and appropriateness of the assaying and laboratory procedures used and whether the technique is considered partial or total. For geophysical tools, spectrometers, handheld XRF instruments, etc., the parameters used in determining the analysis including instrument make and model, reading times, calibrations factors applied and their derivation, etc. Nature of quality control procedures adopted (e.g. standards, blanks, duplicates, external laboratory checks) and whether acceptable levels of accuracy (i.e. lack of bias) and precision have been established.	No new drilling or rock sampling assay data is included. <i>Geophysics:</i> Geophysical field data is collected by the contracted survey companies then reviewed by their geophysicist before submitted to geophysical consultants employed by KRR - Core Geophysics – for further review, this review work is ongoing during the survey and also after the survey for final processing. IP survey parameters below: Array Type: Dipole-Dipole (DDIP) Receiver Dipole Spacing: 50m Receiver Line Length: various from 800-1000 m Transmitter Dipole Spacing: 50 m Transmitter Station Spacing: 50 m Transmitter Station Spacing: 50 m Transmitter Station Spacing: 200 m Line Direction: various Transmitter Frequency: 0.125Hz (2 sec time base) <i>Current RC Programme</i>



Criteria	JORC Code explanation	Commentary
		RC drill samples as received from the field are being assayed by NAL Laboratory for multi <elements (inductively="" (nitric,="" 9001:2008.<br="" a="" acid="" acids)="" analysis="" analytical="" and="" assay="" assayed="" atomic="" au="" being="" by="" certified="" coupled="" dependent="" digest="" either="" element="" emission="" facility="" fire="" followed="" for="" four="" grade="" hydrochloric,="" hydrofluoric="" icp<aes="" icp<aes.="" icp<ms="" is="" iso="" mass="" minimum="" multi="" of="" on="" or="" perchloric="" plasma="" processed="" ranges).="" spectrometry)="" spectroscopy)="" the="" to="" using="" with=""><i>Handheld XRF instruments for RC drilling</i> A handheld XRF instrument (Niton XRF Model XL3T 950 Analyser) is used to systematically analyse the RC chips onsite. Reading time was 60 seconds. The instruments are serviced and calibrated at least once a year. Field calibration of the XRF instrument using standards is undertaken each day. If It is mentioned in the text that gold was detected by the niton – actual values are not quoted and the results are used as an interpretive tool for further drill hole design. Detection of gold by the niton device is not considered reliable as it is possible that a mineral with similar characteristics was detected. <i>Nature of quality control procedures adopted for RC drilling</i></elements>
		Laboratory QA/QC involves the use of internal lab standards using certified reference material, blanks, splits and replicates as part of in house procedures. The Company will also submit an independent set of field duplicates, standards and blanks (see above).
Verification of sampling and assaying	The verification of significant intersections by either independent or alternative company personnel.	<i>Geophysical:</i> All survey data was transferred to contractor personnel on a daily basis for verification.
		RC:
		Data entry carried out by field personnel thus minimizing transcription or other errors. Careful field documentation procedures and rigorous database validation ensure that field and assay data are merged accurately. Significant intersections are verified by the Company's Chief Geologist and Senior Consulting Geologist.
	The use of twinned holes.	This is the first drill programme at the relevant targets and work is at an early exploration stage no twin holes have been drilled yet.
Verification of	Documentation of primary data, data entry procedures, data verification,	Current RC Programme
sampling and	data storage (physical and electronic) protocols.	Geological data was collected using handwritten log sheets and imported in the field onto a laptop detailing geology (weathering, structure, alteration, mineralisation), sampling quality and



Criteria	JORC Code explanation	Commentary
assaying (continued)		intervals, sample numbers, QA/QC and survey data. This data, together with the assay data received from the laboratory and subsequent survey data was entered into the Company's database.
	Discuss any adjustment to assay data.	No adjustments or calibrations will be made to any primary assay data collected for the purpose of reporting assay grades and mineralised intervals.
Location of data points	Accuracy and quality of surveys used to locate drill holes (collar and down <hole and="" locations="" mine="" other="" surveys),="" trenches,="" used<br="" workings="">in Mineral Resource estimation.</hole>	<ul> <li><i>Geophysics</i></li> <li>The UAV data has been collected automatically by the on-board integrated GPS which employs a recording rate of 10Hz.</li> <li>Gravity Data points were located using Hi Target V100 GNSS receivers for the base and rover operating via RTK through a robust radio network. Accuracy of the positioning is better than 5cm in both horizontal and vertical.</li> <li>The IP survey data points were located with Garmin hand held GPS which provides an accuracy around 5m</li> <li>All data were collected in WGS84 datum converted to MGA Zone 53 grid system</li> <li><i>Current RC Programme</i></li> <li>GPS pickups of exploration drilling is considered adequate at this stage of preliminary exploration.</li> </ul>
	Specification of the grid system used.	All rock samples, drill collar and geophysical sample locations recorded in GDA94 Zone 53.
	Quality and adequacy of topographic control.	Geophysical: Topographic locations interpreted from GPS pickups (barometric altimeter), DEMs and field observations. Adequate for first pass exploration. <i>Current RC Programme</i>
		Topographic locations interpreted from GPS pickups (barometric altimeter), DGPS pickups, DEMs and field observations. Adequate for first pass reconnaissance. Best estimated RLs were assigned during drilling and are to be corrected at a later stage.
Data spacing and distribution	Data spacing for reporting of Exploration Results.	<ul> <li>Geophysical:</li> <li>The UAV line spacing was 50m with data recorded every 0.1 second to provide stations at approximately 50cm. The base station recorded every 1 second.</li> <li>The Gravity spacing ranged from 25m x 25m, 100m x 50m and 100m x 100m.</li> <li>The IP lines ranged from 200m to 250m spacing with receiver electrodes at 50m spacing.</li> </ul>



Criteria	JORC Code explanation	Commentary
		<ul> <li>The data density is considered appropriate to the purpose of the survey.</li> </ul>
		Current RC Programme
		Exploration holes vary from 25m to 700m spacing.
	Whether the data spacing and distribution is sufficient to establish the degree of geological and grade continuity appropriate for the Mineral Resource and Ore Reserve estimation procedure(s) and classifications applied.	Geophysics: The geophysical work designed to generate/confirm exploration targets for drilling. The spacing is purely to provide targeting information for future drilling.
		Current RC Programme
		Drilling at the Project is at the exploration stage and mineralisation has not yet demonstrated to be sufficient in both geological and grade continuity appropriate for the Mineral Resource and Ore Reserve estimation procedure(s) and classifications to be applied.
	Whether sample compositing has been applied.	Current RC Programme
		RC drill samples are taken at one metre lengths and adjusted where necessary to reflect local variations in geology or where visible mineralised zones are encountered, in order to preserve the samples as representative.
Orientation of	Whether the orientation of sampling achieves unbiased sampling of	Geophysics
data in relation to geological	possible structures and the extent to which this is known, considering the deposit type.	The geophysical work designed to generate/confirm exploration targets for drilling. The spacing is purely to provide targeting information for future drilling.
structure		The orientation of the survey data collection is design where possible to be perpendicular to the main or most relevant structures and is sufficient to locate discrete anomalies At Commitment the DDIP lines are SW to NE to test an interpreted northwest target trend. Gravity surveys are on a north south/east west even spaced grid pattern.
		Current RC Programme:
		The drill holes are drilled at an angle of -60 degrees (unless otherwise stated) on an azimuth designed to intersect the modelled mineralised zones at a near perpendicular orientation. However, the orientation of key structures may be locally variable and any relationship to mineralisation has yet to be identified.
	If the relationship between the drilling orientation and the orientation of key mineralised structures is considered to have introduced a sampling bias, this should be assessed and reported if material.	No orientation-based sampling bias has been identified in the data to date.
Sample security	The measures taken to ensure sample security.	<i>KRR Samples:</i> Chain of Custody is managed by the Company until samples pass to a duly certified assay laboratory for subsampling and assaying. The rock chip and RC sample bags are



Criteria	JORC Code explanation	Commentary
		stored on secure sites and delivered to the assay laboratory by the Company or a competent agent. When in transit, they are kept in locked premises. Transport logs have been set up to track the progress of samples. The chain of custody passes upon delivery of the samples to the assay laboratory.
		Pulps will be stored until final results have been fully interpreted.
Audits or Reviews	The results of ay audits or reviews of sampling techniques and data.	Sampling techniques and procedures are regularly reviewed internally, as is data. To date, no external audits have been completed on the drilling programme. Geophysical data was verified by Core Geophysics.



#### SECTION 2 : REPORTING OF EXPLORATION RESULTS

Criteria	JORC Code explanation	Commentary
Mineral tenement and land tenure status	Type, reference name/number, location and ownership including agreements or material issues with third parties such as joint ventures, partnerships, overriding royalties, native title interests, historical sites, wilderness or national park and environmental settings. The security of the tenure held at the time of reporting along with any known impediments to obtaining a licence to operate in the area.	The Tennant Creek Project comprises 16 granted exploration licences, one granted mining lease and one application mining lease. Details are listed in Table 1 of the announcement. The tenements are 100% owned by Treasure Creek Pty Ltd (a wholly owned subsidiary of King River Resources Limited), located over the Tennant Creek-Davenport Inliers, south, east and south east of Tennant Creek in the Northern Territory. The Kurundi Native Title Claim (DCD2011/015) covers the Kurundi Pastoral Lease PPL 1109 affecting EL31623, 31624, 31626, 31628, 31629, EL32199 and EL32200. The Davenport and Murchison Ranges sites of conservation significance affect portions of EL31626, 31627, 31628, 31629, EL32199, EL32200, EL32344 and EL32345.
Exploration done by other parties	Acknowledgment and appraisal of exploration by other parties.	<i>Tennant Creek Project:</i> Tennant Creek mineral field has had a long history of exploration and mining (since 1933). Historical exploration around the main Tennant Creek Gold Field primarily included work by Giants Reef, Peko, Posiedon, Roebuck, Normandy (later Newmont) and Tennant Creek Gold. Exploration was primarily based on geophysical surveys targeting coincident gravity and ground magnetic anomalies, followed by RC or diamond drilling. Lines of RAB or Aircore holes were also drilled where specific geophysical models were not present. Currently the bulk of the Tennant Creek mineral field is held by Emmerson Resources. Treasure Creeks applications are outside of the main gold field (except ELA31619) extending from Tennant Creek to Hatches Creek gold fields. Historic exploration over the applications east of the Stuart highway has been sparse and sporadic, with companies including Giants Reef, Normandy, Newmont doing minimal, if any, on ground work (on ground work included a few very broad spaced RAB lines). In the early to mid-2000's Arafura completed some broad spaced soil samples but relinquished the ground without pursuing any anomalies that were discovered. Applications west of the highway cover ground that was involved in exploration around the Rover Gold Field, including companies such as Geopeko, Giants Reef, Newmont, Western Desert Resources and Tennant Creek Gold. Exploration included magnetic and gravity surveys, geophysical analysis, targeted RC and diamond drilling. The tenements in this area cover significant IOCG targets generated from this work. EL31617 covers ground held by Tennant Creek Gold/Western Desert Resources as part of their Rover Exploration Project which they relinquished in 2014 in favour of their developing iron ore projects. Rock chip sample results referred to at Kurundi and Whistle Duck were taken were taken by various companies in the 1960's.



Criteria	JORC Code explanation	Commentary
Geology	Deposit type, geological setting and style of mineralisation.	Exploration at Tennant Creek is targeting Iron Oxide-Copper Gold (IOCG) style of mineralisation in several settings, lithologies and structural complexities within the Proterozoic Tennant Creek-Davenport Inliers.
Drill hole Information	<ul> <li>A summary of all information material to the understanding of the exploration results including a tabulation of the following information for all Material drill holes: <ul> <li>easting and northing of the drill hole collar</li> <li>elevation or RL (Reduced Level – elevation above sea level in metres) of the drill hole collar</li> <li>dip and azimuth of the hole</li> <li>down hole length and interception depth</li> <li>hole length.</li> </ul> </li> <li>If the exclusion of this information is justified on the basis that the information is not Material and this exclusion does not detract from the understanding of the report, the Competent Person should clearly explain why this is the case.</li> </ul>	No new assay result data reported. Information reported in this announcement relates to planned drilling at Commitment and KRR's 2023 geophysical results from the Langrenus Target Area. Initial work and results are presented in Figures 1 to 4.
Data aggregation methods	In reporting Exploration Results, weighting averaging techniques, maximum and/or minimum grade truncations (e.g. cutting of high grades) and cut <off and="" are="" be="" grades="" material="" should="" stated.<="" td="" usually=""><td>This report is on planned drilling and geophysical results and no new assay data is included.</td></off>	This report is on planned drilling and geophysical results and no new assay data is included.
	Where aggregate intercepts incorporate short lengths of high grade results and longer lengths of low grade results, the procedure used for such aggregation should be stated and some typical examples of such aggregations should be shown in detail.	No new drill assay results reported. The KRR downhole drill intersects in this report have been reported, as intersections for zones >0.1g/t Au allowing 2m of internal waste, significant silver and copper intersections have been selected based on what is deemed relevant. Significantly higher grades within these zones are reported as including intervals.
	The assumptions used for any reporting of metal equivalent values should be clearly stated.	No metal equivalent values are used for reporting exploration results.
Relationship between mineralisation widths and intercept lengths	These relationships are particularly important in the reporting of Exploration Results. If the geometry of the mineralisation with respect to the drill hole angle is known, its nature should be reported. If it is not known and only the down hole lengths are reported, there should be a clear statement to this effect (e.g. 'down hole length, true width not known').	Down hole widths have been quoted in this report. The main targets are assumed vertical. o Drill holes were drilled perpendicular to structure strike where possible. o This is the first drilling at Providence and a full interpretation of the respective prospect is still yet to be done.
Diagrams	Appropriate maps and sections (with scales) and tabulations of intercepts should be included for any significant discovery being reported These should include, but not be limited to a plan view of drill	Figure 1 shows the location of Langrenus, Commitment and Providence in relation to surrounding IOCG Deposits and the nearby geophysical trends, Figure 2 shows a 3D image of



Criteria	JORC Code explanation	Commentary
	hole collar locations and appropriate sectional views.	the 2023 DDIP chargeability sections at commitment and Figure 3 shows proposed drill targets at Langrenus, Figure 4 shows 3D views of DDIP sections and gravity data at the 3 main Langrenus target areas, Figure 5 summarises KRR's holdings, 2023 geophysics work and targets.
Balanced reporting	Where comprehensive reporting of all Exploration Results is not practicable, representative reporting of both low and high grades and/or widths should be practiced to avoid misleading reporting of Exploration Results.	Reports on recent exploration can be found in ASX Releases that are available on our website at <u>www.kingrivercopper.com.au</u> . The exploration results reported are representative of the mineralisation style with grades and/or widths reported in a consistent manner.
Other substantive exploration data	Other exploration data, if meaningful and material, should be reported including (but not limited to): geological observations; geophysical survey results; geochemical survey results; bulk samples – size and method of treatment; metallurgical test results; bulk density, groundwater, geotechnical and rock characteristics; potential deleterious or contaminating substances.	Historic exploration on KRR's Tennant Creek holdings is sparse. Historic exploration at Langrenus and Commitment is sparse, there has been little exploration in these areas. KRR is the first company to drill at the Langrenus prospect. There is no relevant historical drilling within EL31619 at the Commitment and Langrenus target areas. KRR has previously undertaken rock chip sampling and reconnaissance, ground geophysics, and RC drilling at its Langrenus and Commitment areas.
Further work	The nature and scale of planned further work (e.g. tests for lateral extensions or depth extensions or large <scale drilling).<br="" step<out="">Diagrams clearly highlighting the areas of possible extensions, including the main geological interpretations and future drilling areas, provided this information is not commercially sensitive.</scale>	KRR plans to implement a focused, thorough gold and copper exploration process utilising contemporary geophysical and exploration techniques. A large geophysics programme across KRR's main targets has been completed and KRR is planning to allocate 13,500m of RC drilling to the best targets generated to be completed 2023/2024 this started with drilling at Providence and will now continue at Tennant Creek East Project targeting Commitment and Langrenus.