

ASX ANNOUNCEMENT 19 August 2024

Wide continuous copper zones expand at Horden Lake

Pivotal Metals Limited (ASX:PVT) ('Pivotal' or the 'Company') is pleased to provide additional promising results from its 2024 drilling program at the 100% owned Horden Lake Project in Quebec. The results from 3 drill holes / 534 metres and associated DHEM further support the improving scale and quality of the deposit.

Highlights

Horden Lake continues to grow

- Drilling results continue to extend the Horden Lake deposit along strike and plunge, with wide zones of mineralisation to the southwest.
- Downhole EM supports continuity of the Horden Lake main zone down-plunge and across the full southern extent.
- Multi-element assays continue to highlight the additional metal content previously overlooked in this part of the deposit.

Wide zones of mineralisation intersected

- 0 16.5m @ 0.84% CuEq from 34.75 in HN-24-106
 - o Includes 8.1m @ 1.14% CuEq from 41.9m
 - This shallow mineralisation is a 50m step-out to the SW from previous drilling at this level, and is within the 2022 resource estimate open pit constrained boundary.
- 40.6m @ 0.62% CuEq from 129.5m in HN-24-110
 - o Includes 7.3m @ 1.68% CuEq from 158m
 - Additional 6.2m @ 1.69% CuEq intersected below, from 177m.
 - Infills a 170m gap between historical drilling, with a significantly wider mineralised zone than expected.

Down hole EM further expands depth potential

 Multiple DHEM plates and historic drilling support extensive down-plunge continuity of the mineralisation in the SW.

Upcoming Developments

- Results pending for 13 drill holes and associated DHEM
- Metallurgical testwork and resource update scheduled for Q4 2024
- Planning underway for step-out and regional discovery drilling

Managing Director, Ivan Fairhall commented: "These results significantly enhance our understanding of the Horden Lake deposit's southern extent. We look forward to incorporating these findings into our Q4 resource update, which we expect will demonstrate the growing potential of this asset."

ABN: 49 623 130 987 ASX: PVT

Pivotal Metals Limited

Projects

- CANADA
- Horden Lake
- Ni-Cu-PGM development

 Belleterre-Angliers
- Ni-Cu-PGM exploration



Registered Address Level 8 1 Eagle Street Brisbane QLD 4000 AUSTRALIA

Postal Address

GPO Box 2517 Perth WA 6831 AUSTRALIA P: +61 8 9481 0389 F: +61 8 9463 6103 info@pivotalmetals.com www.pivotalmetals.com

For further information please contact: Pivotal Metals Ivan Fairhall Managing Director +61 8 9481 0389 Info@pivotalmetals.co



Overview

Horden Lake is a copper dominant Cu-Ni-Au-PGM-Co project located 131km north-northwest of Matagami, in Quebec Canada. The Project hosts an Indicated and Inferred Mineral Resource Estimate of 28mt at 1.5% CuEq, as a result of over 52,464m of drilling previously completed on the property. Pivotal has recently completed its maiden diamond drilling campaign of 7,097m / 34 holes of which 3,798.2m / 18 holes have been reported prior to this announcement.

The objectives of the drilling program were to infill missing by-product multi-element assay information, target resource expansion potential (which remains open at depth across its full extent) and collect a representative metallurgical sample for a complete test work program. Downhole EM surveys have also been completed to dimension future exploration potential and targeting.

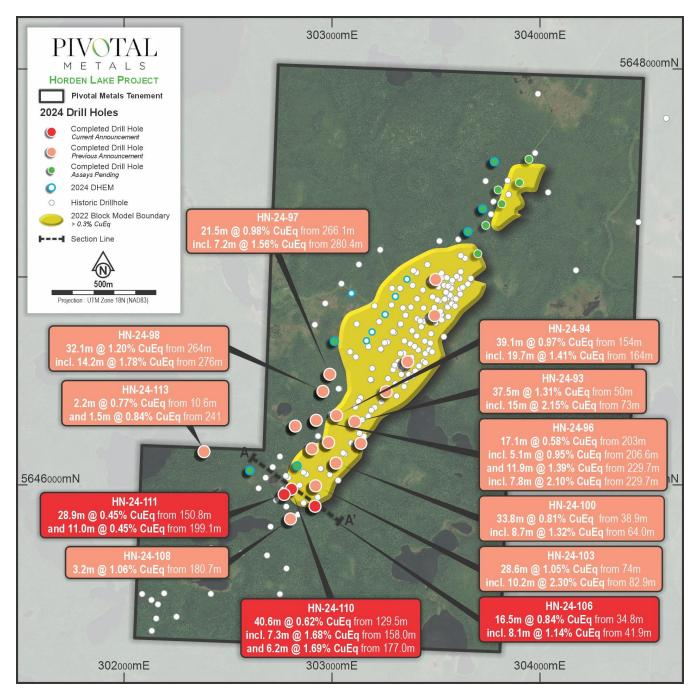


Figure 1: Drill plan map with significant 2024 results, Horden Lake Cu-Ni-Au-PGM Project



Drill Hole Discussion

Drill holes reported in this announcement were focused toward the southwestern boundary of the main Horden Lake deposit, designed to test the margins of the defined resource area.

Table 1 contains the significant intersections, and Figure 2 is a longitudinal section showing the spatial distribution of historical and new drill hole pierce points, and DHEM plates associated with holes reported to date.

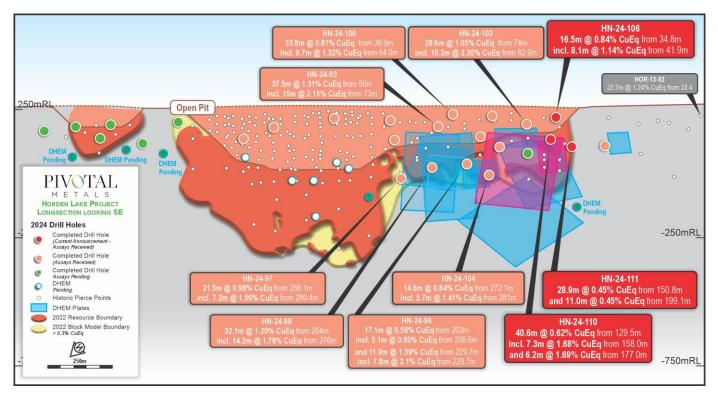


Figure 2: Longitudinal section looking southeast through the Horden Lake deposit

Hole ID				0.5.0/	PI	lus additional		From		
	Width (m)	Cu%	Ni%	Au g/t	Pd g/t	CuEq %	Co ppm	Pt g/t	Ag g/t	(m)
HN-24-106										
HN-24-106	16.5	0.32	0.16	0.04	0.10	0.84	152	0.03	8.2	34.8
Including	8.1	0.40	0.24	0.03	0.12	1.14	184	0.03	10.8	41.9
HN-24-106	1.0	0.41	0.00	0.01	0.02	0.44	26	0.00	3.5	69.0
HN-24-110										
HN-24-110	40.6	0.28	0.10	0.04	0.07	0.62	107	0.02	5.9	129.5
Including	7.3	0.68	0.32	0.07	0.15	1.68	281	0.03	13.9	158.0
Including	4.3	0.98	0.48	0.08	0.16	2.39	397	0.03	19.0	161.0
HN-24-110	6.2	0.66	0.33	0.07	0.17	1.69	213	0.03	10.5	177.0
HN-24-111										
HN-24-111	28.9	0.17	0.08	0.04	0.07	0.45	98	0.03	3.4	150.8
HN-24-111	11.0	0.20	0.05	0.10	0.06	0.45	76	0.03	8.2	199.1

Table 1: Significant intersections. Lower cut 0.3% CuEq over 1m (max dilution 5m). Higher cut 1.1% CuEq over 1m (5mmax dilution).

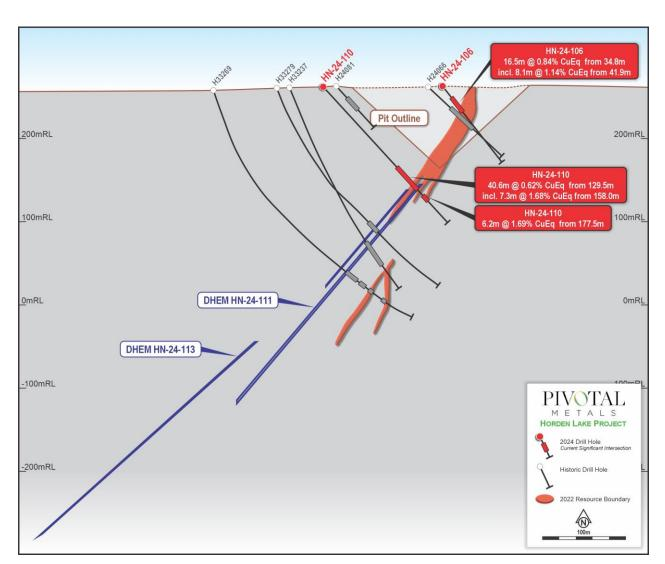


HN-24-106

The hole HN-24-106 is located in the far southwest of the open pit area as defined in the 2022 JORC Mineral Resource Estimate and is a 50m step-out hole at this intersection level. The drill hole intersects shallow mineralisation close to surface starting at 34.8m confirming continuity along strike, and up-dip and down-plunge, from historical drilling (Figure 3).

Highlights from drilling included:

16.5m @ 0.84% CuEq (0.32% Cu, 0.16% Ni, 0.04g/t Au, 0.1g/t Pd) plus additional 0.03g/t Pt, 152ppm Co, 8.2g/t Ag from 34.8m



o Including 8.1m @ 1.14% CuEq from 41.9m

Figure 3: Section A-A' through HN-24-106 and HN-24-110, looking NE through the Horden Lake deposit.

Mineralisation occurs as visible pyrrhotite (Po) and chalcopyrite (Cpy) along the footwall contact as disseminated and semi-massive sulphide within the gabbro and remobilised into the metasediments. There were several other thin isolated sections in metasediments-schist with semi-massive sulphides (Po+Cpy) in the footwall zone.

The mineralisation is magnetic and correlates well with the magnetic corridor that transects the entire Horden Lake main zone strike extent, and beyond to the NE and SW (Figure 4).



HN-24-110

HN-24-110 occurs on the same section as HN-24-106 (Figure 3), and intersected mineralisation in two zones. This hole infills a 170m gap down-plunge and 160m along strike between historical holes.

The mineralisation in HN-24-110 begins at 129.5m, which is at a shallower level than the resource model predicts and suggests a wider and more continuous zone of mineralisation in this area to previous interpretations.

Highlight intersections include:

- 40.6m @ 0.62% CuEq (0.28% Cu, 0.1% Ni, 0.04g/t Au, 0.07g/t Pd) plus additional 0.02g/t Pt, 107ppm Co, 5.9g/t Ag from 129.5m
 - Including 7.3m @ 1.68% CuEq from 158m
- 6.2m @ 1.69% CuEq (0.66% Cu, 0.33% Ni, 0.07g/t Au, 0.17g/t Pd) plus additional 0.03g/t Pt, 213ppm Co, 10.5g/t Ag from 177m

Visible mineralisation in the upper zone occurs as pyrrhotite (Po) and chalcopyrite (Cpy) along the footwall contact as multiple disseminated and semi-massive sulphide concentrations within the gabbro and remobilised into the metasediments. A second zone intersected from 177m is in metasediments with two massive sulphide and two semi-massive sulphide zones with Po, Cpy, and Py (pyrite).

Downhole EM results from surrounding holes confirm the continuity of mineralisation in this section an extra 150m to 600m down-plunge.

HN-24-111

HN-24-111 sits on the southern-most extent of the resource area, fault and shear zone in hole (9.5m to 23.3m) trending NW along a Mag Low Zone probably defining the edge of the resource envelope.

Highlights intersections include:

- 28.9m @ 0.45% CuEq (0.17% Cu, 0.08% Ni, 0.04g/t Au, 0.07g/t Pd) plus additional 0.03g/t Pt, 98ppm Co, 3.4g/t Ag from 150.8m
- 11m @ 0.45% CuEq (0.2% Cu, 0.05% Ni, 0.1g/t Au, 0.06g/t Pd) plus additional 0.03g/t Pt, 76ppm Co, 8.2g/t Ag from 199.1m

Both mineralised zones of massive and semi-massive sulphides are situated entirely within metasediments.

Two low-to-moderate level off-hole anomalies confirm continuity of mineralisation down-plunge and to the NE. This is validated in the historical drilling intercepting mineralisation as modelled.

The intercepted mineralisation confirms continuity 650m along the mineralised trend from the central zone.

Along strike potential

The known mineralisation is well defined by the magnetic and coincident EM anomalies along a NE-SW trend which transects the project (Figure 4 and Figure 5).

Beyond HN-24-111, drilling and geophysics show that the mineralised trend continues up to 700m southwest, beyond the observed in-hole fault and shear.

Highlight drilling into this along strike anomaly, 450m to the SW of HN-24-111, includes 23.7m @ 1.24% CuEq in HOR-13-02 from 33.4m.

Much of the historic drilling is interpreted to have missed the likely main plunge of mineralisation, based on detailed magnetics now available and a robust understanding of the Horden Lake structure. Pivotal considers this area an excellent target for additional shallow resource additions.






Figure 4: UAV (drone) Magnetic Survey of Horden Lake Project

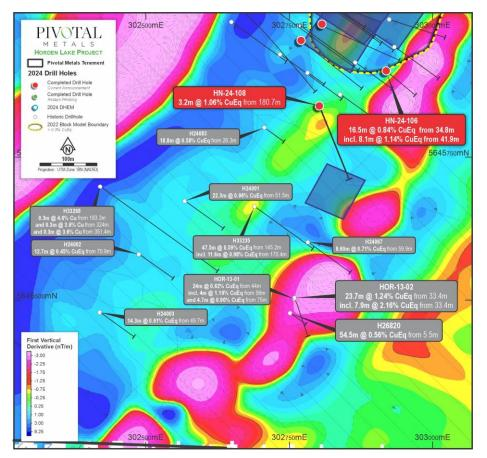


Figure 5: Along strike SW extension of the main Horden Lake magnetic trend



Background

The Horden Lake deposit was discovered by INCO Ltd. in the 1960s. Between 1962 and 1969, INCO completed geophysics and 157 diamond drill holes totalling 32,229m. At the time the Project was remote, with access only possible via float plane or helicopter. INCO focused solely on the nickel and copper content, without assaying for other metals, and given the difficult access, metal prices, and its primary nickel focus on the larger Sudbury Nickel Camp, did not proceed, working only sporadically on the Project into the 1970s.

Subsequent drilling programs by Southampton and El Condor in 2008 and 2012 completed a further 18,136m and 2,037m respectively. Multi-element assays taken as part of these programs confirmed the presence of valuable byproducts such as platinum, palladium, gold, silver and cobalt, however these did not appear to be of focus, and were constrained to the central part of the deposit. In 2013, the Project was forfeited as security for a delinquent loan, and the Project sat dormant in private ownership prior to Pivotal's 100% acquisition in late-2022.

In 2022, Pivotal completed a comprehensive evaluation of all historical data, and calculated an updated Inferred and Indicated Mineral Resource Estimate totalling 27.8mt at 1.49% CuEq (refer Table 2). Owing to the limited distribution of multi-element assays, gold was only domained in the central portion of the deposit. Palladium showed high correlation to nickel and was therefore able to be extrapolated. The balance of the gold, platinum, cobalt and silver which have been observed, but not modelled, represents potential upside on the Project.

Category Tonnes		Grade					Contained Metal					
		CuEq (%)	Cu (%)	Ni (%)	Au (g/t)	Pd (g/t)	CuEq (kt)	Cu (kt)	Ni (kt)	Au (koz)	Pd (koz)	
Indicated	15.2	1.50	0.77	0.20	0.13	0.19	228.6	117.6	30.5	59.4	91.3	
Inferred	12.5	1.47	0.67	0.25	0.02	0.20	184.3	84.0	31.4	6.9	76.7	
Total	27.8	1.49	0.74	0.22	0.08	0.19	413.9	201.6	61.9	66.2	168.0	

Category Tonnes		Grade				Contained Metal					
Category	egory Tonnes		Cu (%)	Ni (%)	Au (g/t)	Pd (g/t)	CuEq (kt)	Cu (kt)	Ni (kt)	Au (koz)	Pd (koz)
Open Pit	17.3	1.38	0.67	0.21	0.08	0.19	239.6	115.7	35.6	43.9	100.5
Underground	10.5	1.66	0.82	0.25	0.01	0.13	173.9	85.9	26.3	22.3	67.5
Total	27.8	1.49	0.74	0.22	0.08	0.19	413.9	201.6	61.9	66.2	168.0

The Horden Lake Mineral Resource Estimate has been prepared and reported in accordance with the JORC Code (2012). The information in the Report that relates to Technical Assessment of the Mineral Assets or Exploration Results is based on information compiled and conclusions derived by Dr. Jobin-Bevans and Mr. Simon Mortimer, both Competent Persons as defined by JORC Code (2012). Nothing has come to the attention of the Company that causes it to question the accuracy or reliability of the former owner's estimates, but the acquirer has not independently validated the former owners' estimates and therefore is not to be regarded as reporting, adopting or endorsing those estimates.

Refer to ASX announcement dated 16 November 2022 "Outstanding Horden Lake 27.8Mt JORC estimate". The Company confirms that it is not aware of any new information or data that materially affects the information included in the relevant market announcement and that all material assumptions and technical parameters underpinning the estimates in the relevant market announcement continue to apply and have not materially changed.

This announcement has been authorised by the Board of Directors of the Company.

For further information, please contact:

Pivotal Metals

Ivan Fairhall Managing Director P: +61 (08) 9481 0389 E: <u>ivan.fairhall@pivotalmetals.com</u>

Investor and Media Enquiries

Peter Taylor NWR Communications P: +61 (0) 412 036 231 E: <u>peter@nwrcommunications.com.au</u>



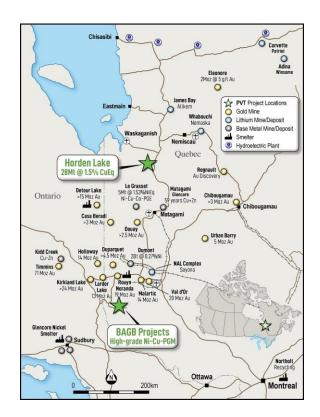
About Pivotal Metals

Pivotal Metals Limited (ASX:PVT) is an explorer and developer of world-class critical mineral projects.

Pivotal holds the recently acquired flagship Horden Lake property, which contains a JORC compliant pit constrained Indicated and Inferred Mineral Resource Estimate of 27.8Mt at 1.49% CuEq, comprising copper, nickel, palladium and gold. Pivotal intends to grow the mineral endowment of Horden Lake, in parallel with de-risking the project from an engineering, environmental and economic perspective.

Horden Lake is complemented by a battery metals exploration portfolio in Canada located within the prolific Belleterre-Angliers Greenstone Belt comprised of the Midrim, Laforce, Alotta and Lorraine high-grade nickel copper PGM sulphide projects in Quebec. Pivotal intends to build on historic exploration work to make discoveries of scale which can be practically bought into production given their proximity to the world famous Abitibi mining district.

To learn more please visit: www.pivotalmetals.com



Forward Looking Statements Disclaimer

This announcement contains forward-looking statements that involve a number of risks and uncertainties. These forward-looking statements are expressed in good faith and believed to have a reasonable basis. These statements reflect current expectations, intentions or strategies regarding the future and assumptions based on currently available information. Should one or more of the risks or uncertainties materialise, or should underlying assumptions prove incorrect, actual results may vary from the expectations, intentions and strategies described in this announcement. No obligation is assumed to update forward looking statements if these beliefs, opinions, and estimates should change or to reflect other future developments.

Competent Person Statement

The information in this announcement that relates to Horden Lake exploration results has been prepared and reported in accordance with the JORC Code (2012). The information in this announcement that relates to Technical Assessment of the Mineral Assets or Exploration Results is based on information compiled and conclusions derived by Mr Eddy Canova, a Competent Person as defined by JORC Code (2012). Mr Canova is a Professional Geologist Ordre des géologues du Québec OGQ PGeo and an employee of Pivotal Metals. Mr Canova has sufficient experience that is relevant to the Technical Assessment of the Mineral Assets under consideration, the style of mineralisation and types of deposit under consideration and to the activity being undertaken to qualify as a Practitioner as defined in the 2015 Edition of the "Australasian Code for Public Reporting of Technical Assessments and Valuations of Mineral Assets", and as a Competent Person as defined in the 2012 Edition of the "Australasian Code for Reporting of Exploration Results, Mineral Resources and Ore Reserves". The Author consents to the inclusion in the Announcement of the matters and the supporting information based on his information in the form and context in which it appears.

Certain information in this announcement also relates to prior drill hole exploration results, are extracted from the following announcements, which are available to view on <u>www.pivotalmetals.com</u>.

- <u>2 May 2024</u>: HN-24-92/93, <u>16 May 2024</u>: HN-24-94/95, <u>6 June 2024</u>: HN-24-96/97, <u>2 July 2024</u> HN-24-98/99/100, <u>15 July 2024</u>: HN-24-101/102/103/104, <u>24 July 2024</u>: HN-24-105/107/109, <u>5 August 2024</u>: HN-24-105/107/109.
- <u>16 November 2022</u>: Historic holes

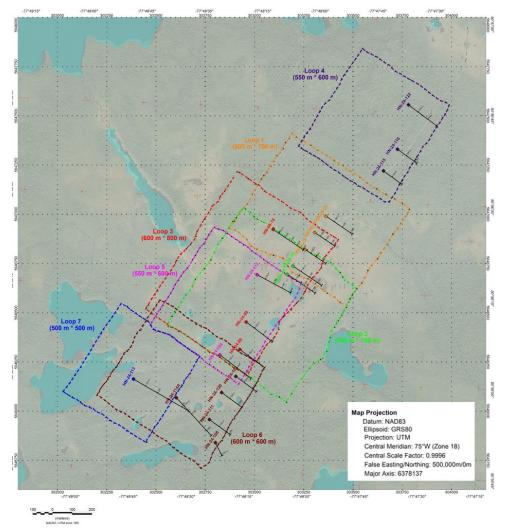


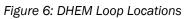
Hole ID	Length (m)	UTM-E	UTM-N	Elevation (m)	Azimuth	Dip	Size
HN-24-92	138.00	303259.16	5646449.27	259.38	146.35	-44.47	NQ
HN-24-93	125.80	303109.13	5646296.70	259.56	125.86	-46.19	NQ
HN-24-94	215.90	303016.88	5646335.21	259.12	125.87	-52.29	NQ
HN-24-95	223.75	303168.04	5646470.02	259.78	125.83	-55.15	NQ
HN-24-96	288.00	302920.62	5646302.30	259.74	126.62	-58.29	NQ
HN-24-97	323.08	302989.88	5646528.89	258.07	113.61	-52.50	NQ
HN-24-98	311.11	302950.59	5646448.73	257.43	127.02	-57.48	NQ
HN-24-99	69.00	303136.95	5646199.85	259.16	126.13	-47.10	NQ
HN-24-100	102.00	303019.99	5646107.38	255.51	124.70	-41.05	NQ
HN-24-101	192.00	302986.79	5646203.08	259.00	125.78	-51.31	NQ
HN-24-102	255.00	302905.17	5646171.52	258.83	126.18	-59.09	NQ
HN-24-103	148.50	302924.43	5645990.17	259.91	105.35	-45.46	NQ
HN-24-104	354.00	302820.50	5646278.68	258.04	127.35	-57.10	NQ
HN-24-105	268.70	303495.71	5646987.22	259.12	123.99	-70.41	HQ
HN-24-106	108.00	302918.05	5645901.22	262.91	125.23	-51.96	NQ
HN-24-107	159.00	303495.59	5646810.58	259.49	123.99	-65.58	HQ
HN-24-108	213.00	302802.32	5645839.30	259.41	153.83	-49.38	NQ
HN-24-109	156.00	303366.75	5646592.16	259.84	85.29	-58.36	HQ
HN-24-110	216.00	302806.30	5645979.34	259.29	110.12	-47.71	NQ
HN-24-111	210.00	302770.39	5645953.69	259.38	126.03	-51.86	NQ
HN-24-112	399.60	303012.86	5646687.64	257.38	118.25	-61.53	NQ
HN-24-113	252.00	302386.00	5646163.00	259.44	120.00	-45.00	NQ
HN-24-114*	78.00	302603.57	5646068.66	259.12	127.87	-55.63	NQ
HN-24-114A	471.00	302603.77	5646068.86	259.12	127.87	-55.63	NQ
HN-24-115	213.80	303654.53	5647219.23	262.40	126.11	-57.95	NQ
HN-24-116	219.00	303728.31	5647324.10	265.21	126.04	-56.27	NQ
HN-24-117	126.00	303704.24	5647108.31	259.35	124.98	-53.50	NQ
HN-24-118	120.00	303817.70	5647328.22	267.62	125.04	-45.00	NQ
HN-24-119	204.00	303795.86	5647415.47	266.88	125.72	-51.97	NQ
HN-24-120	246.00	302836.47	5646089.35	259.45	126.30	-58.51	NQ
HN-24-121	123.00	303900.90	5647450.51	268.93	124.57	-52.57	NQ
HN-24-122	277.20	303781.48	5647552.91	268.94	126.80	-51.96	NQ
HN-24-123	171.00	303742.05	5647246.25	264.10	125.09	-62.43	NQ
HN-24-124	120.00	303924.07	5647556.29	268.02	125.00	-55.00	NQ

Table 3: Drill hole collar locations for 2024 program¹ (UTM NAD83 Zone 18N)

* hole abandoned







$\underset{\mathsf{M} \ \mathsf{E} \ \mathsf{T} \ \mathsf{A} \ \mathsf{L} \ \mathsf{S}}{\operatorname{PIVOTAL}}$

JORC Code, 2012 Edition – Table 1

Section 1 Sampling Techniques and Data

(Criteria in this section apply to all succeeding sections.)

JORC Code criteria and explanation	Commentary
 Sampling techniques Nature and quality of sampling (e.g., cut channels, random chips, or specific specialised industry standard measurement tools appropriate to the minerals under investigation, such as down hole gamma sondes, or handheld XRF instruments, etc). These examples should not be taken as limiting the broad meaning of sampling. Include reference to measures taken to ensure sample representivity and the appropriate calibration of any measurement tools or systems used. Aspects of the determination of mineralisation that are Material to the Public Report. In cases where 'industry standard' work has been done this would be relatively simple (e.g., 'reverse circulation drilling was used to obtain 1 m samples from which 3 kg was pulverised to produce a 30 g charge for fire assay'). In other cases, more explanation may be required, such as where there is coarse gold that has inherent sampling problems. Unusual commodities or mineralisation types (e.g., submarine nodules) may warrant disclosure of detailed information. 	 2024 Pivotal Diamond Drilling Drilling performed by Forage Orbit Garant, January 26 to March 20, 2024. All holes spotted in the field with a Garmin GPS MAP 65s, and drill hole orientations all marked in the field with a Suunto MC-2 Compass (Declination 13.5°W). During drill setup, the TN-14 instrument was used to align the drill with an allowed error of less than 0.5° and set drill tower to the drill hole inclination, allowing an error of less than 0.5°. Drilled 34 holes, 31 NQ holes (47.6mm dia.) and 3 HQ holes (63.5 mm dia.) for a total of 7097.44 m. The casing depth and bedrock were marked on wooden blocks in the core boxes, then 3 m drill runs were marked on wood blocks in 3 m intervals (eg.15 m, 18, 21 etc). Any lost core was also marked in the box. A field quick-log was carried out in the field to follow the geology and mineralized zones, entered into a logging software, Geotic, and holes were stopped 30 m after the mineralized zones, usually in baren metasediments way passed the gabbro/metasediment contact. A technician would all orient the core and measure the core from the start to the end of the hole in 1 m intervals and marked. The core recoveries are marked over a 3 m interval, RQD (Rock Quality Determination all competent core greater than 10 cm), logging was done identifying major units using the Quebec Ministry Lithology codes, minor units (narrower), and description of other characteristics as alterations, structures, veins, and mineralization. Any core orientations that was less than 15° off the previous or following recording would qualify and allowed the measurements of structures put into Geotic calculating the orientation of the structure. The down hole survey was recorded at every 3 m with a Gyro allowing for the follow-up of the hole in 3-D space, these all appear in Geotic. Magnetics was recorded to every allowing for the follow-up of the hole in 3-D space, these all appear in Geotic. Magnetics was recorded to recorder signing unique sample numbers, an



JORC Code criteria and explanation	Commentary
Drilling techniques • Drill type (e.g., core, reverse circulation, open-hole hammer, rotary air blast, auger, Bangka, sonic, etc) and details (e.g., core diameter, triple or standard tube, depth of diamond tails, face-sampling bit or other type, whether core is oriented and if so, by what method, etc).	 mineralized section. In total, 6,551 samples were collected. Descriptive information, including drill hole number, sample interval and character of mineralization, recorded using DHLogger software. Due to limited early-stage understanding of mineralized zone geometry, samples were not necessarily 'true' thickness 2012 El Condor Drilling (El Condor, 2012): HQ diamond drill core (63.5 mm dia.) was mechanically split in half; half for sample and half for reference. Typical sample intervals were from 0.5 to 1.5 m, based upon lithology and mineralization, but smaller intervals taken where appropriate. Descriptive information, including drill hole number, survey information, downhole survey, magnetic susceptibility, RQD, specific gravity, sample interval and character of mineralization, alteration recorded in Excel spreadsheets 1963-1968 INCO Drilling (WGM, 1993; INCO, 1963-1969): Some holes noted as BQ size core (36.5 mm dia.). Details of sampling techniques not available and not reviewed by Competent Person Pivotal: Diamond core size are specified above NQ (47.6 mm diameter) and HQ (63.5 mm diameter) refer to Table 3. Casing, HW, was driven through the overburden and 0.5 m to 2 or 3 m into the bedrock to stabilize the casing, the rods were then reduced to NQ for the drilling into the bedrock. 2 shells of 45 cm and 1 hexagonal stabilizing bar used to keep the hole stable reduce deviation. Core orienter, tool ACTIII used at every 3 m and marking the core at the end of the run and marking a line representing the bottom of the core in the hole and allowing for structural reading if 2 sections 3 m apart can have lines less than 15° apart. A Gyro Sprint IQ Tool used to record the hole orientation at every 3 m heading up the hole while pulling out the rods. Southampton: NW casing (76.2 mm dia.) set through overburden. Bedrock diamond drilling was standard tube NQ core (Kelso et al., 2009). El Condo
	Details of drilling techniques not available and not reviewed by a Competent Person. Pivotal (2024)
 Drill sample recovery Method of recording and assessing core and chip sample recoveries and results assessed. Measures taken to maximise sample recovery and ensure representative nature of the samples. Whether a relationship exists between sample recovery and grade and whether sample bias may have occurred due to preferential loss/gain of fine/coarse material. 	 A technician would all orient the core and measure the core from the start to the end of the hole in 1 m intervals and marked. All of the core is assembled together and fitted together and to follow through to the end of the hole, sections that are broken or fragmented core will be gathered together, this would be the only areas of poor recoveries. The geotechnical table in Geotic will have the actual core recoveries over a 3 m interval and are marked in a table and only if the core is broken would the meterage be less than 3m, RQD (Rock Quality Determination all competent core greater than 10 cm), Number of fractures and joints are recorded and with the most frequent angle marked. The rock competency and hardness are recorded



JORC Code criteria and explanation	Commentary
 Logging Whether core and chip samples have been geologically and geotechnically logged to a level of detail to support appropriate Mineral Resource estimation, mining studies and metallurgical studies. Whether logging is qualitative or quantitative in nature. Core (or costean, channel, etc) photography. The total length and percentage of the relevant 	 as well El Condor (2012) Average core recovery in 2012 drilling ranged from 93.4% to 98.3% No description of RQD estimation method accompanied drill core logs. Overall recovery good enough to avoid sample bias. Southampton (2008): Average core recovery ranged from 90% to 95% (Kelso et al., 2009). No description of core recovery estimation method is provided in historical Technical Report (Kelso et al., 2009). INCO (1960s): Details of core recovery for INCO drilling were not available or reviewed by a Competent Person. Oriented core was logged for geology, structural, technical, veins, and minerals (RQD, Magnetism, Main Lithology, Sub-Lithology, Structures, Alteration, Veins, Minerals (Sulphides), and Samples. Samples were marked and referred to the meterage markings on the core and marked in the sample booklet and in the Geotic assay table. The Competent Persons have reviewed historical drill logs (El Condor, 2012) but have not verified the information independently for quality control and quality assurance nor been to site. In the CPs opinion the historical core has been geologically and geotechnically logged to a level of detail to support future Mineral Resource Estimation, mining studies and metallurgical studies. Core logs were made for the full length of
intersections logged. Sub-sampling techniques and sample preparation	the core and are qualitative in nature. Both wet and dry core photographs exist for 2008 and 2012 drilling programs. 2024 Pivotal Drilling
 Sub-sampling techniques and sample preparation If core, whether cut or sawn and whether quarter, half or all core taken. If non-core, whether riffled, tube sampled, rotary split, etc and whether sampled wet or dry. For all sample types, the nature, quality and appropriateness of the sample preparation technique. Quality control procedures adopted for all sub-sampling stages to maximise representivity of samples. Measures taken to ensure that the sampling is representative of the in-situ material collected, including for instance results for field duplicate/second-half sampling. Whether sample sizes are appropriate to the grain size of the material being sampled. 	 The core was marked for the sampling, markings in red crayon with meterage corresponding to the measurements marked in the sample booklet and in Geotic assays. The core is half cut by rock saw with the bottom half of the core (quarter core if size is HQ) is placed in plastic sample bags with the sample tag and sample number on the plastic bag. The sample booklet tag is put at the beginning of the sample, samples are minimum 0.5 m to 1 m in mineralized sections and up to 1.5 m in lightly or unmineralized sections. Sample limits always respect lithology contacts, veins, structures and alteration limits. There are in a sequence of 100 samples, 5 blanks (put at 10, 30, 50, 70 and 90) and 5 standards alternating between 2 OREAS Standards especially selected for magmatic, mafic intrusive and metasediments with Cu+Ni+Pd+Pt+Au mineralization, standards OREAS683 and OREAS66, 5 standard samples (put at 20, 40, 60, 80, and 100). Assay results of 2 standard deviations off the mean value for the standards is allowed before triggering a reanalysis of 10 samples around the standard or blank. The marked core for sampling is split with a diamond rock saw with water, the upper half of NQ core is kept in the core box for record and review and the bottom half is put into a sample bag with an ALS sample tag, zip locked and put into a white rice bag and filled with 5 or 6 samples in the white rice bags, with sample numbers marked on the transparent individual sample bags and the sequence on the larger white rice bags, then marked and sealed with a zip lock tie. The lab will also include its standards, blanks and duplicates. Eventually a check



JORC Code criteria and explanation Co	commentary
Quality of assay data and laboratory tests 9 • • •	on the lab, ALS Global will be carried out listorical Drilling It is reported (Kelso et al., 2009; El Condor, 2012) that core was split or sawn and sampled as half-core in marked intervals with remaining core kept for reference and stored. The Competent Person has not independently verified this information for quality control and quality assurance nor been to the sites and therefore reporting as stated. Samples for both programs were prepared and analysed by standard mineral geochemistry methods at a primary certified lab (Activation Laboratories (Actlabs), Ancaster Ontario) and to Laboratoire Expert Inc. of Rouyn-Noranda, Quebec (Kelso et al., 2009). Quality control procedures for 2008 drilling were reviewed, and included field reject and pulp duplicates (Kelso et al., 2009). Some inefficiencies in in core processing procedures were noted.



JORC Code criteria and explanation	Commentary				
JORC Code criteria and explanation	 control check. Extensive QA/QC checks, including rean outliers were acceptable for resource estiused in the resource model calculation (Kelso et al., 2009). The Competent person has not indeperassurance to comment on the nature, procedures used 2012 drilling program sampling include every 25 samples, as well as laboratory resource (Samples) were analysed for gold (Au), prelements (36) by four-acid digestion and OES (El Condor, 2012). It is not clear whether external check and 2024 DHEM The 2024 DHEM survey was completed to the surveys were completed with time does the surveys accelerometer Sensor: B Field X-Y-Z Components. Fluxgata axis accelerometer Sensor dB/dt in 3 components, ferrite orientation with 3 axis magnetometer, are Nominal sample interval of 5 or 10 m with a survey of the survey of the	palladium (Pd), and platinum (Pt) through fire as ICP-MS analysis. Overlimit for Cu and Ni were rea alysis was performed in the 2012 drilling. by TMC Geophysics. omain EM equipment Figure 6 for loop location. 60 amps in dual mode operated in cable synchronization mode. ate Sensor, RAD tool orientation with 3 axis magnet cored induction sensor. Pressure tested to 28	of the samples of good quality trol and quality and laboratory of three CRMs ssay, and other analysed by ICP- etometer, and 3 00m, RAD tool his campaign At		
	The EM measurements were achieved using different time base (e.g. 16.66, 50, 150, or 500 ms) o holes surveyed, whilst also testing induction and fluxgate sensors. Due to the highly conductive nat mineralization, the measurements were finally completed with a fluxgate sensor using a time base o				
		Type of EM Sensor & Tx Loop & Dimensions Time Base Off Time Measurement Tx Loop & Dimensions (ms) Channels	s (ms) (A)		
	HN-08-14, HN-08-25, HN-08-40 HN-08-32	Fluxgate-BField Loop 1 600 m * 700 m 150 28 Induction-dB/dt Loop 2 700 m * 700 m 16.66 20	<u>1.5 19.1</u> 1.5 19		
	HN-08-32 HN-08-32	Fluxgate-B-Field Loop 2 700 m * 700 m 16.66 20	1.5 19		
	HN-08-60	Fluxgate-B-Field Loop 2 700 m * 700 m 50 22	1.5 19		
	HN-08-60	Fluxgate-B-Field Loop 2 700 m * 700 m 150 28	1.5 19		
	HN-08-78, HN-24-96, HN-24-98	Fluxgate-B-Field Loop 3 600 m * 800 500 39	1.5 18		
	HN-24-115, HN-24-116, HN-24-122	Fluxgate-B-Field Loop 4 550 m * 600 m 500 39	1.5 20		



JORC Code criteria and explanation	Commentary							
	HN-24-104, HN-24-112 HN-24-102, HN-24-108, HN-24-111, HN-24-114A, HN-24-120 HN-24-113 Data was processed by Russell Mortimer of	Fluxgate-B-Field Fluxgate-B-Field Fluxgate-B-Field	Loop 5 550 m * 600 m Loop 6 600 m * 600 m Loop 7 500 m * 500 m	500 500 500	39 39 39	1.5 1.5 1.5	18 16 18	
	Data was processed by Russell Mortimer of Southern Geoscience Consultants. EM modeling constrains the numerical solution by trying to simultaneously match the calculated data and measured data of the 3 components. The modeling presented by Russell Mortimer provides multiple model scenarios for the latest channels/strongest conductors relating to the semi-massive to massive sulphide mineralisation at Horden Lake=. EM plate modeling is the best fit for this Horden Lake sulphide mineralisation and reproduces measured field responses, it can only "globally" reproduce the shape of the measured data profiles. The EM modeling has been focussed on the high conductance conductive plates (10,000 to 30,000+ Siemens). EM modeling generates plates where BHEM surveys intercept the mineralization, in this case in-hole anomalies, or away from the hole as off-hole anomalies							
 Verification of sampling and assaying The verification of significant intersections by either independent or alternative company personnel. The use of twinned holes. Documentation of primary data, data entry procedures, data verification, data storage (physical and electronic) protocols. Discuss any adjustment to assay data. 	 The significant intersections are selected the best intersections throughout the ho No twinned holes were used to verify gratighten the spacing of the drill holes and mineralized zone and to the north of th depth. The use of Bore Hole EM (BHEM) around the holes surveyed. Survey shout Significant intersections have been reporverified this information for quality controls. The 2008 drilling program informing the (Accurassay Laboratory) (Kelso et al., 20) No external check lab appears to have been not being a complete record available personnel who oversaw the 2008 Sour followed. 	le, and the inter ades in an adja to extend the me mineralized with Crone inst Id outline exter rted historicall of and quality a e historical re 09). been used for for the QA/QC	ersection is verified acent hole; however e mineralized zones zone, and also to trumentations and nsions downhole a y. The Competent R assurance. source estimate e the 2012 drilling p , the program was	and the er, the pro- s to the s extend four loop nd off ho Persons I mployed rogram.	limits ma ogram wa south of t mineraliz os (Diagra ole along s have not an exter However, ed by the	y be m as designed ation c m) wer strike. indepe rnal ch despit	odified. gned to e of the down at e setup ndently eck lab eck lab	



JORC Code criteria and explanation	Commentary
 Location of data points Accuracy and quality of surveys used to locate drill holes (collar and down-hole surveys), trenches, mine workings and other locations used in Mineral Resource estimation. Specification of the grid system used. Quality and adequacy of topographic control. 	 The grid system is in UTM NAD 83 Zone 18 SCRS HT2 CGVD28. 2024 Pivotal Drilling and 2024 Downhole EM 2024 drill hole collars were surveyed with a Trimble mobile receptor GNSS R12i precision of 2cm or 0.02 m for UTM-E, UTM-N and Elevations precision is 5cm or +/-0.05m, and a base station Trimble R10. There were 3 control points put in on the Project, metallic stakes with a medallion with the following identifications JCL-2024-1, JCL-2024-2 and JCL-2024-3. The point JCL-2024-1, a base station GPS Trimble R10 was installed to do satellite recording reading during 8 hours to do a precise point positioning so that the surveying of all the points were recorded. All down hole survey orientations were taken with a Gyro Sprint IQ Tool Multishot taken every 3m up the hole while pulling out the rods, After 15 m passed the casing a singleshot was taken to control the orientation of the hole and at every 50 m down the hole. The Core Orientation Tool ACTIII was used at every 3 m and marked on the core for core orientation. Refer to Table 3 in this announcement body for locations of 2024 drill holes, and announcement dated 16 November, 2022 for historic drilling. Figure 6 for loop location. A handheld non-differential GPS was used to determine positioning of the loop for the DHEM survey. This GPS has an accuracy greater than +/- 5m for topographic and spatial control. Historical drilling 2008 and 2012 drill hole collars were surveyed using Trimble GEO XH using ZephyrTM external antenna and base corrected using GPS Pathrinder software. The results of the DGPS survey were utilized for the transformation of historical INCO data from local grid to UTM space (+/- 10cm accuracy). Location accuracy of drill collars is considered adequate for early-stage resource estimation. Down hole survey data collected with Flexit and Reflex Maxibore instruments. Reflex Maxibore is an advanced instrument which is considered more accurate in magnetically d
	A complete re-survey of historical holes intersecting the resource is planned prior to any resource update.
Data spacing and distribution	• Southampton (2008) drill holes spaced 50 m apart along gridlines (Kelso et al., 2009).
Data spacing for reporting of Exploration Results.	• The mineralized zone was modelled on sections at intervals of approximately 50 m. The zones were
Whether the data spacing and distribution is sufficient to actablish the datase of seeladised and frade certinuity	extended 25 m along strike to the north-east and south-west, beyond the last section drilled.
establish the degree of geological and grade continuity	• Drill density (168 holes) sufficient for an Inferred and Indicated resource estimate (Kelso et al., 2009).
appropriate for the Mineral Resource and Ore Reserve	• Sample compositing at 1.5 m in mineralized zones applied (Kelso et al., 2009).
estimation procedure(s) and classifications applied.	• The data spacing and distribution is sufficient to establish the degree of geological and grade continuity
Whether sample compositing has been applied.	appropriate for the Mineral Resource estimation procedure(s) and classifications applied.
Orientation of data in relation to geological structure	• Oriented core allows measurement of Alpha angle of the structure and using a grid transparency graph



JORC Code criteria and explanation	Commentary
 Whether the orientation of sampling achieves unbiased sampling of possible structures and the extent to which this is known, considering the deposit type. If the relationship between the drilling orientation and the orientation of key mineralised structures is considered to have introduced a sampling bias, this should be assessed and reported if material. 	 sheet to measure the Beta. The Geotic logging software calculates the angle and the orientation of the structure, structure of foliation, shears, contacts, and veins From map presentation and cross-sections, drill hole azimuth and inclination appear to have been designed to minimize sample bias (Kelso et al., 2009; El Condor, 2012). No bias is considered to have been introduced to the sampling.
Sample security • The measures taken to ensure sample security.	 The 2024 core quick log description and orientation was carried out at the drilling camp, ~45km from the drill site, a camp site at the 167km on the Route 109. All the core was packed tightly and transported to a logging facility in Val-d'Or, 450 km south of the Project. All samples are precisely marked and recorded in the sample booklet and in the Geotic database. The core is half cut by rock saw with the bottom half of the core put into the plastic sample bags with the sample tag and sample number on the plastic bag. Five or six samples are put into a white rice bag, identified and with sample sequence marked. The sample requisition sheet for assay sample list and assay methods is brought with the rice bags to ALS in Val-d'Or and handed over to the reception area for the sample. An email for the reception of the samples and work order sheet is sent to Pivotal Metals. All samples in 2008 were tagged using pre-printed sample tags with a unique 5-digit number and bagged in individual plastic bags. Ten individual bags were collected in rice bags prior to shipping, the core was stored at Horden Lake camp which was a very remote location., Only drilling company staff and the Caracle Creek geologists had access. The samples were transported from Matagami to Laboratoire Expert, in Noranda by bus (Expedibus) and by a private freight company (Rona Inc.) to Actlabs in Ancaster Ontario (Kelso et al., 2009). 2012 drilling program conducted by Caracle Creek using same camp and laboratory (El Condor, 2012). No details of sample security procedures were available or reviewed by the Competent Persons.
 Audits or reviews The results of any audits or reviews of sampling techniques and data. 	 Any sample audits will have to be executed and reported by the PGeo(OGQ) on the Project, Mario Justino (OGQ) and E.Canova (OGQ) spotting all the holes and carrying out the Quick Logs of each hole. The 2009 Technical Report and Mineral Resource Estimation was signed off by Luc Harnois, Ph.D., and P.Geo., (OGQ, APGO) who also reviewed the 2008 drilling program while underway. His review included: Core logging and sampling of 21 diamond drill holes totalling 5.2 km. Locating several drill holes on the grid. The azimuth and dip of these drill holes were verified (Kelso et al., 2009). The Competent Person has not independently verified this historical information.

PIVOTAL METALS

Section 2 Reporting of Exploration Results (Criteria listed in the preceding section also apply to this section.)

JORC Code explanation	Commentary
 Mineral tenement and land tenure status Type, reference name/number, location and ownership including agreements or material issues with third parties such as joint ventures, partnerships, overriding royalties, native title interests, historical sites, wilderness or national park and environmental settings. The security of the tenure held at the time of reporting along with any known impediments to obtaining a licence to operate in the area. 	 The Horden Lake Cu-Ni-Au-PGM-Co Project is located approximately 131 km north-northwest of the town of Matagami in the NTS sheet 32K13, James Bay District (Eeyou Istchee James Bay Regional Gouvernment), Quebec. It is located approximately 9.6 km west and 11.6 km west on a winter road from the kilometre 197 on Route 109 (Billy Diamond James Bay Highway), an all-weather road connecting Matagami to the Hydro-Quebec James Bay power complex at Radisson, Quebec. The approximate location of the Horden Lake Deposit (the "Deposit") is UTM 303367mE, 5646592mN, Elevation 259.5m ASL map 32K13 datum NAD83 Zone 18 North, equivalent to 50.9374 °N latitude and 77.7988 °W longitude. The boundaries of the Property have not been legally determined by surveying. Claim outlines are obtained from GESTIM website, the online title management system of the Ministry of Energy and Natural Resources of Quebec. The Project consists of 18 mining claims (CDCs) in two non-contiguous groups, totalling 814.81 ha as of April 26, 2024. The Project is 100 owned by 9426-9198 Quebec Inc, a wholly owned Quebec registered subsidiary of Pivotal Metals Ltd ("Pivotal"). Pivotal does not own the surface rights over the mining claims, these rights remain with the Crown. Based on the current fee schedule, the government fee for renewing the 18 mining claims through the standard 2 year term total C\$1,273, and for the work requirement through the 2 year term is C\$34,500. There is currently enough credit in "Excess Work" (C\$4,606,029.94) that can be applied (distributed) amongst the current mining claims, circumventing the immediate need for the filing of additional exploration expenditures. The 18 mining claims are subject to two (2) separate Net Smelter Return Royalties ("NSR"), defined as a production royalty, each of which is payable at a rate of 1.0% (2% total) from material derived from the Property during production. There are no issues with native title issues, historical sites, wildemess o

$\underset{\mathsf{M} \ \mathsf{E} \ \mathsf{T} \ \mathsf{A} \ \mathsf{L} \ \mathsf{S}}{\operatorname{PIVOTAL}}$

 Exploration done by other parties Acknowledgment and appraisal of exploration by other parties. Geology 	 Exploration to date has been completed by other parties including INCO and Caracle Creek International Consulting Inc. on behalf of Southampton ventures and El Condor Minerals (Kelso et al., 2009; El Condor, 2012). The Competent Person has reviewed reports and files pertaining to the 1960s, 2008 and 2012 exploration work and drilling campaigns but has not independently verified the contained information. Magmatic Cu-Ni-PGE (platinum-group element) sulphide mineralization within the Frotet-Evans
 Deposit type, geological setting and style of mineralisation. 	 Greenstone Belt in the Opatica Subprovince. Dominant rock types are metavolcanic and metasedimentary rocks. Metagabbro occurs as a long and narrow, concordant body and with inclusions of metasedimentary rocks. Granites intrude the metasedimentary and metavolcanic package and are cut by granitic dikes and pegmatites. The youngest rocks in the area are gabbro and diabase dikes. Host of the mineralization is variable between the gabbroic rocks and the footwall metasedimentary rocks, with up to 5% disseminated to massive pyrrhotite, pentlandite, pyrite and chalcopyrite, and blebby sulphides also occur in shear zones within the gabbro, along the contact and within the metasediments (Kelso et al., 2009; El Condor, 2012). Local sphalerite and galena occur in altered gabbro and metasediments (Kelso et al., 2009).
Drill hole Information	• Refer to Table 1 for drill collar information relevant to this ASX announcement. Mineralisation is described
A summary of all information material to the	in the body of the announcement.
understanding of the exploration results including a	• For details of the historical holes referenced in this release, refer to ASX announcement dated 16
tabulation of the following information for all Material	November, 2022 "Outstanding Horden Lake 27.8Mt JORC estimate"
drill holes:	
 easting and northing of the drill hole collar elevation or RL (Reduced Level – elevation above sea level in metres) of the drill hole collar dip and azimuth of the hole down hole length and interception depth hole length. 	
If the exclusion of this information is justified on the	
basis that the information is not Material and this	
exclusion does not detract from the understanding of the	
report, the Competent Person should clearly explain why	
this is the case.	
Data aggregation methods	Reporting of the metal concentrations in drill hole intercepts is done through the weighted averaging of
In reporting Exploration Results, weighting averaging	the assays over the given sample intervals.
techniques, maximum and/or minimum grade	Selection of potential mineralized intervals for drilling (prior to any resource update) are outlined by
truncations (e.g., cutting of high grades) and cut-off	running a grade cut-off of using the same formula as used in the 2022 Technical Report (below).
grades are usually Material and should be stated.	 CuEq = Cu(%) + Ni(%)*2.59 + Au(ppm)*0.63 + Pd(ppm)*0.74.
 Where aggregate intercepts incorporate short lengths of bidb grade results and longer lengths of low grade 	Assumed recovery / US\$ prices:
high-grade results and longer lengths of low-grade	• Cu 90% / \$7,300/t Cu
results, the procedure used for such aggregation should be stated and some typical examples of such	• Ni 80% / \$21,300/t Cu
aggregations should be shown in detail.	 Au 80% / \$1,600/ oz Au Pd 80% / 1,900/oz Pd
assiesations should be shown in detail.	○ Pd 80% / 1,900/oz Pd



CuEq excludes any Pt, Co or Ag credit.
 Criteria are minimum mineralised zones of 1.5m, minimum zone spacings of 3m and maximum waste of 5 m. CuEq 0.3% (lower) and 1.1% (upper) are indicative of the open pit and underground cut-offs used in the calculation of the 2022 Mineral Resource Estimate.
 True widths of the mineralized intercepts are estimated to be 70-100%, but not certain and as such are reported as drill hole core lengths.
• Refer to the body of this ASX Announcement for plans, sections and tabulations of the exploration results
being disclosed.
All results above 0.3% CuEq cut-off have been tabulated in this announcement. The results are considered
representative with no intended bias
• In 2023 and 2024, optical mineralogical examination of 25 samples of rock units (gabbros and
metasediments) and 28 polished mineralized samples (heavy net-textured, semi-massive, to massive sulfides) were performed by Vancouver Petrographics on the historical holes HN-08-05, 26, 27, 29, 30, 37, 38, 71, 73 and 74. Host rocks, as determined from the thin sections, may be roughly grouped into mafic intrusives (mostly gabbro, 7 samples; minor ultramafic, 2 samples, mafic dyke, 2 samples, pegmatite, 1 sample) and meta-sedimentary/minor meta-volcanic rocks (schist/gneiss, 5 samples, meta-psammite, 2 samples, meta-pelite and possible meta-conglomerate, 1 sample each; mafic volcanic, 3 samples; felsic volcanic, 1 sample, as follows (with few exceptions, most of the included fragments in the massive sulfides analysed in the polished thin sections can be similarly ascribed to mainly metasediment and lesser meta-gabbro host rocks, but with less confidence due to their mainly strongly altered and deformed nature). Gabbros will be richer in Amphiboles 50% and Plagioclase, 40%, Melanogabbros and Leuco gabbros will be richer in Feldspars with 55-70%Plagioclase, biotite, sericite and carbonate and occasionally some serpentine. Sulphide mineralization is massive and semi-massive with

$\underset{\mathsf{M} \in \mathsf{T} \; \mathsf{A} \; \mathsf{L} \; \mathsf{S}}{\operatorname{PIVOTAL}}$

	 in fine grained Mg chlorite-quartz ±amphibole-biotite, carbonate -epidote altered rock containing vein-like chalcopyrite-pyrite ±ilmenite-sphalerite. May also observe massive pyrrhotite-chalcopyrite-minor ilmenite/sphene ±sphalerite, with gangues of amphibole-biotite-local plagioclase and quartz, variably altered to chlorite-epidote-sericite, suggestive of former meta-mafic volcanic and meta-sediment. Semi-massive sulfides (pyrrhotite-minor pyrite-chalcopyrite-significant intergranular pentlandite) in a weakly foliated/crenulated matrix of mafic gangues (amphibole-biotite both commonly replaced by Mg-chlorite; minor quartz and virtually fresh, unaltered plagioclase) suggestive of gabbro possibly contaminated by meta-psammite. Also semi-massive sulfides (mainly pyrrhotite-minor chalcopyrite-trace pentlandite-sphalerite) with wall-rock lenses of foliated quartz-chlorite-sericit-relic biotite-minor local carbonate-trace ilmenite suggestive of meta-psammite (?). Polished section examination notes coarse pyrrhotite and within the pyrrhotite grains. Historical exploration in the area included airborne magnetic/EM survey (Noranda Mines 1957/58) and regional airborne geophysical surveys, and 32,229 m of diamond drilling (157 holes) culminating in an historical resource of 1,238,333 t @ 1.91% Cu 0.40% Ni. (Kingswood Resources Inc.) (WGM, 1993; Kelso et al., 2009). These historical resources have not been reviewed by a Competent person and cannot be considered compliant under JORC guidelines. In the early 1970s, INCO performed preliminary flotation testing on five drill core samples from the Horden Lake Deposit. The tests showed recoveries from 85% to 96% Cu with concentrates of Ni, Cu, Ag and traces of Au and platinum-group elements (PGE), demonstrating the presence of significant cobalt from the composite sampling. Copper grades in the concentrate range from 21.5% to 30.4% Cu (WGM, 1993; Kelso et al., 2009; Thompson, 1981). A Fugro DIGHEM EM-Mag survey wa
Further work	• Pending the completed results of the 2024 drilling and geophysics program, additional drilling to test
• The nature and scale of planned further work (e.g., tests	open extensions of the mineralisation.
for lateral extensions or depth extensions or large-scale	• In-fill drilling to improve the confidence and upgrade the categorization of the resources from Inferred to
step-out drilling).	Indicated and eventually Indicated to Measured for future higher level economic studies.
Diagrams clearly highlighting the areas of possible	



extensions, including the main geological interpretations and future drilling areas, provided this information is not	 Metallurgical testwork on fresh core representative of the style of mineralization found to date in the Deposit.
commercially sensitive.	• Mineralogical investigations to better characterize target sulphide mineralization (pyrrhotite, pentlandite, chalcopyrite and pyrite) and secondary sulphides such as galena and sphalerite.
	 In order to gain a better understanding of the structures within the Deposit and the host rocks and their bearing on the distribution and grade of mineralization, a selected number of oriented drill cores should be considered as part of the geotechnical drilling program.
	 Additional specific gravity measurements should be made by an accredited laboratory in order to develop a robust density library for various lithology types and styles of mineralisation Presently being done by ALS Global Laboratory.
	 As much as possible, previous drill core logs (1960s, 2008, 2012 and 2013) should be reviewed prior to beginning a new drilling program and a new set of standardized lithological, alteration, mineralisation and structural codes be determined. Presently included in the database and included.
	 Information and data from the hard copy drill core logs from the 1960s INCO drilling should be digitally captured, reviewed and incorporated into any future modelling and mineral resource estimation.
	 Initiation of an Environmental Baseline Study to be expanded upon as the Project moves toward higher levels of economic evaluations.
	 Completion of an airborne LIDAR (Light Detection And Ranging) survey in order to utilize an accurate Digital Elevation Model (DEM) in future exploration work, technical studies, and future mine planning.
	 Re-examination of the portion of historical drill core which has been consolidated in Val d'Or by Pivotal in 2023.
	 Once the appropriate amount of new diamond drilling has been completed, an updated mineral resource estimate should be generated in order to move the Project forward into a Scoping Study or Pre-Feasibility Study.