

ASX code: MAU ASX Release 20 January 2025

RETRACTION OF PRODUCTION TARGETS

Magnetic Resources NL (Magnetic or the Company) refers to the announcement on 16 January 2025 titled "Increased Lady Julie Gold Project Resource And Project Update"

The Announcement contains forward looking statements in the form of a production target regarding the processing plant design capacity being boosted to 2.75Mtpa. The Company retracts this statement and investors should not rely on that statement.

The Company has also included additional information regarding the resource estimate.

A revised announcement is attached.

This announcement has been authorised for release by Managing Director George Sakalidis.

For more information on the company visit www.magres.com.au

George Sakalidis Managing Director Phone (08) 9226 1777 Mobile 0411 640 337 Email <u>george@magres.com.au</u>



INCREASED LADY JULIE GOLD PROJECT RESOURCE AND PROJECT UPDATE

HIGHLIGHTS

- Magnetic Resources is pleased to provide an update to its flagship Lady Julie Gold Project (LJGP), an exciting new gold development currently in an advanced Feasibility stage. The project is located near Laverton in WA and will comprise three open pits, a CIL processing plant and all associated infrastructure.
- Recent deeper infill drilling at Lady Julie North 4 (LJN4) has significantly increased resource confidence and continuity of mineralisation, whilst also expanding gold inventory (relative to the July 2024 ASX update). This will assist in building a substantial future mining reserve.
- The updated Combined Mineral Resources Estimate (Table 1) for LJGP:
 - \circ 28.11 Mt at 1.93g/t Au containing 1.75Moz of gold at 0.5/1.5g/t cutoffs¹.
 - 75% of the combined resource is now in Indicated category (previously 68%).
- The updated Combined Laverton Region Mineral Resource Estimate (Table 1):
 - \circ 33.14 Mt at 1.81g/t Au containing 1.93Moz of gold at 0.5/1.5g/t cutoffs¹.

		Indicated			Inferred			Total	
	Mt	g/t	OZ	Mt	g/t	OZ	Mt	g/t	oz
LJN4 (open pit)	17.06	2.10	1,154,000	4.37	1.58	226,000	21.43	2.00	1,380,000
LJN4(underground) *	1.14	2.53	93,000	1.03	2.19	73,000	2.17	2.38	166,000
LJN4 Total	18.20	2.13	1,247,000	5.40	1.72	299,000	23.60	2.04	1,546,000
LJC	0.79	1.97	50,200	0.54	1.26	22,000	1.33	1.68	72,200
HN9	2.00	1.29	82,800	1.18	1.25	47,600	3.18	1.28	130,400
LJGP Total	20.99	2.05	1,380,000	7.12	1.61	368,600	28.11	1.93	1,748,600
Other MAU	0.84	0.94	25,230	4.19	1.15	155,160	5.03	1.12	180,390
Laverton Area Grand Total	21.82	2.00	1,405,230	11.32	1.44	523760.00	33.14	1.81	1,928,990

Table 1 Project Mineral Inventory



- On the basis of the strong resource development below the planned open pit, a scoping exercise has been completed to study the potential for operating an underground mine concurrently with the open pit. The study found that a concurrent underground operation producing 550,000tpa of higher-grade ore would add significantly to project value, with total output of 150,000oz pa over an 8-year project life. Commencement of underground access development would be scheduled for year two to minimize the potential for disruption of the main part of the project. More detailed design of access, stoping and fill systems will commence in late January 2025.
- Metallurgical testwork is continuing to optimize the treatment process with differing lithology units.
- A Mining Proposal has been submitted to DEMIRS for approval. The proposal is in support of the application for two new Mining leases and a new Miscellaneous lease covering the remainder of the project footprint (see Figure 1a and b). The combined project area of 1,424Ha is now under application.
- With some late changes to the Feasibility Study, the aim remains to complete the Study by the end Q1 2025.

Note 1:

The cutoff grade is considered appropriate for a large-scale open pit operation and in the case of LJN4, is applied to a depth of 400m below surface. It should be noted that the pit resource does not consider any restraining factors which may influence the final pit design in the feasibility study.

The mineralisation deeper than 400m below surface shows strong continuity and therefore is amenable to underground mining. On the basis of a gold price of A\$3600/oz and economic modelling of an underground operation, a cutoff grade of 1.5g/t Au is considered appropriate and has been applied to this portion of the model. As above, constraints applied to a pit design at Feasibility may lead to an increase in the resource available for underground extraction.



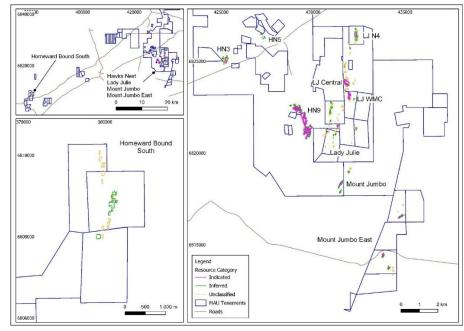


Figure 1a. Overview of Magnetics Laverton Region Resources

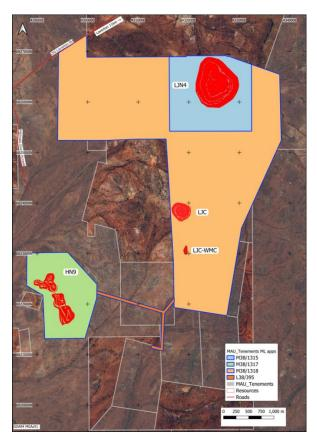


Figure 1b. Overview of the Lady Julie Gold Project Resources and Tenements



LJN4 Resource

The LJN4 Indicated and Inferred Resource of **23.6Mt at 2.04g/t Au for 1,546,000ozs** has a footprint of 750m in strike length and up to 750m in plan projection (Figure 2) and remains open down-dip to the east. Recent drilling results have confirmed the previous interpretation of a moderately east-dipping multi-lode structure. Drilling in the northern part of the deposit has now extended the main ultramafic-hosted lode to a vertical depth of 700m and, importantly, confirmed continuity of the mineralization within this lode. From July to December 2024 18 diamond holes (9,606m) and 3 RC holes (504m) were completed and included in this resource update. 77% of the LJN4 resource is now classified as Indicated. Extensional drilling at LJN4 is continuing.

Technical Summary of the Mineral resource Estimate

Include:

- Table 2: Table of new drill holes and significant intersections used in the MRE
- Figure 2 LJN4 Plan projection showing new diamond drill holes
- Figures 3a, b, c, and d LJN4 cross sections showing changes in the resource model wireframes
- Figure 4 LJN4 Long Section showing resource model block grades
- Figure 5 LJN4 wireframe looking north showing new drill holes

-		
DDH	Depth	Significant Intercepts
MLJDD055	651.9	20.4m @ 1.52g/t from 350.3m, 40.5m @ 1.36g/t from 523.4m
MLJDD056	563.8	22.4m @ 2.03g/t from 500.2m, 14.9m @ 2.5g/t from 383m
MLJDD057	651.6	11m @2.21g/t from 592m
MLJDD058	750.9	18m @ 2.15g/t from 674m
MLJDD059	537.8	23m @ 2.38g/t from 435.2m, 38.7m @ 3.15g/t from 472m
MLJDD060	717.8	11m @ 2.26g/t from 609m
MLJDD063	366.2	13.3m @ 2.13g/t from 277.5m
MLJDD065	450.5	23m @ 5.25g/t from 352.8m
MLJDD066	391.2	26m @ 3.27g/t from 315m
MLJDD067	423.8	12.4m @ 1.89g/t from 332.2m
MLJDD068	303.4	18.8m @ 2.66g/t from 246m

Table 2 New diamond drill holes with significant intersections



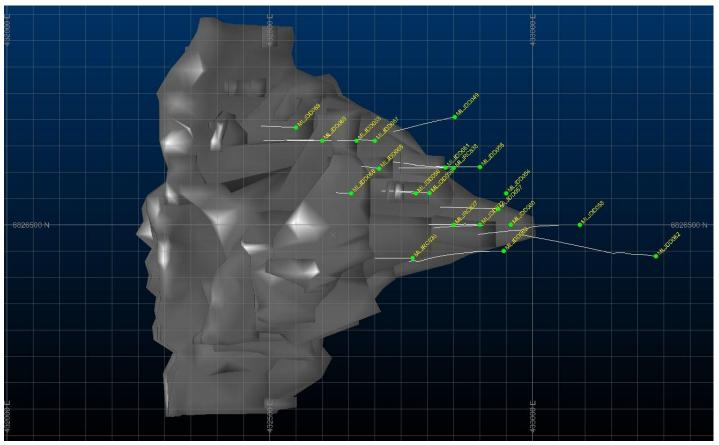
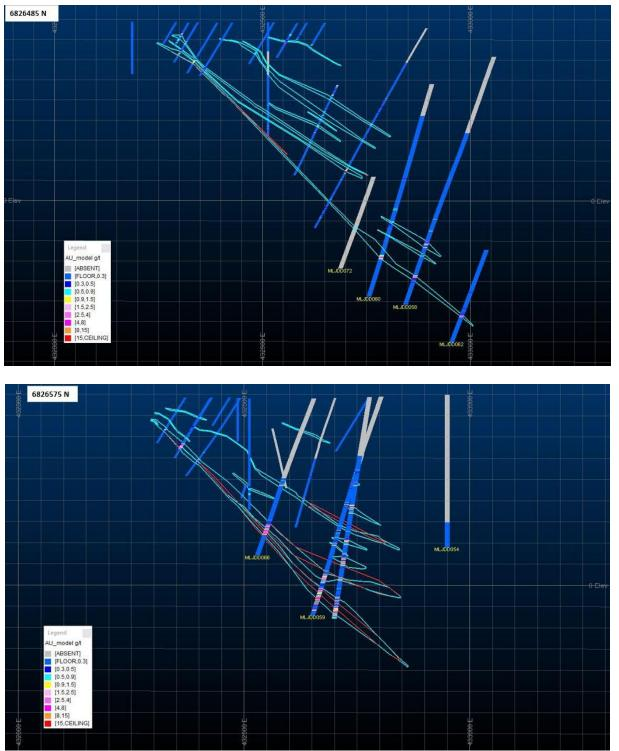


Figure 2 LJN4 Plan projection showing new diamond drill holes







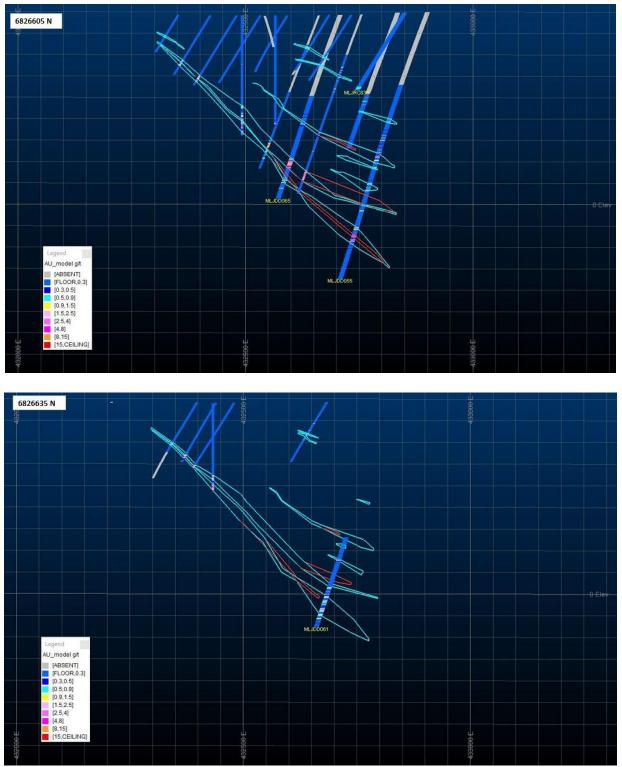


Figure 3a, b, c and d LJN4 Cross Sections showing Current Resource wireframe outlines (blue) and Previous Resource wireframe outlines (red) and New Holes (numbered)






Figure 4 LJN4 Long Section showing resource model block grades

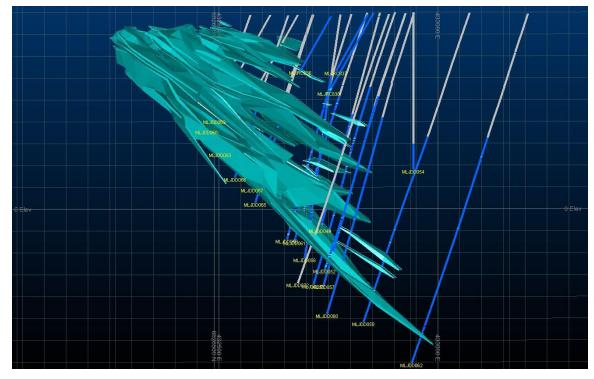


Figure 5 LJN4 wireframe looking north showing new drill holes



The verification and reporting of Mineral Resources on behalf of the Company was completed by its JORC Competent Person, Mr. M Edwards of Blue Cap Mining. The Mineral Resources Estimate has been prepared and reported in accordance with the 2012 Edition of the JORC Code.

Managing Director George Sakalidis commented:

"The LJN4 resource has been the Company's primary drilling focus over recent months with the completion of infill drilling and some extension drilling at depth in the northern part of LJN4, which consists of thick strongly altered zones mainly associated with intensely fuchsite altered ultramafic rock types.

Two deeper holes are being planned testing for deeper extensions of the main ultramafic-hosted lodes, which are still open at depth and one deeper hole beneath the southern breccia- silica-pyrite lode. The LJN4 deposit sits within a regional structure called the Chatterbox Shear Zone that extends over 12km in length within the Magnetic tenements and remains as a prospective target zone where RC drilling has been recently completed.

The Lady Julie Gold Project Pre-Feasibility Study was released to the ASX on 7 March 2024. The project now envisaged and advanced planning is at a scale to provide more credibility to the wider industry and offer more substantial value to shareholders.

Most of the background work has now been completed to take this to feasibility study level of accuracy. The submission of a Mining Proposal and application for Mining Leases are key steps in the regulatory approval process."

COMPETENT PERSON STATEMENT

The information in this report that relates to the Laverton and Homeward Bound Mineral Resource Estimates is based on and fairly represents, information which has been prepared by Mr. Mat Edwards BSc (Hons), MAIG employed by Blue Cap Mining who is a consultant to the Company. Mat Edwards has sufficient experience which is relevant to the style of mineralisation and type of deposit under consideration and to the activity which he is undertaking to qualify as a Competent Person as defined in the 2012 Edition of the 'Australasian Code for Reporting of Exploration Results, Mineral Resources and Ore Reserves'. Mat Edwards consents to the inclusion of this information in the form and context in which it appears in this report.

The information in this report that relates to Exploration Results is based on information compiled by George Sakalidis BSc (Hons), who is a member of the Australasian Institute of Mining and Metallurgy. George Sakalidis is a Director of Magnetic Resources NL. George Sakalidis has sufficient experience which is relevant to the style of mineralisation and type of deposit under consideration and to the activity which he is undertaking to qualify as a Competent Person as defined in the 2012 edition of the 'Australasian Code for Reporting of Exploration Results, Mineral Resources and Ore Reserves'. George Sakalidis consents to the inclusion of this information in the form and context in which it appears in this report.

This announcement has been authorised for release by Managing Director George Sakalidis.

For more information on the company visit www.magres.com.au

George Sakalidis Managing Director Phone (08) 9226 1777 Mobile 0411 640 337 Email george@magres.com.au

 Promising 200m wide 0.7g/t soil geochemistry associated with extensive 1km long NS porphyries at newly named Hawks Nest 9. MAU ASX Release 15 October 2018



- 1.1km NNW Mineralised Gold Intersections at HN9. MAU ASX Release 7 November 2018 2.
- Surface drilled Mineralisation extends to significant1.5km at HN9. MAU Release 20 November 2018 3.
- 4. Hawks Nest Delivers with 8m@4.2q/t Gold from 4m MAU Release 29 January 2018
- Robust Near Surface High-grade Zone of 7m @ 4.5g/t Gold from 5m from 1m splits. MAU Release 5 March 2018 5.
- 6. Hawks Nest Geochemical Survey Outlines Potential Extensions to the Prospective 7m @ 4.5g/t Gold Intersected. MAU Release 20 March 2018
- 7. An 865m RC drilling programme started testing promising 7m at 4.5g/t gold and eight separate anomalous soil geochemical targets at HN5. MAU Release 10 May 2018
- Large Gold Mineralised Shear Zone Greater Than 250m at Hawks Nest 5. MAU Release 9 June 2018 8.
- Gold Geochemical Target Zone Grows to Significant 2km in Length at HN9. MAU Release 7 January 2019 9.
- 10. Significant 2km Gold Target is open to the East on 83% of the 24 Lines Drilled at HN9. MAU Release 4 February 2019
- Significant 2.1km Gold Target Still open to North, South, East and at Depth. MAU Release 25 March 2019 11.
- Gold Target Enlarged By 47% to Significant 3.1km and is still open to the North, East and at Depth. MAU Release 22 May 2019 12.
- 13. HN9 Prospective Zone Enlarged by 170% with Lady Julie Tenements. MAU Release 24 June 2019
- 200m-Wide Gold Zone Open to The Northeast and Very Extensive Surface Gold Mineralisation Confirmed at HN9 Laverton. MAU Release 27 14. June 2019
- 15. 200m Wide Gold Zone Open to the North and New 800m Anomalous Gold Zone defined at HN9 Laverton. MAU Release 4 September 2019 16. Highest Grades Outlined at HN9 and are being Followed Up and Lady Julie Shallow Drilling Commencing Shortly. MAU Release 14 October
- 2019
- 17. Central Part of HN9 Shows Significant Thickening of The Mineralised Zone to 28m. MAU Release 28 November 2019
- Multiple Silicified Porphyry Horizons from Deep Drilling and 57m Mineralised Feeder Zone at MAU Release 17 January 2020 18.
- Very High-Grade Intersection of 4m at 49g/t Adjacent to 70m Thick Mineralised Feeder Zone MAU Release 5 February 2020 19.
- 20 km of thickened porphyry units outlined by ground magnetic interpretation at Hawks Nest 9. MAU Release 9 March 2020 20.
- Further Thick Down Plunge Extensions and NW Extension Shown up at HN9. MAU Release 18 May 2020 21.
- Four Stacked Thickened Porphyry Lodes at HN9. MAU Release 3 August 2020 22.
- High-Grade Intersections in Thickened Zone at HN9. MAU Release 18 September 2020 23.
- Follow up of 16m at 1.16g/t gold from 64m at Lady Julie MAU Release 2 November 2020 24
- Shallow Seismic searching for multiple thickened lodes MAU Release 16 November 2020 25.
- 26. New thicken zone in southern part of Hawks Nest 9. MAU Release 1 December 2020
- 27. Two RC rigs now operating at HN9 and Lady Julie. MAU Release 11 January 2020
- Nine gold targets defined over 14km at HN5, HN6, HN9 and Lady Julie. MAU Release 3 June 2021 28.
- Lady Julie delivers with 38m at 3.6g/t gold from 32m. MAU Release 23 June 2021 29
- 30. Lady Julie North expanded with purchase of tenements. MAU Release 8 June 2021
- Multiple thick and high-grade zones located at Lady Julie. MAU Release 16 August 2021 31.
- 32. Multiple thick high-grade intersections from surface at Lady Julie. MAU Release 14 September 2021
- Thick high-grade intersections are open to the southeast at Lady Julie. MAU Release 22 October 2021 33
- High-grade intersections and vertical shoots at Lady Julie. MAU Release 10 January 2022 34.
- Thicker intersections continue to grow Lady Julie1 and 4 and Homeward Bound. MÁU Release 21 February 2022 35.
- Ten high priority targets & thick intersections Lady Julie. MAU Release 12 April 2022 36.
- Second parallel mineralised structure at Lady Julie Central. MAU Release 11 May 2022 37.
- Lady Julie North 4 delivers with thick intersections. MAU Release 30 May 2022 38.
- Maiden Mineral Resource Estimate. MAU Release 27 June 2022 39.
- Thick 56m at 2.2g/t gold at Lady Julie North 4. MAU Release 20 July 2022 40.
- Drilling commences at Lady Julie North 4. MAU Release 15 August 2022 41.
- 42. Blue Cap Mining to undertake early works. MAU Release 14 September 2022
- Mineralisation expands both to north and east at Lady Julie North 4. MAU Release 27 September 2022 43.
- Early Works progress at Laverton Project. MAU Release 24 October 2022 44.
- High grade thick intersections at Lady Julie projects. MAU Release 17 November 2022 45
- Thickest intersections to date at Lady Julie North 4. MAU Release 21 December 2022 46.
- Positive metallurgical results from Lady Julie. MAU Release 25 January 2023 47.
- 48. Expands mineral resource estimate. MAU Release 3 February 2023
- Early works good progress at Laverton project. MAU Release 15 February 2023 49.
- 50.
- Thick intersections remain open at depth at Lady Julie North 4. MAU Release 20 February 2023
- 51. Thickest intersection of 96m at 1.23g/t Au at Lady Julie North 4. MAU Release 11 April 2023
- Further thick intersections and deeper drilling completed at Lady Julie North 4. MAU Release 14 June 2023 52.
- Best thick intersections to date of 60m at 3.6g/t from 96m at lady Julie North 4. MAU Release 23 June 2023 53.
- High-grade of 30m at 5.53g/t within 52m thick breccia zone. MAU Release 14 July 2023 54.
- Intersection of 31m at 3.5g/t from 160m extends Lady Julie. MAU Release 31 July 2023 55.
- 112m at 1.8g/t gold from 172m extends Lady Julie North 4. MAU ASX Release 7 August 2023 56. 57.
- 40m at 7.2g/t Au from 192m extends Lady Julie North 4. MAU ASX Release 22 August 2023
- 50m thick gold rich breccia and silica pyrite zones at LJN4. MAU ASX Release 8 September 2023 58.
- 59. Thick intersections extend mineralised zones at Lady Julie North 4. MAU ASX Release 26 September 2023
- Best thick intersection to date 126m at 2.8g at LJN4. MAU ASX Release 19 October 2023 60
- 61. Large Grade-Thickness Zone Highlighted at LJN4. MAU ASX Release 2 November 2023
- Significant 107% increase of Resource at Laverton Project. MAU Release 23 November 2023 62
- Mining Lease Application over the Lady Julie North 4 Deposit. MAU ASX Release 13 December 2023 63. 550m Down Dip Extension at Lady Julie North 4(updated). MAU ASX Release 31 January 2024 64.
- Deep intersections continue over the length of Lady Julie. MAU ASX Release 29 February 2024 65.
- A further Boost to LJN4 resource closing in on 1Moz. Mau ASX Release 5 March 2024 66.
- Outstanding value demonstrated by PFS at Lady Julie Project. MAU ASX Release 7 March 2024 67.
- 68. LJN4 Continues to Deliver with Deepest Intersection at 650m. MAU ASX Release 10 May 2024
- LJN4 Northern Zone Grows to Over 600m Down Plunge. MAU ASX Release 13 June 2024 69.



- 70. Best Intersection of 23m at 6.3g/T from 317m at LJN4. MAU ASX Release 27 June 2024
- 71. Lady Julie North 4 1.49moz Resource and still growing MAU ASX Release 02 July 2024
- 72. LJN4 Averages 4700 Ounces Per Vertical Metre From 100m. MAU ASX Release 26 July 2024
- 73. Outstanding value demonstrated by economic update for the Lady Julie gold project 5 August 2024.
- 74. Four multiple high-grade hanging wall intersections from deep drilling in MLJDD056 at LJN4 7 October 2024
- 75. LJN4 main lode mineralisation extends down to an impressive 1km downdip 25 November 2024
- 76. Recent Metallurgical results from LJN4 show strong gold recoveries 5December 2024

All of which are available on www.magres.com.au

This announcement contains forward-looking statements which involve a number of risks and uncertainties. These forward-looking statements are expressed in good faith and believed to have a reasonable basis. These statements reflect current expectations, intentions or strategies regarding the future and assumptions based on currently available information. Should one or more of the risks or uncertainties materialize, or should underlying assumptions prove incorrect, actual results may vary from the expectations, intentions and strategies described in this announcement. No obligation is assumed to update forward-looking statements if these beliefs, opinions and estimates should change or to reflect other future developments.

JORC Code, 2012 Edition – Table 1

Section 1 Sampling Techniques and Data

Criteria	JORC Code explanation	Commentary	/		
Sampling techniques				narises the diffent out at	••
		Hole Type	Holes	Metres	%
		RC	2392	188,774	59.6%
	sondes, or handheld XRF instruments, etc).	RAB	1615	46,722	14.8%
	These examples should not be taken as	AC	980	47,613	15.0%
	limiting the broad meaning of sampling.	DDH	80	27,002	8.6%
	Include reference to measures taken to	RCD	5	893	0.3%
	ensure sample representivity and the appropriate calibration of any measurement	Unk	16	396	0.1%
	tools or systems used.	PER	17	718	0.2%
	• Aspects of the determination of	VAC	735	4494	1.4%
	 mineralisation that are Material to the Public Report. In cases where 'industry standard' work has been done this would be relatively simple (eg 'reverse circulation drilling was used to obtain 1 m samples from which 3 kg was pulverised to produce a 30 g charge for fire assay'). In other cases, more explanation may be required, such as where there is coarse gold that has inherent sampling problems. Unusual commodities or mineralisation types (eg submarine nodules) may warrant disclosure of detailed information. 	 the resournment of the resournment of the resournment of the representation of	rce estimate Resources. T n a dozen otl ported histor procedures, eferred to in es in the mai r 2018). etic's RC dril om a cone sp ne. The cyclo to minimize o and QAQC p gnetic's proto	ner exploration ical drilling and	pleted by were drilled by companies. I relevant lytical methods AMEX reports elease of 7 split is taken d beneath the r are cleaned carried out lustry sound

Historic RC drilling methodology has obtained bulk
 1 metre samples from which composite 4m



Criteria	JORC Code explanation	Commentary
		samples were prepared by spear sampling of the bulk 1m samples. 3kg of the composite sample was pulverized to produce a 50g charge for fire assay for gold. The assay results of the composite samples are used to determine which 1m samples from the rig's cyclone and splitter are selected for fire assay using the same method.
Drilling tochniquos	Drill type (eg core, reverse circulation, open-	• Rotary air blast (RAB) drilling with a blade bit.
techniques	hole hammer, rotary air blast, auger, Bangka, sonic, etc) and details (eg core diameter, triple or standard tube, depth of	 Reverse Circulation (RC) drilling was carried out using a face sampling hammer with a nominal diameter of 140mm.
	diamond tails, face-sampling bit or other type, whether core is oriented and if so, by	• Aircore (AC) drilling.
	what method, etc).	 Diamond Core drilling. Core sizes range from PQ, HQ to NQ depending on conditions. Core is oriented where practicable. Core recovery is measured and recorded.
Drill sample recovery	 Method of recording and assessing core and chip sample recoveries and results assessed. 	 RC sample recoveries are visually estimated qualitatively on a metre-by-metre basis.
	 Measures taken to maximise sample recovery and ensure representative nature of the samples. 	 Various drilling additives (including muds and foams) have been used to condition the RC holes to maximize recoveries and sample quality.
•	 Whether a relationship exists between sample recovery and grade and whether sample bias may have occurred due to preferential loss/gain of fine/coarse material. 	 Insufficient drilling and geochemical data is available at the present stage to evaluate potential sample bias. Drill samples are sometimes wet which may result in sample bias because of preferential loss/gain of fine/coarse material.
Logging	 Whether core and chip samples have been geologically and geotechnically logged to a level of detail to support appropriate Mineral Resource estimation, mining studies and metallurgical studies. Whether logging is qualitative or quantitative in nature. Core (or costean, channel, etc) photography. 	 Lithology, alteration and veining is recorded and imported into the Magnetic Resources central database. The logging is of sufficient standard to support a geological resource. All drill holes were logged in full.
	• The total length and percentage of the relevant intersections logged.	
Sub-sampling techniques and sample	 If core, whether cut or sawn and whether quarter, half or all core taken. If non-core, whether riffled, tube sampled, 	• RC samples are cyclone split to produce a 2-3kg sample. 4m composite samples are prepared by tube sampling bulk 1m samples.
preparation	rotary split, etc and whether sampled wet or dry.	 Core samples are cut using a diamond saw and half core taken for assay, usually in 1m intervals.
	 For all sample types, the nature, quality and appropriateness of the sample preparation technique. 	 Sample sizes are appropriate for the grain size being sampled.
	 Quality control procedures adopted for all sub-sampling stages to maximise representivity of samples. 	



Criteria	JORC Code explanation	Commentary
	 Measures taken to ensure that the sampling is representative of the in-situ material collected, including for instance results for field duplicate/second-half sampling. Whether sample sizes are appropriate to the 	
	grain size of the material being sampled.	
Quality of assay data and laboratory	 The nature, quality and appropriateness of the assaying and laboratory procedures used and whether the technique is considered partial or total. 	 RC samples are assayed using a 50g charge and a fire assay method with an AAS finish which is regarded as appropriate. The technique provides an estimate of the total gold conten.t
tests	• For geophysical tools, spectrometers, handheld XRF instruments, etc, the parameters used in determining the analysis	 Industry standard standards and duplicates are used by the NATA registered laboratory conducting the analyses
	including instrument make and model, reading times, calibrations factors applied and their derivation, etc.	• Certified reference material standards are routinely inserted into the sample stream.
	• Nature of quality control procedures adopted (eg standards, blanks, duplicates, external laboratory checks) and whether acceptable levels of accuracy (ie lack of bias) and precision have been established.	
Verification of sampling	• The verification of significant intersections by either independent or alternative company	 No independent verification of drill intersections has yet been carried out.
and assaying	personnel.The use of twinned holes.	• Twin holes are planned to be drilled.
	 Documentation of primary data, data entry 	 Primary data is entered into an in-house database and checked by the database manager.
	procedures, data verification, data storage (physical and electronic) protocols.	 No adjustment of assay data other than averaging of repeat and duplicate assays
	• Discuss any adjustment to assay data.	 No verification of historically reported drilling has been carried out
Location of data points	Accuracy and quality of surveys used to locate drill holes (collar and down-hole	 Drill collars located by hand- held GPS with an accuracy of +/- 5m.
	surveys), trenches, mine workings and other locations used in Mineral Resource	• Grid system: MGAz51 GDA94.
	estimation.	Topographic control using regional DEM data.
	• Specification of the grid system used.	
	 Quality and adequacy of topographic control. 	
Data spacing • and	• Data spacing for reporting of Exploration Results.	• Drilling was carried out at various spacings at the different deposits and varies from 20m section
distribution		spacing to 10m section spacing at HN9 prospect. For LJC and LJN4, drill section spacing ranges from 25 to 50m.
	for the Mineral Resource and Ore Reserve estimation procedure(s) and classifications applied.	 1m RC samples were composited into 4m composite samples for preliminary assaying.
	Whether sample compositing has been	 1m RC samples were then analysed when 4m composites returned positive results.

Level 1, 44A Kings Park Road, West Perth WA 6005 I PO Box 1388, West Perth WA 6872 Telephone 08 9226 1777 I www.magres.com.au



Criteria	JORC Code explanation	Commentary
	applied.	 Core samples were normally sampled at 1m intervals.
		 Data spacing and distribution is sufficient to establish geological and grade continuity appropriate for Mineral Resource estimation.
Orientation of data in relation to geological structure	achieves unbiased sampling of possible structures and the extent to which this is known, considering the deposit type.	 At all deposits drilling was carried out orthogonal to the known mineralisation trends and where possible holes were angled to obtain true-width intersections. A limited number of vertical diamond holes were completed at LJN4.
	 If the relationship between the drilling orientation and the orientation of key mineralised structures is considered to have introduced a sampling bias, this should be assessed and reported if material. 	 There is currently insufficient evidence to indicate any sampling bias.
Sample security	• The measures are taken to ensure sample security.	 Samples were stored in the field prior to being dispatched to Perth using a commercial freight company.
Audits or reviews	• The results of any audits or reviews of sampling techniques and data.	 No audits or reviews of the sampling techniques and data from historical drilling have been carried out.



Section 2 Reporting of Exploration Results

Criteria	JORC Code explanation	Commentary
Mineral tenement and land tenure status	 Type, reference name/number, location and ownership including agreements or material issues with third parties such as joint ventures, partnerships, overriding royalties, native title interests, historical sites, wilderness or national park and environmental settings. The security of the tenure held at the time of reporting along with any known impediments to obtaining a licence to operate in the area. 	 A full list of all Tenement ID's is provided in the body of the November 2023 report. All tenements are held 100% by Magnetic Resources NL and are in good standing. All are granted tenements with no known impediments to obtaining a licence to operate. Three Mining Leases covering portions of previous exploration and prospecting tenements have been applied for and are pending
Exploration done by other parties	• Acknowledgment and appraisal of exploration by other parties.	 The HN9 and Lady Julie areas have been subject to historical exploration as described in the body of the report.
Geology	• Deposit type, geological setting and style of mineralisation.	 At HN9 and LJ Central, two main gold mineralization styles have been observed: quartz veining and stock working in felsic porphyry and shear-hosted quartz veins on porphyry-amphibolite contacts.
		 At LJN4 significant mineralization is hosted by pyritic polymictic breccias, silica-pyrite alteration and by silicified, quartz veined ultramafics.
		 Mineralisation at Homeward Bound South is associated with the Federation Shear Zone.
Drill hole Information	 A summary of all information material to the understanding of the exploration results including a tabulation of the following information for all Material drill holes: easting and northing of the drill hole collar elevation or RL (Reduced Level – elevation above sea level in metres) of the drill hole collar dip and azimuth of the hole down hole length and interception depth hole length. 	 Exploration results are not being reported in this Mineral Resource Report and have been reported in previous reports.
	justified on the basis that the information is not Material and this exclusion does not detract from the understanding of the report, the Competent Person should clearly explain	



Criteria	JORC Code explanation	Commentary
	why this is the case.	
Data aggregation methods	 In reporting Exploration Results, weighting averaging techniques, maximum and/or minimum grade truncations (eg cutting of high grades) and cut-off grades are usually Material and should be stated. Where aggregate intercepts incorporate short lengths of high-grade results and longer lengths of low- grade results, the procedure used for such aggregation should be stated and some typical examples of such aggregations should be shown in detail. The assumptions used for any reporting of metal equivalent values should be clearly stated. 	 No weighting or cutting of gold values, other than averaging of duplicate and repeat analyses.
Relationship between mineralisation widths and intercept lengths	 These relationships are particularly important in the reporting of Exploration Results. If the geometry of the mineralisation with respect to the drill hole angle is known, its nature should be reported. If it is not known and only the down hole lengths are reported, there should be a clear statement to this effect (eg 'down hole length, true width not known'). 	 Exploration results are not being reported in this Mineral Resource Report. Where possible, drill holes are angled to intersect mineralization close to at right angles to the dip, with intersected width estimated to be close to true width For LIN4 vertical holes, true width is estimated to be 70% of intersected width.
Diagrams	• Appropriate maps and sections (with scales) and tabulations of intercepts should be included for any significant discovery being reported. These should include, but not be limited to a plan view of drill hole collar locations and appropriate sectional views.	 Exploration results are not being reported in this Mineral Resource Report. Maps and sections appropriate to the reporting of a mineral resource are included in the report.



Criteria	JORC Code explanation	Commentary
Balanced reporting	• Where comprehensive reporting of all Exploration Results is not practicable, representative reporting of both low and high grades and/or widths should be practiced avoiding misleading reporting of Exploration Results.	 Exploration results are not being reported in this Mineral Resource Report. .
Other substantive exploration data	 Other exploration data, if meaningful and material, should be reported including (but not limited to): geological observations; geophysical survey results; geochemical survey results; bulk samples size and method of treatment; metallurgical test results; bulk density, groundwater, geotechnical and rock characteristics; potential deleterious or contaminating substances. 	 Additional work beyond that noted in the 25 January 2023 ("Metallurgical Results Lady Julie") report has been undertaken. This includes groundwater and geotechnical aspects associated with designs for open pits. The results of these studies will be reported in the Feasibility Study.
Further work	• The nature and scale of planned further work (eg tests for lateral extensions or depth extensions or large-scale step-out drilling).	 Extensional Infill drilling is on-going and planned at LJN4.
	 Diagrams clearly highlighting the areas of possible extensions, including the main geological interpretations and future drilling areas, provided this information is not commercially sensitive. 	



Section 3 Estimation and Reporting of Mineral Resources

Criteria	JORC Code explanation	Commentary
Database integrity	 Measures taken to ensure that data has not been corrupted by, for example, transcription or keying errors, between its initial collection and its use for Mineral Resource estimation purposes. Data validation procedures used. 	 The drill hole database is managed and validated by Magnetic Resource NL. Drill core is logged, and codes are validated during entry. Assay data is provided digitally by the laboratory and automatically uploaded to the database. The data is stored in an MS Access database system and exported when required. Drill hole data was provided to Blue Cap Mining in MS Access database system.
Site visits	 Comment on any site visits undertaken by the Competent Person and the outcome of those visits. If no site visits have been undertaken 	 No Site visits were undertaken during the new drill programs.
Geological interpretation	 indicate why this is the case. Confidence in (or conversely, the uncertainty of) the geological interpretation of the mineral deposit. Nature of the data used and of any assumptions made. The effect, if any, of alternative interpretations on Mineral Resource estimation. The use of geology in guiding and controlling Mineral Resource estimation. The factors affecting continuity both of grade and geology. 	 There is reasonable confidence in the interpretation of the porphyries, shear zones and breccia zones, and in the continuity of the various domains. Both drilling and mapping of old workings where possible have been utilised in arriving at an understanding of the orientation and nature of mineralisation. 3D geological models have been constructed at HN9, LJ Central and LJN4 to assist in control of interpolation of gold grades.
Dimensions	• The extent and variability of the Mineral Resource expressed as length (along strike or otherwise), plan width, and depth below surface to the upper and lower limits of the Mineral Resource.	 The areas containing mineralisation vary by deposit and are summarised below. Deposit Length Width Depth Hawks Nest9 2,100 200 130 Lady Julie 6,600 850 600 Hawks Nest3 650 80 600 Hawks Nest3 600 50 90 Mount Jumbo 1,600 200 120 Mineralisation extends up to 250m below the topographic surface.
Estimation and modelling techniques	• The nature and appropriateness of the estimation technique(s) applied and key assumptions, including treatment of extreme grade values, domaining, interpolation parameters and maximum distance of extrapolation from data points. If a computer assisted estimation method was	 Geological block models were constructed using Datamine software. The estimation process was carried out using Inverse distance functions in Datamine software. The search ellipse was 120x80x20m, The minimum number of samples is 5 in pass 1, 5 in pass 2 and 1 in pass 3. Maximum number of samples is 10 in all passes.

Level 1, 44A Kings Park Road, West Perth WA 6005 I PO Box 1388, West Perth WA 6872 Telephone 08 9226 1777 I www.magres.com.au



Criteria	JORC Code explanation	Commentary
	 chosen include a description of computer software and parameters used. The availability of check estimates, previous estimates and/or mine production records and whether the Mineral Resource estimate takes appropriate account of such data. The assumptions made regarding recovery of by-products. Estimation of deleterious elements or other non-grade variables of economic significance (eg sulphur for acid mine drainage characterisation). In the case of block model interpolation, the block size in relation to the average sample spacing and the search employed. Any assumptions behind modelling of selective mining units. Any assumptions about correlation between variables. Description of how the geological interpretation was used to control the resource estimates. Discussion of basis for using or not using grade cutting or capping. The process of validation, the checking process used, the comparison of model data to drill hole data, and use of 	 A top cut for Au was determined from review of log probability plots. It varies between 10 and 32 g/t depending on domain and deposit. The estimation process was validated by comparing global block grades with the average composite grades, visual checks comparing block grades with raw assay data and swathe plots. All methods showed good correlation between drill data and block model. Estimation of sulphur for acid mine drainage characterization has been carried out at HN9, LI Central and LIN4.
Moisture	 reconciliation data if available. Whether the tonnages are estimated on a dry basis or with natural moisture, and the method of determination of the moisture content. 	 All tonnages are estimated on a dry basis and moisture content is not considered in the resource estimate.
Cut-off parameters	• The basis of the adopted cut-off grade(s) or quality parameters applied.	 The majority of the resource has been reported at 0.5 g/t Au cutoff. This is based on a potential incremental processing cost and estimated gold recovery only. Mineralisation in LJN4 below 0m RL has been classified as underground potential. This material shows strong continuity and potential for mining – a cutoff grade of 2g/t Au has been applied.
Mining factors or assumptions	 Assumptions made regarding possible mining methods, minimum mining dimensions and internal (or, if applicable, external) mining dilution. It is always necessary as part of the process of determining reasonable prospects for eventual economic 	 The resource is reported in-situ with no dilution or mining recovery factors applied.



Criteria	JORC Code explanation	Commentary
	extraction to consider potential mining methods, but the assumptions made regarding mining methods and parameters when estimating Mineral Resources may not always be rigorous. Where this is the case, this should be reported with an explanation of the basis of the mining assumptions made.	
Metallurgical factors or assumptions	 The basis for assumptions or predictions regarding metallurgical amenability. It is always necessary as part of the process of determining reasonable prospects for eventual economic extraction to consider potential metallurgical methods, but the assumptions regarding metallurgical treatment processes and parameters made when reporting Mineral Resources may not always be rigorous. Where this is the case, this should be reported with an explanation of the basis of the metallurgical assumptions made. 	 Metallurgical parameters have not been factored into this Mineral Resource Estimate. For the purposes of generating optimal pits to assess whether there are reasonable prospects of extraction of the resource, a plant recovery of 93%/93%/92% for oxide/transition/fresh respectively has been assumed on the basis of metallurgical testwork.
Environmental factors or assumptions	 Assumptions made regarding possible waste and process residue disposal options. It is always necessary as part of the process of determining reasonable prospects for eventual economic extraction to consider the potential environmental impacts of the mining and processing operation. While at this stage the determination of potential environmental impacts, particularly for a greenfields project, may not always be well advanced, the status of early consideration of these potential environmental impacts should be reported. Where these aspects have not been considered this should be reported with an explanation of the environmental assumptions made. 	 Environmental considerations have not been factored into this Mineral Resource Estimate.
Bulk density	• Whether assumed or determined. If assumed, the basis for the assumptions. If determined, the method used, whether wet or dry, the frequency of the measurements, the nature, size and representativeness of the samples.	 Density is assigned on the basis of oxidation state Transported 1.60 t/m³. Oxide 1.90 t/m³. Transition 2.32 t/m³. Fresh
	• The bulk density for bulk material must have been measured by methods that	



Criteria	JORC Code explanation	Commentary
	 adequately account for void spaces (vugs, porosity, etc), moisture and differences between rock and alteration zones within the deposit. Discuss assumptions for bulk density estimates used in the evaluation process of the different materials. 	
Classification	 The basis for the classification of the Mineral Resources into varying confidence categories. Whether appropriate account has been taken of all relevant factors (ie relative confidence in tonnage/grade estimations, reliability of input data, confidence in continuity of geology and metal values, quality, quantity and distribution of the data). Whether the result appropriately reflects the Competent Person's view of the deposit. 	 The Mineral Resource has been classified in the Indicated and Inferred categories, in accordance with the 2012 Australasian Code for Reporting of Mineral Resources and Ore Reserves (JORC Code). A range of criteria has been considered in determining this classification including: Geological continuity; Data quality; Drill hole spacing; Modelling technique; Estimation properties including search strategy, number of informing data and average distance of data from blocks. Indicated category is generally (subject to continuity) assigned to blocks within areas of 25m drill spacing, while Inferred material has up to ~50m drill spacing. Blocks with more widely spaced drill spacing are estimated but are not classified as part of the Mineral Resource. The mineral resource estimate appropriately reflects the Competent Person's views of the deposit.
Audits or reviews	• The results of any audits or reviews of Mineral Resource estimates.	 The current model has not been audited by an independent third party.
Discussion of relative accuracy/ confidence	 Where appropriate a statement of the relative accuracy and confidence level in the Mineral Resource estimate using an approach or procedure deemed appropriate by the Competent Person. For example, the application of statistical or geostatistical procedures to quantify the relative accuracy of the resource within stated confidence limits, or, if such an approach is not deemed appropriate, a qualitative discussion of the factors that could affect the relative accuracy and confidence of the estimate. The statement should specify whether it relates to global or local estimates, and, if local, state the relevant to technical and economic evaluation. Documentation should include 	 The resource estimate is deemed to be an accurate reflection of both the geological interpretation and tenor of mineralisation within the deposit. The mineral resource statement relates to a global tonnage and grade estimate. Grade estimates have been made for each block in the block model. No production data is available.



Criteria	JORC Code explanation	Commentary
	assumptions made and the procedures used.	
	 These statements of relative accuracy and confidence of the estimate should be compared with production data, where available. 	