

HIGH GRADE GOLD RESULTS FROM PREVIOUS EXPLORATION AT MT EPHRAIM, NUNDLE

OUTSTANDING HISTORICAL DATA FROM A PROSPECT UNTOUCHED BY DRILLING HIGHLIGHTS

- Historical data from the Hanging Rock field (Nundle Project) has identified rock chip sampling from the Mt Ephraim deep – lead gold mine, a target area identified from the LiDAR survey
- Rock chip samples from quartz veining within the Mt Ephraim pit floor returned highly anomalous gold results, along with significant silver, copper, bismuth and anomalous tellurium
 - including individual results of 15.7g/t, 20.3g/t and 39.1g/t Au
- The multi element anomalism at Mt Ephraim suggests the potential for large scale intrusion related Au – Cu mineralisation hosted in the basement Mt Ephraim granodiorite
- Ground truthing of the Mt Ephraim target area will be prioritised, along with the 6.7km cumulative strike of line of gold lodes at Hanging Rock featuring ~550 historical pits and shafts

Cosmo Metals Ltd ("Cosmo" or the "Company") (ASX: CMO) is pleased to announce the results of the compilation of previous exploration data across the historic Nundle Goldfield, following the release of the interpretation of the high-density light detection and ranging (LiDAR) survey data for this area¹. The Nundle Project (**Nundle**), prospective for gold - antimony and copper, covers an area of 259.1km² straddling the regional scale Peel Fault in the New England Orogen of New South Wales (**NSW**).

Historical rock chip sampling at the Mt Ephraim deep – lead gold mine within the Hanging Rock field returned highly anomalous gold results, with six of nine quartz vein related samples containing greater than 1.76g/t Au and **up to 39.1 g/t Au**, along with significant silver, copper, bismuth and anomalous tellurium. Ground truthing of the Mt Ephraim target area, which is showing potential for large scale intrusion related Au – Cu mineralisation, along with the broader underexplored Hanging Rock field, is being prioritised.

Cosmo's Managing Director, Ian Prentice commented:

"The interpretation of the LiDAR data at Nundle highlighted the scale of the historical activity in the Nundle Goldfield and helped to further focus attention in this area, with the discovery of the outstanding gold and multi element results from previous explorers at the Mt Ephraim area highlighting the opportunities within this underexplored area. The multi element geochemical signature we are seeing in this data opens up the potential for large scale intrusion related Au - Cu mineralisation at the Mt Ephraim area, a compelling target for follow up exploration. Ground truthing of this under explored area is being prioritised."

Cosmo Metals Level 1, 51 Colin St West Perth WA 6005 cosmometals.com.au

Telephone: +61 (8) 6400 5301 Email: <u>admin@cosmometals.com.au</u> ASX: CMO

1

¹ Refer CMO ASX announcement dated 19/06/2025



CAUTIONARY STATEMENT - HISTORICAL EXPLORATION RESULTS

The historical results presented in this release include exploration results collected between approximately 1984 - 2008. While drilling, sampling protocols and assay QAQC procedures generally match industry standards at the time the work was done, they are not consistent with current industry practice required to meet the 2012 JORC code for reporting of exploration results. As such these results are stated here to provide an indication of the exploration potential of the Bingara and Nundle tenements. The estimates of the quantity and grade of mineralisation for the Bingara and Nundle tenements referred to in this announcement are "historical estimates" within the meaning of the ASX listing rules and are not reported in accordance with the JORC Code 2012.

Cosmo notes that a competent person has not done sufficient work to disclose the corresponding exploration results in accordance with the JORC Code 2012; it is uncertain that following evaluation and further exploration work that the historical estimates will be able to be reported as mineral resources in accordance with the JORC Code 2012; it is possible that following further evaluation and/or exploration work that the confidence in the prior reported exploration results may be reduced when reported under the JORC Code 2012; that nothing has come to the attention of Cosmo that questions the accuracy or reliability of the former owner's exploration results, but Cosmo is in the process of independently validating the previous owner's exploration results and therefore is not to be regarded as reporting, adopting or endorsing those results. Cosmo will continue to review and validate the data to enable the results to be reported in accordance with the JORC Code 2012.

The levels of gold and copper reported, from past activities, are a key factor in guiding Cosmo's exploration strategy. The previous activity, which produced these results, involved multiple rounds and styles of surface sampling, and drilling. The results are considered to have been generated from work programs representing usual industry practice for the time they were collected and analysed at commercial laboratories which service the mineral exploration industry. In the professional opinion of the Competent Person, Cosmo has, however, done sufficient verification of the data, to provide sufficient confidence that drilling, sampling and assays were performed to adequate industry standards and is fit for the purpose of planning exploration programs and generating targets for further investigation.

The Competent Person named in this announcement has confirmed that the information in this announcement is an accurate representation of the available data.



NUNDLE GOLDFIELD – HANGING ROCK FIELD

Interpretation of the preliminary data from the LiDAR survey flown over the portion of the Nundle Goldfield within Cosmo's Nundle Project identified a total estimated strike length of 6.7 km of hard rock lodes outlined by over 550 pits and shafts in the Hanging Rock field² (refer Figure 1). The Hanging Rock field is characterised by multiple lines of hard rock lodes, significant deep-lead areas of historic hydraulic sluice mining and extensive historic mining of rivers and creeks for alluvial gold.

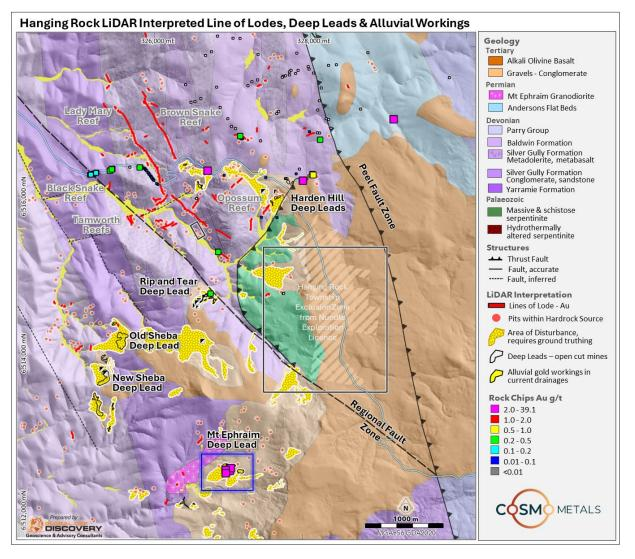


Figure 1. Hanging Rock field LiDAR Interpretation with Lines of Lode, Deep-leads and Alluvial Workings on regional geology

The Hanging Rock field contains 6 separate deep-lead areas with 31 open cut deep-lead gold mines evident. The deep-lead paleo-alluvial deposits have been mined and hydraulically sluiced over two periods between 1899 to 1901 and between 1935 to 1944 with a recorded production of 165.66 kg of gold (refer Figure 1). The footprint of these deep-lead mines covers an impressive area of ~82,000m² with auriferous pebble and cobble clast deep-lead (paleo-alluvial) bearing deposits ranging from 7.0 to 40 m thick¹ (refer Appendix 1, Table 2).

Ongoing compilation, verification and analysis of historical production data and previous modern exploration from the Hanging Rock field has identified compelling information from the Mt Ephraim deep-leads;

² Refer CMO ASX announcement dated 19/06/2025



- NSW Mines Department records document historic gold production from alluvial gold in the deepleads via sluicing plus 0.4 kg gold recovered from crushing an unknown weight of quartz mineralised vein material from the pit¹.
- Reconnaissance rock chip sampling in 2007 from a previous explorer within the Mt Ephraim deeplead gold mine² (refer Appendix 1, Table 1) returned significant assays of Au-Ag-Cu-Bi and anomalous Te and Mo (see Figure 2; Appendix 1, Table 1). Six of the nine quartz vein samples returned assays greater than 1.76g/t Au, including top results of 15.7g/t, 20.3g/t and 39.1g/t Au.
 - In addition, sampling of iron oxide fractures (±quartz veining) in weathered granite outcrop from within the pit floor returned assays of up to 2.52g/t Au. The tenement was relinquished, and no follow-up of these assay results is recorded.
- While some of the vein textures are reported as white massive quartz, a number of the sample descriptions report **crustiform banded epithermal textures** with gossanous fill and visible secondary Cu minerals chalcocite and malachite.

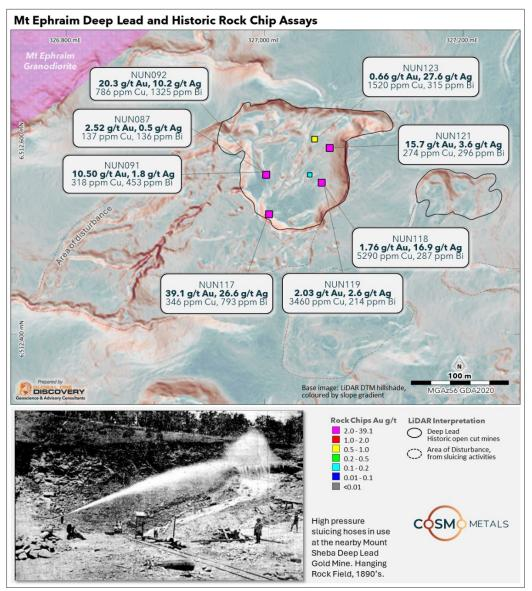


Figure 2. Hanging Rock field – Mt Ephraim deep-lead gold mine rock chip samples

Combined this information suggests an outcropping primary source for this high-grade mineralisation is potentially adjacent to or underlying the Mt Ephraim pit floor and may be related to the I-type Mt Ephraim granite mapped immediately to the west of the pit (refer Figure 2).



The multielement signature of the samples from the Mt Ephraim pit, characterised by Au-Ag-Cu-Bi-Te-Mo, presents a distinct geochemical signature within the Nundle Goldfield that is more characteristic of intrusion related gold (IRGS) mineralisation (refer Figure 3) than the Au-Sb-W (Hg) signature characteristic of the epizonal orogenic gold style of mineralisation that dominates across the Nundle Goldfield³ (refer Figure 4).

IRGS is a class of Au (Ag-Cu) deposits that include a range of deposit styles, including multi-million ounce bulk mineable and high-grade open pit and underground mines globally. Many systems overseas contain greater than 3 Moz Au⁸ and include high-grade examples like Pogo in Alaska (geological resource 9.98 Mt at 17.8 g/t Au⁹). This deposit class also includes important examples from Eastern Australia including the Kidston gold mine in North QLD that has recorded production of 23.7 mt at 2.08 g/t Au and a remaining resource of 42.6 mt at 1.43 g/t Au and 1.85 g/t Ag^{11,12} and the historic Timbarra Gold mine in North Eastern NSW with a 13.65 Mt at 0.95 g/t gold resource and a pre-mining proved and probable Reserve of 10.06 Mt at 1.01 g/t gold¹⁰.

The Mt Ephraim interpretations will need to be ground truthed but if the previous explorer's observations and assay results are confirmed by Cosmo it will present an exciting new conceptual target type for exploration at the Nundle Project.

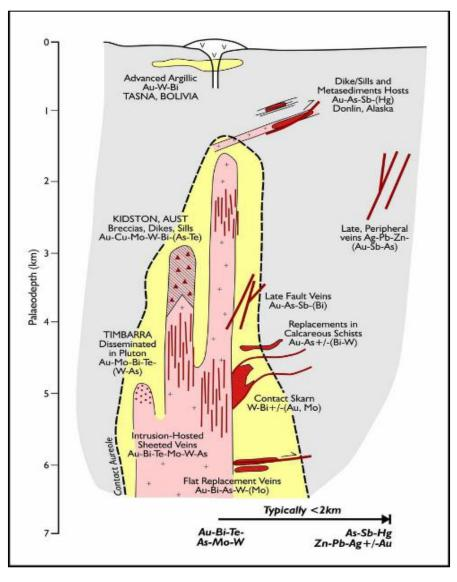


Figure 3. Diagram Showing Exploration Zoning Model for Intrusion Related Gold Systems, Robert et al (2007), Modified from Lang et al (2000)

³ Refer CMO ASX announcement dated 19/06/2025



ESTIMATED FORWARD WORK PROGRAMS

An early focus of the future work program at Nundle will involve initial ground truthing of the extensive but underexplored Hanging Rock field of hard rock lodes, deep-lead mineralisation and alluvials, with an **initial focus on the Mt Ephraim deep-lead mine**. Records indicate that there has been limited systematic exploration across the Hanging Rock field and no modern drill testing.

This work will also assess the extension of the extensive deep-leads under the capping younger basalts and the assessment of potential hard rock sources that are not exposed and therefore were not exploited by the historical mining operations.

This work is expected to lead to **systematic rock chip sampling and geological mapping** of accessible priority target areas **with the aim of defining drill targets**.

The balance of the detailed LiDAR coverage over Nundle will be subject to high level interpretation and analysis, with the results of this work to be released in due course.

NUNDLE GOLDFIELD – OVERVIEW

The Nundle Goldfield was discovered in 1852, although alluvial gold may have been discovered as early as 1849³. The field was primarily worked in two periods from 1852 to 1901 and again from the 1930's to the 1940's. Historic production records for the Nundle field are incomplete with recorded production of only 8t alluvial and 2t reef/lode gold³ (**>300,000 oz Au in total**). This tally is thought to understate the significance of actual production from the field given there are over 80 recorded hard rock lodes in the Nundle Goldfield⁴.

The extent of hard rock and alluvial workings evident in the LiDAR imagery seems to support the expectation **that historical records materially understate previous gold production from Nundle**.

Interpretation of the preliminary LiDAR data across the Nundle Goldfield within Cosmo's tenure has identified⁴:

- 803 hard rock shafts and pits defining a cumulative total of 9.2 strike km of hard rock lodes
- 6 clusters of 31 large deep-lead pits with a cumulated footprint area of ~82,000 m²
- 10.3 linear kms of current creeks and river systems historically worked for alluvial gold

In the Hanging Rock field the lines of lodes are hosted by meta dolerite intrusive bodies and volcanoclastic sediments. The lodes form two parallel prominent WNW oriented lines of workings, with evidence of several less strike continuous ENE lode trends as well. The WNW trending lodes strike to the ESE under post mineral deep-leads preserved by capping 54.7- 43.4 Ma Eocene age basalts.

The Hanging Rock field is localised in an approximate 20km² area focused on a regional scale structural confluence of the NNW oriented Peel Fault suture zone and a large WNW oriented regional scale fault that is subparallel to the trend of the Hanging Rock lode system.

Uniquely in this area a large, possibly structurally bound, block of serpentinite is located west of the Peel Fault, possibly representing a frontal thrust against the 255.3 ma (Permian age) Mt Ephraim granodiorite I type stock⁵. This structural setting and juxtaposition of chemically reactive lithologies with a potential heat engine and metal source of the I type Mt Ephraim granodiorite is considered a very permissive setting for the development of lode and bulk minable styles of gold mineralisation.

⁴ Refer CMO ASX announcement dated 19/06/2025



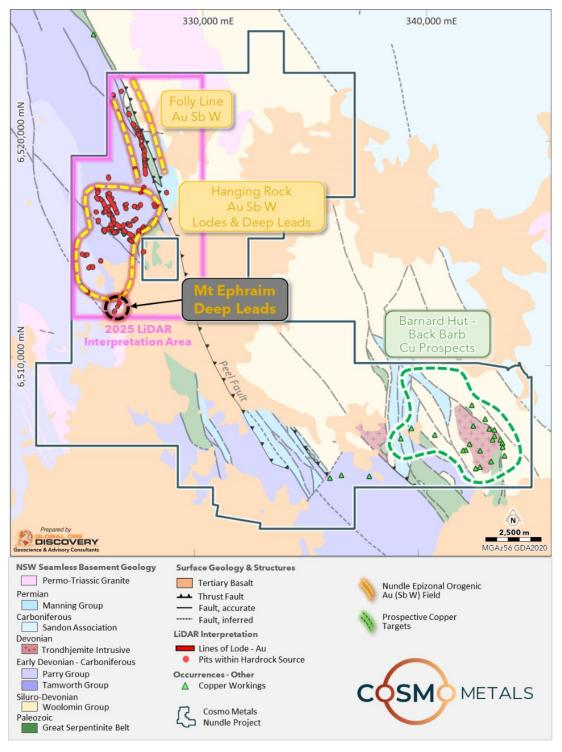


Figure 4. Nundle Project with prospect areas on regional geology showing LiDAR Interpretation Area

The Folly Line is characterised by predominantly hard rock lode workings with minor alluvial and one small area of recorded deep-lead workings. LiDAR interpretation has defined a 2.2 km north-south strike length, consisting of the historic Trevena pits and shafts, Rowdy Gully, Golden Gate, Gap, Duke of York and Bonds Reef workings, with a cumulative total of 2.5 kms of lodes defined by over 240 historic shafts, open cut mines and pits.

LiDAR interpretation also suggests the distribution of intermittent pits and possible areas of alluvial workings may extend the strike extent of the Folly Line trend a further 1.7 km to the north (for a possible total trend length of up to 3.9km) to incorporate the historic Zwers Scheelite mine that has a recorded historic production of >4.30t of Sb⁴.



From the Gap prospect north, the Folly Line deflects to the north north-west following the regional scale Peel Fault terrain boundary, creating a very permissive setting for mineralisation where structurally prepared chemically reactive ultramafic serpentinite is juxtaposed against meta dolerite and volcanoclastic sandstones. Historic mapping in this area has outlined a +800m long zone of intense carbonate-fuschite-silica (Listvenite) alteration characteristic of Mother Lode style orogenic gold systems that have produced large quantities of hard rock and alluvial gold globally^{6,7}.

Through this section the character of the Folly Line trend changes with several sub parallel lines of shafts and pits hosted within the serpentinite and the volcanoclastic sandstones suggesting a left stepping jog has developed along this contact, hosting subparallel lodes and zones of sheeted or stockwork veining. This is interpreted as a very prospective under explored setting for potential bulk minable and high-grade lode gold mineralisation.

This announcement is authorised for release to the ASX by the Board of Cosmo Metals Ltd.

For further information please contact: Ian Prentice - Managing Director Cosmo Metals Phone +61 8 6400 5301 Email: admin@cosmometals.com.au Website: cosmometals.com.au

in Follow CMO on LinkedIn

X Follow CMO on X



COMPETENT PERSON'S STATEMENT

The information in this announcement that relates to historical results in respect of the Bingara and Nundle projects is based on information compiled by Mr Ian Prentice, who is a Member of the Australasian Institute of Mining and Metallurgy (AusIMM). Mr Prentice is a director of Cosmo Metals. Mr Prentice has sufficient experience which is relevant to the style of mineralisation and type of deposit under consideration and to the activity which he is undertaking to qualify as a Competent Person as defined in the 2012 Edition of the 'Australasian Code for Reporting of Exploration Results, Mineral Resources and Ore Reserves'. Mr Prentice consents to the inclusion in this announcement of the matters based on his information in the form and context in which it appears.

COMPLIANCE STATEMENT

This announcement contains information on the Nundle Project extracted from the ASX market announcements dated 12 February 2025, 11 March 2025, 3 April 2025, 22 April 2025 and 19 June 2025 and reported by the 2012 edition of the "Australasian Code for Reporting of Exploration Results, Mineral Resources and Ore Reserves" (2012 JORC Code) and available for viewing at www.cosmometals.com.au. This news release contains references to historic exploration results on the Bingara and Nundle projects that was not performed by the company. CMO is in the process of validating this exploration in the context of reporting standards for the 2012 JORC code but has included reference to these results in this news release to inform shareholders as an indication of potential grade and widths of mineralisation at the project.

CMO confirms that it is not aware of any new information or data that materially affects the information included in any original ASX market announcement.

FORWARD LOOKING STATEMENT

This announcement contains 'forward-looking information' that is based on the Company's expectations, estimates and projections as of the date on which the statements were made. This forward-looking information includes, among other things, statements with respect to the Company's business strategy, plans, development, objectives, performance, outlook, growth, cash flow, projections, targets and expectations, mineral reserves and resources, results of exploration and related expenses. Generally, this forward-looking information can be identified by the use of forward-looking terminology such as 'outlook', 'anticipate', 'project', 'target', 'potential', 'likely', 'believe', 'estimate', 'expect', 'intend', 'may', 'would', 'could', 'should', 'scheduled', 'will', 'plan', 'forecast', 'evolve' and similar expressions. Persons reading this announcement are cautioned that such statements are only predictions, and that the Company's actual future results or performance may be materially different. Forward-looking information is subject to known and unknown risks, uncertainties and other factors that may cause the Company's actual results, level of activity, performance or achievements to be materially different from those expressed or implied by such forward-looking information.



REFERENCES

- 1. Geological Survey of New South Wales Department of Mineral Resources. 1987. Mineral Deposit Data Sheets and Metallogenic Study. Minister for Mineral Resources 1987.
- 2. Paul Maher, 2007. Nundle Project EL6004 and EL6118 Final Annual Technical Report for the Period 3rd October 2006 to 2nd October. 2007. Cortona Resources Ltd
- 3. Webber C.R., 1979. Quarterly Notes, Geological Survey of New South Wales, Department of Mineral Resources and Development
- 4. Brown R.E., Brownlow J.W. & Krynen J.P. 1992. Manilla Narribri 1:250 000 Metallogenic Map SH/56-9, SH/55-12: Metallogenic Study and Mineral Deposit Data Sheets. 319 pp. Geological Survey of New South Wales, Sydney
- Waltenberg, K., Blevin, P. L., Bodorkos, S. and Cronin, D. E. 2015. New SHRIMP U–Pb zircon ages from the New England Orogen, New South Wales: July 2014–June 2015. Record 2015/28. Geoscience Australia, Canberra; Report GS2015/1124. Geological Survey of New South Wales, Maitland. http://dx.doi.org/10.11636/Record.2015.028
- F. P. Bierlein, H. J. Northover, D. I. Groves, R. J. Goldfarb & E. E. Marsh. 2008. Controls on Mineralisation in the Sierra Foothills Gold Province, Central California, USA: a GIS-based Reconnaissance Prospectivity Analysis, Australian Journal of Earth Sciences, 55:1, pp 61-78, DOI: 10.1080/08120090701581398
- Elena V. Belogub, Irina Yu. Melekestseva, Konstantin A. Novoselov, Mariya V. Zabotina, Gennady A. Tret'yakov, Victor V. Zaykov, Anatoly M. Yuminov. 2017. Listvenite-related gold deposits of the South Urals (Russia): A review, Ore Geology Reviews, Volume 85, pp 247-270. ISSN 0169-1368, <u>https://doi.org/10.1016/j.oregeorev.2016.11.008</u>.
- 8. Smith, Moira, John F.H. Thompson, Jason Bressler, Paul Layer, James K. Mortensen, Ichiro Abe, and Hidetoshi Takaoka. 1999. "Geology of the Liese Zone, Pogo Property, East-Central Alaska." *SEG Discovery* (38): 1–21.
- Roberts, P.S., Smith, M.T., Thompson, J.F.H. and Bressler, J.R., 2001 The Pogo gold deposit a discovery case history: *in* Yates K (Ed.), 2001 NewGenGold 2001, Conference, Perth, Western Australia, 26-27 November 2001, *AMF*, *Adelaide*, Proceedings volume, pp. 161-170.
- 10. R.Mustard. 2004 Textural mineralogical and geochemical; variation in the zoned Timbarra Tablelands pluton, New South Wales. Australian Journal of earth sciences (2004) 51, 385-405.
- 11. Baker E M, Andrew A S 1991 Geologic, fluid inclusion, and stable isotope studies of the Gold-bearing breccia pipe at Kidston, Queensland, Australia: in Econ. Geol. v86 pp 810-830
- 12. Baker E M, Tullemans F J 1990 Kidston Gold deposit: in Hughes F E (Ed.), 1990 Geology of the Mineral Deposits of Australia & Papua New Guinea The AusIMM, Melbourne Mono 14, v2 pp 1461-1465



About Cosmo Metals Ltd

Cosmo Metals Ltd (Cosmo; ASX: CMO) is an ASX-listed gold and base metals exploration company with key projects located in WA and NSW.

Cosmo is advancing the underexplored and highly prospective Bingara and Nundle gold-antimony and copper projects which cover an area of ~743km² in the New England Orogen of northern NSW.

While several high-grade gold, antimony, copper and gold deposits have historically been discovered and mined across the Bingara and Nundle Projects, there has been only sporadic exploration since the 1970's with no drilling in ~30 years.

Cosmo is also advancing work on the Kanowna Gold Project (KGP) located about 13 km north of Kalgoorlie and adjacent to the 7moz Au Kanowna Belle gold mine. Cosmo also owns the advanced Yamarna Project in the Eastern Goldfields region which contains significant intrusive-hosted base metal mineralisation, including the Mt Venn Cu-Ni-Co deposit.

Cosmo is supported by a strong technical team who are advancing exploration on multiple fronts.





Appendix 1

Table 1: Mt Ephraim Rock Chip Samples.

Company	Year	Prospect	Sample ID	Easting MGA2020	Northing MGA2020	Sample Type	Au g/t	Ag g/t	As ppm	Sb ppm	Te ppm	Cu ppm	Pb ppm	Zn ppm	Bi ppm	Mo ppm	W ppm	Lith Code	Summarised Description
						Rockchip													Siltstone with low temperature crustiform
BIG ISLAND MINING LTD	2007	Mt Ephraim	NUN085	327001	6512562		0.07	0.0	44	N.A.	N.A.	100	5	13 2	N.A.	2	N.A.	SILT	stockwork veining
						Rockchip													Weathered granite outcrop with Fe Oxide
BIG ISLAND MINING LTD	2007	Mt Ephraim	NUN086	327001	6512562	outcrop	0.06	0.0	13	N.A.	N.A.	22	4	96	N.A.	5	N.A.	LSCF	fractures and quartz vein fragments
						Rockchip													Weathered granite outcrop with Fe Oxide
BIG ISLAND MINING LTD	2007	Mt Ephraim	NUN087	327001	6512562	outcrop	2.52	0.5	67	N.A.	N.A.	137	20	156	136	10	N.A.	LSCF	fractures
						Rockchip								100				1005	Weathered granite outcrop with Fe Oxide
BIG ISLAND MINING LTD	2007	Mt Ephraim	NUN088	327001	6512562	outcrop	0.28	0.0	46	N.A.	N.A.	2 <mark>30</mark>	12	189	9	27	N.A.	LSCF	fractures
	0007		NU 10 10 00	007004	0540500	Rockchip	0.00		45			10		<u> </u>				0500	Crustiform epithermal stockwork veining
BIG ISLAND MINING LTD	2007	Mt Ephraim	NUN089	327001	6512562	select	0.08	0.0	15	N.A.	N.A.	13	2	8	N.A.	N.A.	N.A.	SERP	
BIG ISLAND MINING LTD	2007	Mt Ephraim	NUN090	327001	6512562	Rockchip select	0.05	0.0	66	N.A.	N.A.	82	4	47	22	5	N.A.	SERP	Crustiform epithermal stockwork veining
						Rockchip													Fine to medium grained quartz vein with Fe
BIG ISLAND MINING LTD	2007	Mt Ephraim	NUN091	327001	6512562	поскспір	10.50	1.8	107	N.A.	N.A.	318	20	12	453	18	N.A.	QV	oxide openspace fill
						Rockchip													Open space crystalline quartz veining with
BIG ISLAND MINING LTD	2007	Mt Ephraim		327001	6512562		20.30	10.2	127	N.A.	N.A.	786	136	19	1325	21	N.A.	QV	10% gossanous fill
BIG ISLAND MINING LTD	2007	Mt Ephraim	NUN117	327004	6512522	Rockchip	39.10	26.6	<mark>39</mark> 5	50	23.6	346	33 5	27	793	7	20	QV	Quartz vein selected from adit
						Rockchip select													Milky quartz vein, 5% Fe oxide after pyrite with chalcocite and malachite on fractures
BIG ISLAND MINING LTD	2007	Mt Ephraim	NUN118	327057	6512553	501001	1.76	16.9	181	6	25.2	5290	57	13	28 <mark>7</mark>	2	10	QV	
						Rockchip													Milky quartz vein, 5% Fe oxide after pyrite
						select													with chalcocite and malachite on fractures
BIG ISLAND MINING LTD	2007	Mt Ephraim	NUN119	327057	6512553		2.03	2.6	243	4	29.2	3460	60	14	214	1	10	QV	
						Rockchip													Dolerite & serpentinite with sheeted Fe
BIG ISLAND MINING LTD	2007	Mt Ephraim	NUN120	327045	6512561	select	0.14	0.6	57	0	0.2	69	6	35	8	4	30		oxide - calcite veins
						Rockchip													Vuggy quartz vein with 3-4% iron oxides and
BIG ISLAND MINING LTD	2007	Mt Ephraim	NUN121	327065	6512589	r.	15.70	3.6	650	9	6.9	274	578	24	29 <mark>6</mark>	16	10	QV	banded saccharoidal quartz
						Rockchip					_							57	Brecciated serpentinite with quartz
BIG ISLAND MINING LTD	2007	Mt Ephraim	NUN122	327050	6512598		0.84	0.0	22	0	5.4	124	4	62	72	1	0	BX	stockworking
	000-	Mr. Factors 1		007050	0540500	Rockchip	0.00	07.0			40.7	4500	104	10	045				Copper-sulphide bearing bucky quartz vein
BIG ISLAND MINING LTD	2007	Mt Ephraim	NUN123	327050	6512598	select	0.66	27.6	60	9	13.7	1520	121	10	315	3	10	QV	0.5% chalcocite

Note: GDA 94 Zone 56



Table 2: Nundle Deep-leads Historical Data

Cluster	Prospect	Area of Deep Lead Workings (m2)	Number of Pits	Gold Production Recorded	Period of Production	Gold Grades	Horizons Worked
Harden Hill	Harden Hill	3373	5	No production recorded	No production recorded	No grades recorded	More than one horizon worked
Black Snake Reef Area	Unassigned	2661	2	No Records	No Records	No Records	No Records
Rip and Tear	Rip and Tear Deep Lead	3571	8			Grades recorded up to 5 g/t between 1879 and 1886,	
	Old Sheba	20570	3	Total of 164.6kg	1879-1886, 1889- 1894 and 1940-1944	and 0.15g/m3 from 1889- 1894.	Leads ~2m thick
Red Hill Deep Lead Cluster	New Sheba	16343	3			Grades for remaining production periods not recorded.	
	Unassigned	13926	4	No Records	No Records	No Records	No Records
Mt Ephriam	Mt Ephraim	16622	2	Total production not recorded. Records indicate 1.06kg including 0.4kg from crushing quartz boulders and pebbles.	1881-1890, 1901, 1935 and 1937-1939	Grades not recorded	At least 2 conglomeratic horizons worked. Tertiary Gravel thickness ~35m
Dirty Hole Creek	Dirty Hole Creek	2526	4	No production recorded		No grades recorded	Tertiary Gravel thickness ~25m
Total		80000	31	165.66 kg			

– JORC Code, 2012 Edition – Table 1

This Table 1 refers to recent exploration including LiDAR and historic exploration including rock chip sampling and drilling on EL8692 (Nundle).

- Section 1 Sampling Techniques and Data

(Criteria in this section apply to all succeeding sections.)

Criteria	JORC Code explanation	Commentary
Sampling techniques	 Nature and quality of sampling (eg cut channels, random chips, or specific specialised industry standard measurement tools appropriate to the minerals under investigation, such as down hole gamma sondes, or handheld XRF instruments, etc). These examples should not be taken as limiting the broad meaning of sampling. Include reference to measures taken to ensure sample representivity and the appropriate calibration of any measurement tools or systems used. Aspects of the determination of mineralisation that are Material to the Public Report. In cases where 'industry standard' work has been done this would be relatively simple (eg 'reverse circulation drilling was used to obtain 1 m samples from which 3 kg was pulverised to produce a 30 g charge for fire assay'). In other cases more explanation may be required, such as where there is coarse gold that has inherent sampling problems. Unusual commodities or mineralisation types (eg submarine nodules) may warrant disclosure of detailed information. 	 LIDAR A light detection and ranging (LIDAR) survey was flown on the 14 April 2025 by Woolpert. Preliminary data has been received which covers 90 sq km of the 259 sq km project area. The survey was flown using a Fixed Wing Twin Engine VH-AZU (Cessna 404 Titan) & VH-KMW (Piper Navajo) with LIDAR data captured with Optech Galaxy Prime & Phase One sensors. Historic Work The Folly Line Drilling (The Gap) 1996 Drilling comprised of 12 Reverse Circulation (RC) holes for 793.0 m were completed by Caledonian Pacific Minerals N.L in 1996 along the Folly Line at The Gap, Duke of York, Rowdy Gully, and Trevena prospects (NGPD1-12). Holes were drilled by reverse circulation (RC) percussion with a 4.5" face sampling bit and ranged in length from 50-100 m. Holes were sampled in full at 4 m or resampled at 1 m intervals. Sampling methodologies are unknown. Measures taken to ensure sample representivity are unknown. All samples were prepared and assayed at Analabs, Brisbane. Sample preparation was by method GP032 (dry, fine pulverise). 4 m composites were analysed for Au by lab code GG309 (30g fire assay fusion with AAS finish) and Ag, Cu, Pb, Zn by lab code GA101 (perchloric acid digest with AAS finish). 1m resplits were assayed for gold only.

eria JORC Code explanat	on Commentary
	Folly Line and Hanging Rock Rockchip Sampling 1987-1990
	 Rock chip sampling was completed by Mumbil Mines NL between 1987 and 1990 with 213 rock chip samples collected. Samples included outcrop, float, and minespoil and were collected by unknown methods. All samples were analysed at ALS, site unknown. Sample preparation techniques are unknown. Samples collected in 1989 were analysed for Au by 50g fire assay and for Ag, Cu, Pb, Zn by HClO4 digest with AAS finish and As, Mo Sb, and W by XRF. Assay methods for samples collected in 1987 and 1990 are unknown.
	Folly Line, Hanging Rock, and Zwers Rockchip Sampling 1995-1996
	 Rock chip sampling was completed by Caledonian Pacific Miner. N.L between 1995 and 1996 with 263 rock chip samples collected Samples included outcrop and float and were collected by unknown methods. Assaying for 1995 was by an unknown lab. Assaying for 1996 was completed by Analabs, Brisbane. Sample preparation techniques are unknown. Assays methods for samples collected in 1995 are unknown. For 1996 samples, Au was assayed by lab code GG313 (50g fire assa fusion with AAS finish) and Ag, Cu, Pb, Zn by lab code GA101 (perchloric acid digest with AAS finish).
	Trevena Costeans 1996
	 Costeaning at the historic Trevena Mine was completed by Caledonian Pacific Minerals N.L in 1996. A total of 30 samples (NBG1075-1104) were collected from four (4) costeans. Costeans were dug along the N, S, E and W of a historic pit using

Criteria	JORC Code explanation	Commentary
		 backhoe and channel sampled at 1m intervals. Measures taken to ensure sample representivity are unknown. Samples were analysed at Analabs, Brisbane. Samples preparation techniques are unknown. Samples were analysed for Au using lab code GG309 (30g fire assay fusion with AAS finish) and As using lab code HA101 (hydride generation with AAS finish).
		Folly Line, Hanging Rock (incl. Mt Ephraim) Rock Chip and Channel Samples 2007
		 Rock chip sampling was completed by Big Island Mining Ltd (Cortona Resource Limited) in 2007 with 27 rock chip and rock chi channel samples collected at Folly Line (NUN132-144, 150-158 & 161-165) and 25 rock chip samples collected at Hanging Rock (including Mt Ephraim) (NUN003-006, 085-096, 116-123, 131). Samples consisted of 1.1 - 4.08kg of rock fragments from outcrop, mullock and channels. Measures taken to ensure sample representivity are unknown. Samples were analysed at ALS Chemex in Orange, Sample preparation included coarse crushing for 70% passing 6mm (Lab Code: CRU-21) followed by pulverization to 85% passin, 75 microns (Lab Code: PUL-23). Samples were analysed for Au using 50g fire assay with AAS finish (Lab Code: Au-AA26). Multi element analysis was completed for Ag, As, Bi, Cu, Mo, Pb, Sb, W & Zn by Aqua Regia digest with ICP-AES finish (Lab Code: ME-ICP41s).
Drilling	• Drill type (eg core, reverse circulation, open-hole hammer, rotary air	Historic Work
techniques	blast, auger, Bangka, sonic, etc) and details (eg core diameter, triple or standard tube, depth of diamond tails, face-sampling bit or other type, whether core is oriented and if so, by what method, etc).	 The Folly Line Drilling (The Gap) 1996 Caledonian Pacific Minerals completed 12 Reverse Circulation (RC) holes along the Folly Line, for a total of 793.0 m.

Criteria	JORC Code explanation	Commentary
		 Holes were drilled by reverse circulation (RC) percussion with a 4.5" face sampling bit and ranged in length from 50-100 m. Holes were drilled by Anderson Drilling using an Edson 3000.
Drill sample recovery	 Method of recording and assessing core and chip sample recoveries and results assessed. Measures taken to maximise sample recovery and ensure representative nature of the samples. Whether a relationship exists between sample recovery and grade and whether sample bias may have occurred due to preferential loss/gain of fine/coarse material. 	 Historic Work <u>The Folly Line Drilling 1996</u> No record of sample recovery has been located. Measures taken to maximise sample recovery and ensure the representative nature of the samples are unknown.
Logging	 Whether core and chip samples have been geologically and geotechnically logged to a level of detail to support appropriate Mineral Resource estimation, mining studies and metallurgical studies. Whether logging is qualitative or quantitative in nature. Core (or costean, channel, etc) photography. The total length and percentage of the relevant intersections logged. 	 Historic Work The Folly Line Drilling 1996 Holes were logged in full to geological boundaries for lithology, oxidation, alteration, and mineralisation into a single handwritten logging sheet. The logging of RC chips was qualitative The level of logging detail is considered appropriate for exploration targeting purposes.
		 Folly Line and Hanging Rock Rockchip Sampling 1987-1990 Geological information was recorded qualitatively for most samples. Information recorded included lithology, oxidation, alteration and mineralisation. The information recorded is considered appropriate for exploration targeting purposes. Folly Line, Hanging Rock, and Zwers Rockchip Sampling 1995-1996 Geological information was recorded qualitatively for most samples. Information recorded included lithology, oxidation,

Criteria	JORC Code explanation	Commentary
		• The information recorded is considered appropriate for exploration targeting purposes.
		 <u>Trevena Costeans 1996</u> Geological information was recorded for each costean channel sample. For each sample lithology, alteration, oxidation and mineralisation were recorded qualitatively. Structural measurements were also recorded. The information recorded is considered appropriate for exploration targeting purposes.
		 Samples 2007 Geological information was recorded qualitatively for some samples. Information recorded included lithology, oxidation, alteration and mineralisation. The information recorded is considered appropriate for exploration targeting purposes.
Sub- sampling techniques and sample preparation	 If core, whether cut or sawn and whether quarter, half or all core taken. If non-core, whether riffled, tube sampled, rotary split, etc and whether sampled wet or dry. For all sample types, the nature, quality and appropriateness of the sample preparation technique. Quality control procedures adopted for all sub-sampling stages to maximise representivity of samples. Measures taken to ensure that the sampling is representative of the insitu material collected, including for instance results for field duplicate/second-half sampling. Whether sample sizes are appropriate to the grain size of the material being sampled. 	 Historic Work The Folly Line Drilling 1996 Holes were sampled in full at 4 m or as resampled 1 m intervals. Sampling methodologies are unknown. Sample preparation was done by Analabs, Brisbane using method GP032 (dry, fine pulverise). Measures taken to ensure sample representivity are unknown. Quality control procedures are unknown. Sample sizes are not recorded and as such no comment can be made on whether the sample size is appropriate. Folly Line and Hanging Rock Rockchip Sampling 1987-1990 Rock chip sampling was completed by Mumbil Mines NL between

Criteria	JORC Code explanation	Commentary
		 1987 and 1990 with 213 rock chip samples collected. Samples included outcrop, minespoil, and float and were collected by unknown methods.
		 All samples were analysed at Analabs, Brisbane. Samples preparation techniques are unknown. Quality control procedures are unknown.
		Folly Line, Hanging Rock, and Zwers Rockchip Sampling 1995-1996
		 Rock chip sampling was completed by Caledonian Pacific Minerals N.L between 1995 and 1996 with 263 rock chip samples collected. Samples included outcrop and float and were collected by unknown methods. All samples were analysed at Analabs, Brisbane. Samples preparation techniques are unknown.
		Trevena Costeans 1996
		 Costeans were dug using a backhoe and channel sampled at 1m intervals. Measures taken to ensure sample representivity are unknown. Channel sampling is considered an appropriate technique for sampling costeans. Quality control procedures are unknown
		Folly Line, Haning Rock (incl. Mt Ephraim) Rock Chip and Channel Samples 2007
		 Rock chip sampling was completed by Big Island Mining Ltd (Cortona Resource Limited) in 2007 with 27 rock chip and rock chip channel samples collected at Folly Line (NUN132-144, 150-158 & 161-165) and 25 rock chip samples collected at Haning Rock (including Mt Ephraim) (NUN003-006, 085-096, 116-123,131). Samples consisted of 1.1 - 4.08kg of rock fragments from

Criteria	JORC Code explanation	Commentary
Criteria Quality of assay data and laboratory tests	 JORC Code explanation The nature, quality and appropriateness of the assaying and laboratory procedures used and whether the technique is considered partial or total. For geophysical tools, spectrometers, handheld XRF instruments, etc, the parameters used in determining the analysis including instrument make and model, reading times, calibrations factors applied and their 	Commentary outcrops. Measures taken to ensure sample representivity are unknown. Quality control procedures are unknown Historic Work The Folly Line Drilling 1996 All samples were prepared and assayed at Analabs, Brisbane. Sample preparation was by method GP032 (dry, fine pulverise). 4 m composites were analysed for Au by lab code GG309 (30g fire assay fusion with AAS finish) and Ag, Cu, Pb, Zn by lab code GA10
	 derivation, etc. Nature of quality control procedures adopted (eg standards, blanks, duplicates, external laboratory checks) and whether acceptable levels of accuracy (ie lack of bias) and precision have been established. 	 (perchloric acid digest with AAS finish). 1m resplits were assayed for gold only. The nature of quality controls procedures adopted, their precision and accuracy (if used) are unknown.
		 Folly Line and Hanging Rock Rockchip Sampling 1987-1990 All samples were analysed at ALS. Samples collected in 1989 were analysed for Au by 50g fire assay and for Ag, Cu, Pb, Zn by HClO4 digest with AAS finish and As, Mo, Sb, and W by XRF. Assay methods for samples collected in 1987 and 1990 are unknown. The nature of quality controls procedures adopted, their precision and accuracy (if used) are unknown.
		 Folly Line, Hanging Rock, and Zwers Rockchip Sampling 1995-1996 Assaying for 1995 was by an unknown lab. Assaying for 1996 was completed by Analabs, Brisbane. Assays methods for samples collected in 1995 are unknown. For 1996 samples, Au was assayed by lab code GG313 (50g fire assay fusion with AAS finish) and Ag, Cu, Pb, Zn by lab code GA101 (perchloric acid digest with AAS finish). The nature of quality controls procedures adopted, their precision

Criteria	JORC Code explanation	Commentary
		and accuracy (if used) are unknown.
		Trevena Costeans 1996
		 Samples were analysed at Analabs in Brisbane. Samples preparation techniques are unknown. Samples were analysed for Au using lab code GG309 (30g fine assay fusion with AAS finish) and As using lab code HA101 (hydride generation with AAS finish). The nature of quality controls procedures adopted, their precision and accuracy (if used) are unknown.
		Folly Line, Hanging Rock (incl. Mt Ephraim) Rock Chip and Channel Samples 2007
		 Samples were analysed by ALS Chemex in Orange, Sample preparation included coarse crushing for 70% passing 6mm (Lab Code: CRU-21) followed by pulverization to 85% passing 75 microns (Lab Code: PUL-23).
		 Samples were analysed for Au using 50g fire assay with AAS finish (Lab Code: Au-AA26)
		 Multi element analysis was completed for Ag, As, Bi, Cu, Mo, Pb, Sb, W & Zn by Aqua Regia digest with ICP-AES finish (Lab Code: ME-ICP41s).
		• The nature of quality controls procedures adopted, their precision and accuracy (if used) are unknown.
		Folly Line Magnetics 1997
		• Raw data was reprocessed in 2020 by RAMA Geoscience using modern software algorithms and QAQC.
Verification of sampling and assaying	 The verification of significant intersections by either independent or alternative company personnel. The use of twinned holes. 	 Drill results, costean results and rock chip results have been cross-checked against reported assay results in company annual reports where available. Results are reported as text files, within digital tables, handwritten and as assay certificates. Any errors

Criteria	JORC Code explanation	Commentary
	 Documentation of primary data, data entry procedures, data verification, data storage (physical and electronic) protocols. Discuss any adjustment to assay data. 	 were corrected prior to reporting. No twin holes are available. Documentation of primary data: Folly Line Drilling – all holes were logged by handwriting into prepared logging sheets. Chips were collected and stored in 20 compartment plastic trays. Folly Line, Hanging Rock, and Zwers Rock Chips samples - Documentation of primary data, data entry procedures, data verification, data storage protocols are unknown. Trevena Rock Chips - all samples were logged into a spread sheet layout pre-loaded into a notebook computer in the field. All data reported in this JORC table has been recovered from the New South Wales DIGS data platform and is exported in Microsoft Excel Format.
Location of data points	 Accuracy and quality of surveys used to locate drill holes (collar and down-hole surveys), trenches, mine workings and other locations used in Mineral Resource estimation. Specification of the grid system used. Quality and adequacy of topographic control. 	 No adjustments were made to the assay data. LiDAR The LiDAR covered an area of 249 sq km of which 90 sq km of data has been received. The survey was adjusted using RTK GNSS of several ground control points collected by Woolpert surveyors. The LiDAR was captured at 10ppm (points/m2), and orthorectified imagery is 10cm GSD (ground surface distance) vertical accuracy of 0.15m (RMS 1 sigma). Historic Data Topographic Control - A 5 m DEM topographic surface was utilised, generated from data captured in May 2013. The ground surface model was derived from an ortho-topographic survey, using a Leica Airborne Digital Sensor (vertical accuracy of (+/-) 0.9 m on bare open ground and horizontal accuracy of (+/-) 1.25 m. at 95% Confidence Interval). The model is not hydrologically enforced.

Criteria	JORC Code explanation	Commentary
		The Folly Line Drilling (The Gap) 1996
		 Collar survey method is unknown. Drill collar locations are recorded in company annual reports in a local grid (Mumble Mine Local Grid Reference). The hole (collar) azimuth is recorded in magnetic. There are no downhole surveys recorded, with a maximum hole depth of 100 r
		Folly Line and Hanging Rock Rockchip Sampling 1987-1990
		 Sample locations in the Folly Line area are documented on maps in a local grid (Mumbil Mines Local Grid Reference). Outside of the Folly Line area, samples have been plotted on government topographic maps. Maps have been registered and rotated to GDA94. Sample locations have been digitised from the re-located maps. Sample locations have not been ground truthed.
		Folly Line, Hanging Rock, and Zwers Rockchip Sampling 1995-1996
		 Sample location methodology is known. Sample locations are documented on maps in a local grid (Mumbil Mines Grid Reference). Maps have been registered and rotated to GDA94. Sample locations have been digitised from the re-located maps. Sample locations have not been ground truthed.
		Trevena Costeans 1996
		 Sample location methodology is known. Sample locations are documented on maps in a local grid (Mumbil Mines Grid Reference). Maps have been registered and rotated to GDA94. Sample locations have been digitised from the re-located maps. Sample locations have not been ground truthed.

Criteria	JORC Code explanation	Commentary						
		Folly Line, Hanging Rock (incl. Mt Ephraim) Rock Chip and Channel Samples 2007						
		• Sample locations were recorded using a Garmin 60Cs handheld GPS in AGD66 AMG56.						
		 Folly Line Magnetics 1997 A real-time GPS system was used when acquiring magnetics over the Folly line with an accuracy of 15 m. The system determines the absolute position of the helicopter in three dimensions by monitoring the ranges to orbiting satellites. Data was collected and reported using Lat-Longs. The Magnetics data was reprocessed in 2020 in GDA94 Zone 56 using SRTM for topographic control. 						
Data spacing and distribution	 Data spacing for reporting Exploration Results. Whether the data spacing and distribution is sufficient to establish the degree of geological and grade continuity appropriate for the Mineral Resource and Ore Reserve estimation procedure(s) and classifications applied. 	 LiDAR The LiDAR was captured at 10ppm (points/m2), and orthorectified imagery is 10cm GSD (ground surface distance) vertical accuracy of 0.15m (RMS 1 sigma). 						
	• Whether sample compositing has been applied.	Historic Data The Folly Line Drilling (The Gap) 1996						
		 The Folly Line is a 1.7 km N-S mineralised trend. Drilling is orientated perpendicular to the strike of the mineralised trend. The drilling was first pass in nature and targeted beneath historic workings. No Mineral Resources or Ore Reserves are being reported here. No sample compositing has been applied. 						
		Folly Line and Hanging Rock Rockchip Sampling 1987-1990						
		• Rock Chip sampling was reconnaissance in nature and as such, the sample spacing is irregular.						

Criteria	JORC Code explanation	Commentary					
		Folly Line, Hanging Rock, and Zwers Rockchip Sampling 1995-1996					
		• Rock Chip sampling was reconnaissance in nature and as such, the sample spacing is irregular.					
		Trevena Costeans 1996					
		 4 costeans were dug along the N, S, E and W walls of a historic pit. Samples were taken as 1 m channels along the costeans. The costeans were sampled in full to get a detailed geochemical understanding of mineralisation in the historic pit. No Mineral Resources or Ore Reserves are being reported here. No sample compositing has been applied. 					
		<u>Folly Line, Hanging Rock (incl. Mt Ephraim) Rock Chip and Channel Samples 2007</u>					
		 Folly Line and Hanging Rock (including Mt Ephraim) rock chip sampling was reconnaissance in nature and as such, the sample spacing is irregular. Rock Channel sampling was completed in historic pits and where outcrops allowed. 					
		 Folly Line Magnetics 1997 The flight line spacing was 100 m, covering approximately 180km². The tie line spacing was ten times the flight line spacing. 					
Orientation of data in relation to	• Whether the orientation of sampling achieves unbiased sampling of possible structures and the extent to which this is known, considering the deposit type.	Historic Data The Folly Line Drilling (The Gap) 1996					
geological structure	 If the relationship between the drilling orientation and the orientation of key mineralised structures is considered to have introduced a sampling bias, this should be assessed and reported if material. 	 The Folly Line is a 1.7 km N-S mineralised trend. Drilling is orientated perpendicular the strike of the mineralised trend. Mineralisation dips steeply to the west at 80-90 degrees. The dip of the drillholes ranged from -60° to -45°, to minimize the potential for sample bias related to sub-optimal angle of intersection of the structures. 					

Criteria	JORC Code explanation	Commentary
		No sampling bias is known to exist, although it is not precluded.
		Folly Line and Hanging Rock Rockchip Sampling 1987-1990
		 Rock chip sampling was reconnaissance in nature and as such, the sample spacing is irregular. Orientation of samples is unknown with respect to the mineralised structures and as such bias may exist.
		Folly Line, Hanging Rock, and Zwers Rockchip Sampling 1995-1996
		 Rock chip sampling was reconnaissance in nature and as such, the sample spacing is irregular. Orientation of samples is unknown with respect to the mineralised structures and as such bias may exist.
		Trevena Costeans 1996
		 4 costeans were dug along the N, S, E and W walls of a historic pit. Samples were taken as 1 m channels along the costeans. The costeans were sampled in full to get a detailed geochemical understanding of mineralisation in the historic pit. No sampling bias is known to exist, although it is not precluded.
		Folly Line, Hanging Rock (incl Mt Ephraim) Rock Chip and Channel Samples 2007
		 Folly Line and Hanging Rock (including Mt Ephraim) rock chip sampling was reconnaissance in nature and as such, the sample spacing is irregular. Sampling included outcrop, float and mullock sample.
		 Certain samples were targeted based on the observed presence of alteration, veining ±visible mineralisation. This is considered standard industry practice in early stage exploration to enable assessment of prospective areas. Orientation of rock chip

Criteria	JORC Code explanation	Commentary
		 samples is unknown with respect to any mineralised structures and as such bias may exist. Channel sampling was also reconnaissance in nature. No information on the orientation of the channels is available and no sampling bias is known to exist, although it is not precluded.
		<u>Folly Line Magnetics 1997</u> The survey was completed in an E-W direction, perpendicular to the Folly Line of mineralisation which is roughly N-S.
Sample security	• The measures taken to ensure sample security.	No information is available about measures taken to ensure sample security.
Audits or reviews	• The results of any audits or reviews of sampling techniques and data.	 Given the historical nature of the information reported here, there has been no formal audit or review of the sampling techniques. Available historic reports have been reviewed and compared to digital data sets.

- Section 2 Reporting of Exploration Results

(Criteria listed in the preceding section also apply to this section.)

Criteria	JORC Code explanation	Commentary
Mineral tenement and land tenure status	 Type, reference name/number, location and ownership including agreements or material issues with third parties such as joint ventures, partnerships, overriding royalties, native title interests, historical sites, wilderness or national park and environmental settings. The security of the tenure held at the time of reporting along with any known impediments to obtaining a licence to operate in the area. 	 EL 8692 (Nundle) is 100% held by Galaxias Metals Pty Ltd (Galaxias), a wholly owned subsidiary of Cosmo Metal Limited (Cosmo). The Crown of New South Wales owns the majority of mineral assets in New South Wales. A mineral royalty is the price charged by the Crown for the transfer of the right to extract a mineral resource. The price (royalty rate) is prescribed in legislation. It is the role of the NSW Department of Primary Industries (DPI), through the Royalty and Statistics Branch, to administer the legislation relating to mineral royalty, collect the royalty due, disburse royalty to private mineral owners and maintain a mining

Criteria	JORC Code explanation	Commentary	
		 statistics database. There are no ventures, partnerships, historical s national park and environmental settings on EL The Gomeroi People have Native title interests a 8692. There are no known impediments to obtaining a setting and setting and setting a setting and setting a setti	8692 over areas of EL
Exploration done by other parties	Acknowledgment and appraisal of exploration by other parties.	 The Nundle goldfield is a historic mining area widiscoveries made in 1849. Between 1849 and 19 produced some 8,000kg of Au from alluvial word Alley Point, Peel River and Hanging Rock fields. The exploration and mining techniques employed and 1911 were of a prospecting nature, and the modern exploration to this aged goldfield has a delineating further economic mineralisation alcodepth from these proven historic deposits. Modexploration is limited to a shallow RC program of Caledonian Pacific Minerals N.L, in 1996. Historic summarised below: 	944, the goldfield kings in the Bowling ed between 1849 application of high potential of ong strike and at ern advanced completed by
		Start Date End Date Company Exploration Act	ivity Completed
		1966-12-011967-12-01Planet Planet Mining Company Pty LimitedRegional aeromaget with anomalies/mag identified. Geologic stream sediment sar Surrendered as faile indications of econo nickel or other base	netic highs al mapping and npling conducted. d to locate any mic deposits of
		1969-07-011971-07-01Serpentine Minerals NLCompleted an exten sediment sampling p with extensive follow areas which all lay to EL8692.	program on EL191 v up of anomalous
		1969-12-011970-12-01Nickel Mines LimitedWork on EL224 inclu mapping and rock ch sampling at Bernard 	nip and costean River copper and Rip

Criteria	JORC Code explanation	Commenta	ary		
		1972-11-01	1973-11-01	Planet Mining Company Pty Limited	Limited work completed (geological mapping), however good photographs in report of some old working. Renewal application rejected.
		1979-08-01	1981-11-01	Probex Pty Limited	Work included stream sediment sampling. Production figures listed. Surrendered as limited economic potential of chromite pods identified
		1982-06-01	1982-11-01	Newmont Holdings Pty Ltd	Work conducted included geological mapping and rock chip sampling. Relinquished as the work indicated little potential for economic mineralisation.
		1985-01-01	1986-04-01	J.A. Hay & E.B.C. DuMoulin	Work under EL2333 and 2334 consisted of costeaning at Harden Hill. Analysis was mainly by qualitative means. A trial ground magnetic survey was also completed.
		1987-03-01	1990-12-01	Mumbil Mines NL (wholly owned by Delta Gold)	Work under EL2824 focused on the Folly Line. Once gridded, mapping, rockchip sampling and soil sampling were completed. Many prospect scale maps cannot be georeferenced as they lack a locatable grid. Relinquished as based on results it was believed tonnage of gold available would not support modern mining operations (1987).
		1989-05-01	1990-11-01	Delta Gold NL	Work on EL3520 focused on the Marquis of Lorne area with no work completed within EL8692.
		1991-03-05	2007-03-06	Kelson H C	EL3784 was a tenement which largely focused on the Black Snake and Brown Snake historic workings. The primary focus of works was to clear the collapsed adits and shafts for the purposes of historic mining tourism. The efforts of the individual are noted in several newspaper clipping attached with reports. No assay samples were collected but dollying established the quartz was gold bearing. Tenement ultimately relinquished in 2007 after no work completed since 2004.

Criteria	JORC Code explanation	Commenta	r y						
		1993-11-30	1998-11-29	Goldrap Pty Ltd (a fully owned subsidiary of Caledonian Pacific Minerals NL	EL4622 covered the area of the Folly Line and areas to the north including Zwers and Lucky strike. Most work focused on the Folly Line of workings with airborne magnetics/radiometrics; rockchip, channel, and soil sampling; geological mapping; and a 12 hole RC program completed.				
		03/10/2002	June 2007	Big Island Mining Ltd (subsidiary of Moly Mines)	Work under EL6004 primarily consisted of evaluating and compiling previous exploration and geological data with site visits to ground truth historic results and investigate old workings in the Folly Line and Hanging Rock areas. Analysis of ASTER data, aerial photography, structural lineation studies and geomorphological studies were done at the desktop. In the field, regional reconnaissance, selective rock chip and geochemical soil sampling was completed.				
		June 2007	02/10/2007	Cortona Resources Ltd	Purchased EL6004 from Moly Mines in June, 2007. Although considered to be prospective, Cortona relinquished the tenement due to access difficulties for drill rigs because of the steep terrain.				
Geology	Deposit type, geological setting and style of mineralisation.				lew England Fold Belt (NEFB) of the				
			-	-	NEFB is a complex tectonic collage				
			of amalgamated, accreted and fault bound terranes which formed						
		-	as part of the Tasman Orogenic system, a Cambrian to early Ordovician extensional accretionary orogen of Gondwana that ca						
			be divided into the following fault-bound terranes with differing						
		tect	onic environ	iments:					
					nbered ophiolite sequence;				
				-	evonian remnant intra-oceanic arc;				
			Djungati Ter and	rane: middle–	late Devonian subduction complex;				
				rrane: lower–n	niddle Devonian arc derived				
			volcani	clastic sedime	ents.				

Criteria	JORC Code explanation	Commentary
		 The project is truncated by the roughly N-S trending Peel Manning Fault System (PMFS). The PMFS is a major west-dipping fault zone that extends over a length of 270 km and represents a major geological structure that juxtaposes geological terranes. Along the PMFS mineralisation includes gold, mercury, antimony, copper-gold, magnesite, and veins and podiform chromite. The exploration model for Nundle involves potential to host bulk tonnage, low-grade gold and fissure vein high grade gold deposits and volcanic hosted massive sulphide copper – gold – zinc deposits (Mother Lode Systems). Mother Lode style mineralisation is an orogenic gold subtype that resembles typical Archean orogenic gold deposits that are spatially related to well-defined major fault zones, although usually with deposits locally situated along second or third order structures. As a result, such targets are typically reasonably large tonnages of relatively low-grade gold but can also produce fissure vein hosted lower tonnage high grade deposits. At Nundle potential also exists to identify subtle 'Carlin-style' disseminated, sediment-hosted gold within areas of decalcified, calcareous sediments identified to the west of the PMFS and epigenetic Cu-Au systems spatially associated with altered, Early
		Devonian intrusives.
		 EL 8692 Nundle Within the Nundle project the PMFS separates Woolomin Group, comprising Silurian to Devonian siliciclastic and biochemical deep marine sediments of the Myra Beds. This unit comprises slate, phyllite, chert, jasper, extrusive and intrusive metabasalts and minor lithic wacke from the early to middle Devonian Tamworth Group. To the west of the Tamworth Group, lying along the western margin of the tenement, lie rocks of the Parry Group, which includes rocks of the Mandowa Mudstone and Noumea beds, both representing

Criteria	JORC Code explanation	Commentary
		 shallow, siliciclastic marine environments. Structurally emplaced within the Woolomin and Tamworth Groups are serpentinites of the Woodsreef Melange. These are Early Cambrian schistose, sheared and variously altered serpentinite, gabbro and dolerite. Silica- to carbonate-rich hypogene replacement of these serpentinites has occurred in the southern portion of the tenement. Also structurally emplaced are marine rocks of the Manning Group which comprise Early Permian diamictite, conglomerate, sandstone, mudstone, felsic and intermediate volcanics and limestone. Intruded into these rocks are I-type granites of the Clarence River Supersuite, comprising calcic and sodic diorites, tonalites and granodiorites All economically important gold reefs in the Nundle area occur either wholly or partly in doleritic intrusions within the Devonian Tamworth Group. These reefs appear to have formed after ultramafic intrusions were emplaced, possibly during the late stages of development of the PMFS in either the Late
		 Carboniferous or Permian, at shallow depths possibly in a geothermal system beneath dry land The Folly Line The geology along the Folly Line is highly variable including massive unaltered diorite, mudstone, sandstone and cherts. Gold mineralisation occurs as a shear and quartz vein reef system with a widespread alteration zone associated with very low-grade gold mineralisation. Alteration consists of variable silicification, quartz veining, calcsilicate alteration, chlorite and sericite alteration (listvenite alteration). Minor disseminated pyrite and very minor arsenopyrite are also present and associated with the alteration zone.

Criteria	JORC Code explanation	Commentary
Criteria		 The type of alteration and the extent of the zones indicates the potential for bulk tonnage Mother Lode style mineralisation. Back Barb Host rocks to mineralisation are mainly altered felsic intrusives (granophyre) attributed to the Barry River Complex and adjacent mafic volcanics within the Woolomin Beds ophiolitic sequence. The Barry River Complex consists of serpentinites and trondhjemites with lesser gabbros, dolerites, diorites tonalites and quartz-feldspar porphyries. Mineralisation is characterised by an association of chalcopyrite, secondary copper minerals, and pyrite with calcite and hematite ir veins up to 40 mm associated with shears and fractures. Barnard Hut Occurring within a 3km long northerly trending shear zone along the contact between the Gogs Top Trondhjemite and the Barry Igneous Complex. Mineralisation consists of a chalcopyrite and secondary copper minerals in a quartz-calcite vein in altered granophyre which is exposed over a length of about 20m with a width of about 1.2m in
		some shallow pits and benches. Work by Nickel Mines including costeaning believed to be the same area describes mineralisation been traced in a structure for approximately 800m.
Drill hole Information	 A summary of all information material to the underst exploration results including a tabulation of the follo information for all Material drill holes: 	-
	 easting and northing of the drill hole collar elevation or RL (Reduced Level – elevation above sea metres) of the drill hole collar 	a level in Hole ID MGA2 020 Bastin MGA202 Company Hole ID Bastin MGA202 RL Depth Dip Azimut h
	 dip and azimuth of the hole down hole length and interception depth hole length. 	NGDP13274496519275110 756-60100Caledonian Pacific Minerals N.L199 6
	 If the exclusion of this information is justified on the information is not Material and this exclusion does not formation. 	

Criteria	JORC Code explanation	Comme	ntary							
	from the understanding of the report, the Competent Person should clearly explain why this is the case.	NGDP3	327464	6519270	110 7	50	-58	280	Caledonian Pacific Minerals N.L	199 6
		NGDP4	327444	6518857	110 4	50	-55	30	Caledonian Pacific Minerals N.L	199 6
		NGDP5	327461	6518876	110 3	50	-60	40	Caledonian Pacific Minerals N.L	199 6
		NGDP6	327472	6518893	110 3	50	-60	250	Caledonian Pacific Minerals N.L	199 6
		NGDP7	327245	6519912	100 8	100	-45	85	Caledonian Pacific Minerals N.L	199 6
		NGDP8	327290	6519858	101 7	50	-60	140	Caledonian Pacific Minerals N.L	199 6
		NGDP9	327371	6519733	102 8	100	-50	260	Caledonian Pacific Minerals N.L	199 6
		NGDP10	327443	6519277	110 7	66	-65	95	Caledonian Pacific Minerals N.L	199 6
		NGDP11	327444	6519277	110 7	65	-90	0	Caledonian Pacific Minerals N.L	199 6
		NGDP12	327129	6520174	966	100	-45	83	Caledonian Pacific Minerals N.L	199 6
Data	 In reporting Exploration Results, weighting averaging techniques, 	• (Compos	ites for Tl	ne Fol	ly Line	use a C).3 g/t Au	cut off grade wi	th up
aggregation	maximum and/or minimum grade truncations (eg cutting of high	t	to 2 m of	finternal	dilutio	on.				
methods	grades) and cut-off grades are usually Material and should be stated.	• 1	No meta	l equivale	ents a	re repo	rted.			
	Where aggregate intercepts incorporate short lengths of high grade									
	results and longer lengths of low grade results, the procedure used									
	for such aggregation should be stated and some typical examples									
	of such aggregations should be shown in detail.									
	The assumptions used for any reporting of metal equivalent values should be clearly stated.									

Criteria	JORC Code explanation	Commentary
Relationship between mineralisatio n widths and intercept lengths	 These relationships are particularly important in the reporting of Exploration Results. If the geometry of the mineralisation with respect to the drill hole angle is known, its nature should be reported. If it is not known and only the down hole lengths are reported, there should be a clear statement to this effect (eg 'down hole length, true width not known'). 	 All drill intercepts are reported as downhole widths. The Folly Line is a 1.7 km N-S mineralised trend. Drilling is orientated perpendicular the strike of the mineralised trend. Mineralisation dips steeply to the west at 80-90 degrees. Drilling has been completed at -60 to -45 dips to minimize sample bias.
Diagrams	 Appropriate maps and sections (with scales) and tabulations of intercepts should be included for any significant discovery being reported. These should include, but not be limited to a plan view of drill hole collar locations and appropriate sectional views. 	Refer to maps included in this announcement.
Balanced reporting	 Where comprehensive reporting of all Exploration Results is not practicable, representative reporting of both low and high grades and/or widths should be practiced to avoid misleading reporting of Exploration Results. 	 See "Cautionary Statement – Historic Data" in the main body of announcement
Other substantive exploration data	 Other exploration data, if meaningful and material, should be reported including (but not limited to): geological observations; geophysical survey results; geochemical survey results; bulk samples – size and method of treatment; metallurgical test results; bulk density, groundwater, geotechnical and rock characteristics; potential deleterious or contaminating substances. 	 Folly Line A magnetics survey was completed by Geoterrex for Caledonian Pacific Minerals N.L in 1997 over the Folly Line. The survey used a cesium split-beam total magnetic sensor with a sampling interval of 0.1 seconds and an inflight sensitivity of 0.01 nT. A proton magnetometer with digital recording was operated continuously through acquisition with a sample interval of 5 second and sensitivity of 0.5 nT. The survey was re-processed by RAMA geophysics in 2020. A 3D inversion was completed using mGinv3D from Scientific Computing and Applications. The inversions were unconstrained. Barnard Hut & Back Barb Copper mineralisation at these prospects was explored between 1970 and 1972 with limited surface mapping and reconnaissance
		1970 and 1972 with limited surface mapping and reconnaissance trenching at Barnard Hut and trenching and an exploration adit at Back Barb. Additional exploration was carried out in 2008 which included project level airborne magnetics and a small soil grid over

Criteria	JORC Code explanation	Commentary
		 the Back Barb prospect. The initial phase of trenching work in 1971 included 376 channel samples from a series of trenches that targeted exposed zones of copper mineralisation in Barnard Hut. The report notes "strong traces of copper mineralisation over a strike length of approximately 2 miles" (approximately 3.2 kms). Assay results from the trenching indicate multiple zones of strong copper mineralisation over a length of 2,000 feet (approximately 610 m). See "<i>Exploration done by other parties</i>" for a detailed summary of exploration completed by other parties. A detailed summary of other substantive exploration data at Bingara and Nundle will be reporting following detailed data analysis post Acquisition.
Further work	 The nature and scale of planned further work (eg tests for lateral extensions or depth extensions or large-scale step-out drilling). Diagrams clearly highlighting the areas of possible extensions, including the main geological interpretations and future drilling areas, provided this information is not commercially sensitive. 	 Ground truthing of the full extent of the gold mineralised areas and lines of hard rock lodes identified from the detailed LiDAR survey, with an initial focus on the Mt Ephraim deep-lead gold mine prior to systematic rock chip sampling and geological mapping of priority target areas. Ongoing compilation, verification and analysis of historical exploration data. Assessment of extension of deep-leads at Hanging Rock under the capping younger basalts and potential hard rock sources that are not exposed due to the capping of the younger basalts.