

Barimaia Gold Project, WA - Exploration Update

Shallow Gold Mineralisation Intersected on Western Side of McNabs East Prospect

Assays from further RC, diamond holes pending; Drilling to restart in August

Key Points:

- Gold mineralisation intersected very close to surface at the McNabs East Prospect over a strike length of 300m, with key results including:
 - o 14m @ 1.36g/t Au from 10m 25BARC141
 - o 10m @ 1.07g/t Au from 13m 25BARC143
 - o 21m @ 0.69g/t Au from 33m 25BARC145
 - Inc. 6m @ 1.22g/t Au from 33m
 - o 5m @ 1.38g/t Au from 37m 25BARC141
 - o 3m @ 1.47g/t Au from 23m 25BARC142
 - o 5m @ 1.20g/t Au from 14m 25BARC146
- Extensive zone of gold mineralisation continues to be expanded at shallow depths on the western side of McNabs East, which remains open along strike and remains untested at depth.
- First-pass shallow Reverse Circulation (RC) drilling completed over the recently extended Barimaia Intrusion, which is now interpreted to extend over a strike length of 7km, with results pending.
- Diamond drilling finished early July with assay results pending for five diamond holes completed on the western side of McNabs East 25BADD011 to 25BADD015.

Ordell Minerals Limited (ASX: ORD) ("**Ordell**" or "**the Company**") is pleased to announce further significant assay results from recent Reverse Circulation (RC) drilling at its Barimaia Gold Project ("**Barimaia**"), located near Mount Magnet in the Murchison region of Western Australia.

Results have been received from RC drilling completed in May and June 2025 as part of an ongoing program to systematically test the McNabs East Prospect and to begin the systematic follow-up of potential strike extensions of the prospective felsic intrusion host rock to extend the known gold mineralisation.

Results reported in this release from the western side of McNabs East (25BARC141 to 25BARC147 and 25BADD011 to 25BADD015 (RC pre-collars only), continue to confirm shallow, open pit potential at Barimaia.

Drilling completed over 300m of strike on the western side of the McNabs East Prospect targeting the potential up-dip, near-surface zones of gold mineralisation intersected gold mineralisation very close to surface immediately below the base of the transported overburden.

Significant results were returned from 25BARC141 (14m @ 1.36g/t Au from 10m and 5m @ 1.38g/t Au from 37m (see Figure 1 and Figure 2) on section 585,490E.

In addition, drilling on section 585,640E returned significant shallow gold mineralisation of 10m @ 1.07g/t Au from 13m in 25BARC143, whilst on section 585,840E, 5m @ 1.20g/t Au from 14m in 25BARC146 was intersected.

Assay results are pending for 25BARC148 to 25BARC175 and for diamond holes 25BADD011 to 25BADD015, with both programs successfully completed.



Management Comment

Commenting on the results, Ordell's Managing Director, Michael Fowler, said:

"We are pleased to report initial results from the RC drilling completed at Barimaia during May and June to continue to follow-up the wide zones of shallow gold mineralisation intersected previously.

"Gold mineralisation has been intersected very close to surface on the western side of McNabs East over a strike length of 300m, with the drilling importantly confirming that mineralisation does extend to the base of the transported overburden in this area.

"Meanwhile, core from the diamond drilling completed in early July is currently being logged, cut and sampled with results expected in the second half of August. Assays from the remaining RC holes are expected later this month."

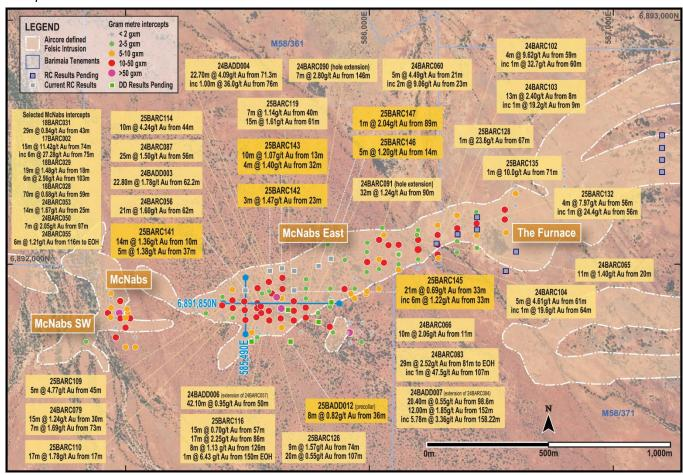


Figure 1. Results from drilling at the McNabs East Prospect at Barimaia. RC drilling intercepts reported in this release from May and June 2025 drilling are highlighted in dark yellow boxes. The location of section line for Figure 2 is shown in blue.

Drilling Summary

Initial results have been received from the RC drilling completed in May and June as part of an ongoing program to systematically test the extent of the gold mineralisation at Barimaia, with drilling focused on the McNabs East Prospect. Results reported in this release (25BARC141 to 25BARC147 and 25BADD011 to 25BADD015 (pre-collars), continue to confirm shallow, open pit potential at Barimaia.

As part of the recent ~3,300m RC program, a further 26 holes were drilled to the east and west of McNabs East to begin the systematic follow-up on strike extensions of the prospective felsic intrusion host rock.

All holes were drilled at -60° towards MGA north targeting both the western side of the McNabs East Prospect and the eastern side of McNabs East to The Furnace (see Figure 1).



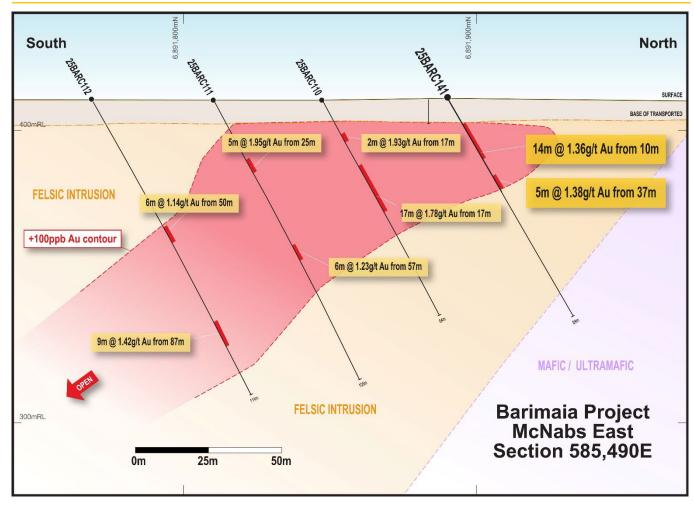


Figure 2. Section 585,490E showing recent RC drilling intercept reported in this release from May and June 2025 drilling highlighted in dark yellow box. The location of section line is shown in Figure 1.

Ordell has now completed a total of 136 holes for 12,769m of RC drilling since it first commenced exploration at Barimaia in late July 2024. All drilling has targeted the interpreted felsic intrusion host rocks which have been defined by previous explorers in an east-to-ENE orientation from west of the McNabs Prospect to east of the Furnace Prospect (see Figure 1), with the host rock recently extended by air-core drilling to over 7km of strike (see Figure 5).

Results from the drilling program are detailed in Table 1 and shown in plan view on Figure 1 and include:

0	14m @ 1.36g/t Au from 10m	25BARC141
0	10m @ 1.07g/t Au from 13m	25BARC143
0	21m @ 0.69g/t Au from 33m	25BARC145
	Inc. 6m @ 1.22g/t Au	from 33m
0	5m @ 1.38g/t Au from 37m	25BARC141
0	4m @ 1.40g/t Au from 32m	25BARC143
0	5m @ 1.20g/t Au from 14m	25BARC146
0	3m @ 1.47g/t Au from 23m	25BARC142
0	9m @ 0.83g/t Au from 56m	25BADD014 (RC Pre Collar)
0	8m @ 0.82g/t Au from 36m	25BADD012 (RC Pre Collar)
0	7m @ 0.55g/t Au from 42m	25BADD014 (RC Pre Collar)



The drilling to date completed on the western side of the McNabs East Prospect supports an interpretation of a significant zone of gold mineralisation which plunges shallowly to the east, striking ENE and dipping to the SSE. The mineralised zone remains open along strike and untested at depth.

Mineralisation extends to the base of the transported overburden. The Barimaia granodiorite host rock is interpreted to dip moderately to the south-east in the McNabs East area.

Mineralisation is characterised by moderate sericite and biotite alteration, moderate foliation, disseminated and veinlets of pyrite and quartz pyrite veining/veinlets.

Recent Diamond Drilling

Diamond drilling was completed at McNabs East in early July with the objective of defining significant extensions to the extensive zone of near-surface gold mineralisation on the western side of the McNabs East Prospect, with drilling targeting across the entire +200m wide granodiorite intrusion host rock.

Cutting and sampling of the core has commenced with assay results expected in the second half of August.

The diamond drilling completed is shown on Figures 1 and 3.

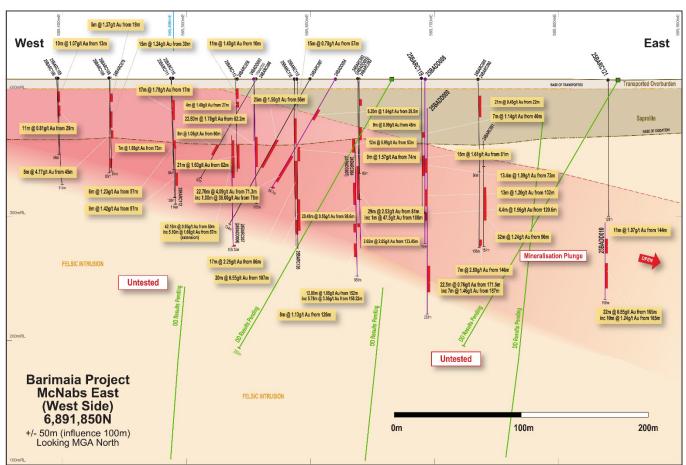


Figure 3. Section 6,891,850N looking north, highlighting a shallow zone of gold mineralisation plunging to the east. The recently completed diamond drill traces are shown on the section in green. The section location is shown on Figure 1.



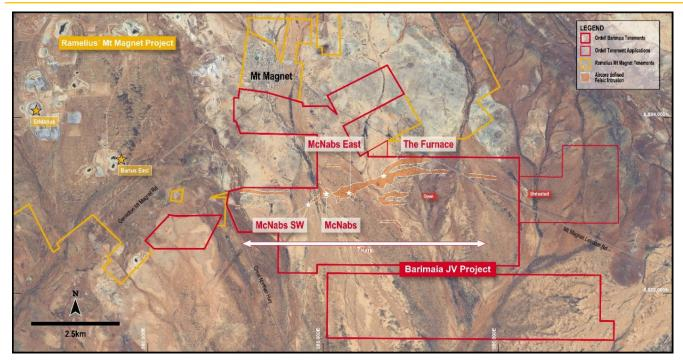


Figure 4. Plan view showing prospects and highlighting the significant strike extent of interpreted Barimaia Intrusion. The target footprint of the intrusion has more than doubled based on recent drilling.

Upcoming Exploration

Exploration over the coming months will include the following and have the objective of:

- a) Continuing to expand the significant zone of near-surface gold mineralisation on the western side
 of McNabs East, with drilling targeting across the entire +200m wide granodiorite intrusion host
 rock and at depth;
- b) Following up anomalous gold zones and felsic intrusion identified by wide-spaced air-core drilling within the near-surface (oxide zones);
- c) Further in-fill and extensional air-core drilling along the +7km of known prospective strike;
- d) Continued first-pass RC drilling to follow-up potential intrusion-hosted gold anomalies defined by air-core drilling; and
- e) Completion of initial metallurgical test work.

Background

The Company's flagship Barimaia Gold Project, located in the Murchison region of Western Australia, represents an advanced exploration project with significant historical drilling results.

Ordell acquired its 80.3% interest in Barimaia from Genesis Minerals Limited (ASX: GMD), which is now a major shareholder of Ordell with an 8% shareholding.

Barimaia is located in a Tier-1 mining jurisdiction in close proximity to several gold processing plants, lying adjacent to Ramelius Resources' Mt Magnet mill.

Ordell's exploration at Barimaia is targeting new discoveries of a similar style to the Eridanus deposit, which forms part of Ramelius Resources' (ASX: RMS) Mount Magnet gold mining operations (Figure 1). Eridanus lies ~6km north-west of Barimaia and hosts a current Mineral Resource Estimate of 21Mt @ 1.7g/t Au for 1,200,000oz of contained gold¹, with an additional +300,000 ounces of gold already mined from the open pit.

¹ Ramelius Resources ASX Release, 13 May 2024, "Eridanus Mineral Resource up 64% to 1.2Moz"



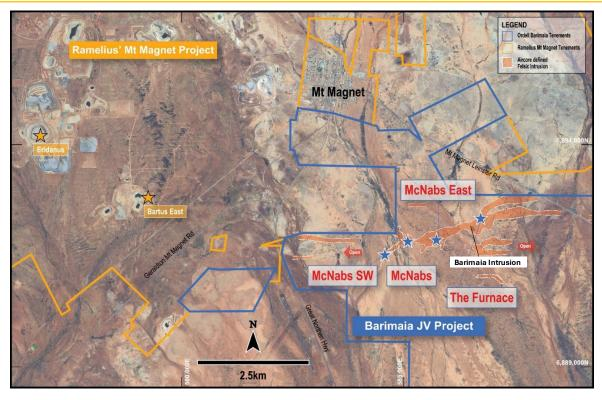


Figure 5. Prospect locations and Barimaia felsic intrusion which is the host rock targeted for gold mineralisation.

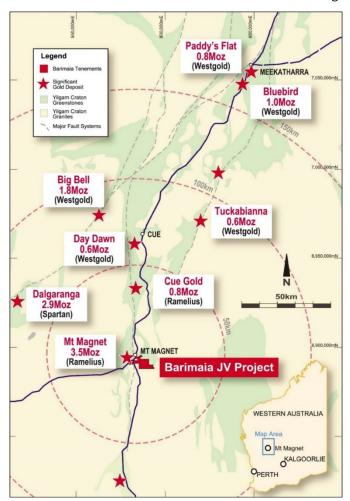


Figure 6. Project location. (see Table 2 for source data for Mineral Resources of Gold Deposits in the Murchison District).



This announcement is approved for release by Michael Fowler, Managing Director for Ordell Minerals Limited.

For more information, visit: www.ordellminerals.com.au or please contact:

Investors:

Michael Fowler
Managing Director
Ordell Minerals Limited
E: contact@ordellminerals.com.au

Media:

Nicholas Read/Kate Bell Read Corporate Phone: (08) 9388 1474

E: nicholas@readcorporate.com.au

ENDS

Competent Person's Statement

The information in this report that relates to Exploration Results is based on information compiled by Mr Michael Fowler, a Competent Person who is a Member of the AusIMM. Michael is a Director and a shareholder of Ordell. He has sufficient experience, which is relevant to the style of mineralisation and type of deposit under consideration and to the activity which he is undertaking to qualify as a Competent Person as defined in the 2012 edition of the JORC Code. Michael consents to the inclusion in the Report of the matters based on his information in the form and context in which it appears.

The references in this announcement to Exploration Results were reported in accordance with Listing Rule 5.7 in the following announcements:

- ASX release dated 11 September 2024 "Drilling confirms shallow zones of gold mineralisation at Barimaia Gold Project, WA"
- ASX Release dated 4 November 2024 "Shallow, High-Grade Gold Mineralisation Intersected at Barimaia Gold Project"
- ASX release dated 14 January 2025 "High-Grade Gold Returned in First Diamond Drill Program at Barimaia Gold Project, WA
- ASX Release dated 2 April 2025 "Further Shallow, High Grade Gold Mineralisation Intersected at Barimaia Gold Project, WA"
- ASX Release dated 16 April 2025 "New Zone of Shallow, High-Grade Gold Mineralisation Intersected at Barimaia"
- ASX Release dated 19 May 2025 "Aircore Drilling Expands Prospective Barimaia Intrusion to +7km of Strike"

The Company confirms it is not aware of any new information or data that materially affects the information in the original reports and that the form and context in which the Competent Person's findings are presented have not been materially modified from the original reports.

Table 1: Reverse Circulation Drilling Results 25BARC141 to 147 and 25BADD011 to 015 (RC pre-collars). All Holes Drilled Within Sequence Are Listed.

Hole ID	MGA East	MGA North	mRL	Max	Dip	MGA Azi	From (m)	To (m)	Int (m)	Gold (g/t)
				Depth (m)						
25BADD011	585,515	6,891,680	410	68	-60	350	42	46	4	0.49
25BADD012	585,675	6,891,680	410	86	-60	350	36	44	8	0.82
							85	86	1	0.63
25BADD013	585,790	6,891,760	410	56	-60	350	55	56	1	1.03
25BADD014	585,665	6,891,810	410	80	-60	260	42	49	7	0.55
							56	65	9	0.83



Hole ID	MGA East	MGA North	mRL	Max	Dip	MGA Azi	From (m)	To (m)	Int (m)	Gold (g/t)
				Depth (m)						
25BADD015	585,843	6,891,841	410	80	-60	260	75	77	2	0.51
25BARC141	585,490	6,891,890	411	86	-60	0	10	24	14	1.36
							22	27	5	0.57
							37	42	5	1.38
25BARC142	585,590	6,891,970	411	60	-60	0	23	26	3	1.47
25BARC143	585,640	6,891,980	411	86	-60	0	13	23	10	1.07
							32	36	4	1.40
25BARC144	585,690	6,891,970	411	120	-60	0	36	38	2	0.50
25BARC145	585,690	6,891,890	411	150	-60	0	33	54	21	0.69
						includes	33	39	6	1.22
25BARC146	585,790	6,891,990	411	120	-60	0	14	19	5	1.20
							23	28	5	0.67
25BARC147	585,840	6,892,020	411	120	-60	0	89	90	1	2.04

NSA – No significant intercept



Table 2: Mineral Resources of Gold Deposits in the Murchison District.

Mineral Resources

	М	Measured and Indicated			Inferred			Total		
Deposit	Tonnes (Mt)	Grade (g/t Au)	Au Ounces (Moz)	Tonnes (Mt)	Grade (g/t/ Au)	Au Ounces (Moz)	Tonnes (Mt)	Grade (g/t Au)	Au Ounces (Moz)	
Mt Magnet ¹	48.0	1.7	2.67	17.0	1.6	0.87	65.0	1.7	3.50	
Cue Gold ¹	6.0	2.6	0.50	5.3	1.8	0.31	10.0	2.0	0.81	
Dalgaranga ²	10.6	6.3	2.16	5.3	4.1	0.70	15.9	5.6	2.86	
Big Bell ³	12.0	3.2	1.25	5.9	3.1	0.59	17.9	3.2	1.84	
Paddy Flat ³	11.0	1.7	0.61	2.6	1.9	0.16	13.6	1.8	0.77	
Tuckabianna ³	3.7	2.8	0.34	2.9	2.6	0.24	6.6	2.7	0.58	
Bluebird ³	4.7	3.1	0.46	6.0	2.6	0.49	10.7	2.8	0.96	
Day Dawn 34	1.9	5.4	0.34	1.8	4.35	0.26	3.8	4.9	0.59	

^{1.} Ramelius Resources ASX Release, 2 September 2024, "Resources And Reserves Statement 2024"

^{2.} Spartan Resources ASX Release, 2 December 2024, "High-Grade Resource Hits 2.37Moz @ 8.7g/T As Pepper Soars 99% To 873,400oz @ 10.3g/T"

^{3.} Westgold ASX Release, 23 September 2024, "2024 Mineral Resource Estimate And Ore Reserves (Updated)"

^{4.} Westgold - Day Dawn includes Great Fingall and Golden Crown



JORC Table 1 Section 1 Sampling Techniques and Data

Criteria	JORC Code explanation	Certified Person Commentary
	Nature and quality of sampling (eg cut channels, random chips, or specific specialised industry standard measurement tools appropriate to the minerals under investigation, such as down hole gamma sondes, or handheld XRF instruments, etc). These examples should not be taken as limiting the broad meaning of sampling.	Sampling by Ordell Minerals was undertaken using standard industry practices with diamond drilling (DDH), reverse circulation drilling (RC) and aircore drilling (AC). Sampling by previous companies was undertaken using standard industry practices with diamond drilling (DDH), reverse circulation (RC) drilling, RAB and air core (AC) by previous operators.
	Include reference to measures taken to ensure sample representivity and the appropriate calibration of any measurement tools or systems used.	All co-ordinates are in UTM grid (GDA94 Z50) and drill hole collars have been surveyed by hand held GPS and DGPS for the majority of DDH and RC holes.
	Aspects of the determination of mineralisation that are Material to the Public Report. In cases where 'industry standard' work has been done this would be relatively simple (eg 'reverse circulation drilling was used to obtain 1 m samples from which 3 kg was pulverised to	Ordell DDH was completed using a HQ and NQ drilling bit for all diamond holes. Core selected from geological observation was cut in half for sampling, with a half core sample sent for assay at measured geological intervals. RC holes were sampled on a 1m basis with samples collected from a cone splitter mounted on the drill rig cyclone. 1m analytical sample ranges from
Sampling techniques	produce a 30 g charge for fire assay'). In other cases more explanation may be required, such as where there is coarse gold that has inherent sampling problems. Unusual commodities or mineralisation types (eg submarine nodules) may warrant	a typical 2.5 - 3.5kg. AC samples were collected from a rig mounted cyclone by bucket at 1m intervals and laid on the ground in rows of 10m. The 1m bulk samples were sampled with a scoop to generate 5m composite samples of approximately 2.5kg. An additional 1m EOH multi-element sample was taken.
teciniques	disclosure of detailed information.	Pre Genesis (IGO and Metallo)
		Independence Group used RC and aircore drilling to obtain 1m samples from which analytical samples were formed with composite sample intervals of 4m and 1m bottom of hole samples.
		Metallo Pty Ltd used aircore and RAB drilling to obtain 1m samples from which analytical samples were formed with sample intervals ranging from 1 to 4m.
		Genesis (Metallo)
		DDH was completed using a HQ and NQ drilling bit for all diamond holes. Core selected from geological observation was cut in half for sampling, with a half core sample sent for assay at measured geological intervals. All DDH samples were fully pulverized at the lab to -75 microns, to produce a 50g charge for Fire Assay with ICP-MS finish for Au.
		RC samples were split using a rig-mounted cone splitter at 1m intervals to obtain an analytical sample. Five metre composite spear samples were collected for each hole from which 2 to 3 kg was dried, crushed and pulverised to produce a 50 g charge for fire assay. One metre split samples were then collected and submitted to the laboratory for areas of known mineralisation or anomalism generally over 0.1g/t gold.
		AC samples were collected from a rig mounted cyclone by bucket at 1m intervals and laid on the ground in rows of 10m. The 1m bulk samples were sampled with a scoop to generate 5m composite samples of approximately 2.5kg. An additional 1m EOH multi-element sample was taken.
	Drill type (eg core, reverse circulation,	Ordell
Drilling techniques	open-hole hammer, rotary air blast, auger, Bangka, sonic, etc) and details (eg core diameter, triple or standard tube, depth of	DDH was undertaken by Precision Exploration Drilling and K-Drill using HQ2 or NQ3 size drill bits.
	diamond tails, face-sampling bit or other type, whether core is oriented and if so, by what method, etc).	RC face sampling drilling was completed using a 5.5" drill bit. Drilling was undertaken by Challenge Drilling using a custom-built truck mounted rig.



Criteria	JORC Code explanation	Certified Person Commentary
Chronia	Tono odu oxpanianon	AC drilling was carried out using a 3½" blade bit to refusal, generally at the fresh rock interface. Drilling was undertaken by Gyro Drilling using a custom-built truck mounted rig.
		Pre Genesis (IGO and Metallo)
		RC drilling used a face sampling bit. Conventional equipment was used for RAB and AC drilling.
		Genesis (Metallo)
		DDH was undertaken by Terra Drilling using HQ2 or NQ3 size for drill sampling and assay.
		RC face sampling drilling was completed using a 5.5" drill bit with drilling was undertaken by Challenge Drilling using a custom-built truck mounted rig.
		AC drilling was carried out using a 3½" blade bit to refusal, generally at the fresh rock interface. Drilling was undertaken by Challenge Drilling using a custom-built truck mounted rig.
	Method of recording and assessing core	Ordell
	and chip sample recoveries and results assessed.	DDH core recovery was measured.
		RC sample recoveries were visually estimated to be of an industry acceptable standard. Moisture content and sample recovery is recorded for each RC 1m sample.
		AC sample recoveries were visually estimated to be of an industry acceptable standard. Moisture content and sample recovery is recorded for each AC sample.
		Pre Genesis (IGO and Metallo)
		Recoveries from historical drilling are not documented but drilling conditions, recoveries and sample size were reported to be good.
		Genesis (Metallo)
		DDH core recovery was measured.
		RC sample recoveries were visually estimated to be of an industry acceptable standard. Moisture content and sample recovery is recorded for each RC sample.
Drill sample recovery		AC sample recoveries were visually estimated to be of an industry acceptable standard. Moisture content and sample recovery is recorded for each AC sample.
	Measures taken to maximise sample recovery and ensure representative nature	Ordell
	of the samples.	DDH core recovery was considered to be good.
		The RC samples were dry and very limited ground water was encountered in shallow drilling (<100m). Ground water increased at depth.
		>95% of AC samples were dry and very limited ground water was encountered.
		Pre Genesis (IGO and Metallo)
		Recoveries from historical drilling are not documented but drilling conditions, recoveries and sample size were reported to be good.
		Genesis (Metallo)
		DDH core recovery was considered to be very good.
		The RC samples were dry and very limited ground water was encountered.
		>95% of AC samples were dry and very limited ground water was encountered.
	Whether a relationship exists between sample recovery and grade and whether	Ordell



Criteria	JORC Code explanation	Certified Person Commentary
	sample bias may have occurred due to	No bias was noted between sample recovery and grade.
	preferential loss/gain of fine/coarse material.	Previous explorers reported no bias between sample recovery and grade.
	Whether core and chip samples have been geologically and geotechnically logged to	<u>Ordell</u>
	a level of detail to support appropriate Mineral Resource estimation, mining studies and metallurgical studies.	The detail of logging is considered suitable to support a Mineral Resource estimation for the DDH and RC drilling completed by Ordell.
		Logging of lithology, structure, alteration, mineralisation, regolith and veining was undertaken at 1 m intervals for RC drilling.
		Pre Genesis (IGO and Metallo)
		The detail of logging is considered suitable to support a Mineral Resource estimation for the RC drilling however AC and RAB sampling is not appropriate for Mineral Resource estimation.
		Logging of lithology, structure, alteration, mineralisation, regolith and veining was undertaken at 1m intervals for RC drilling.
		Genesis (Metallo)
		The detail of logging is considered suitable to support a Mineral Resource estimation for the DDH and RC drilling completed by Genesis.
		AC sampling is not considered suitable to support a Mineral Resource estimation.
Logging	Whether logging is qualitative or	<u>Ordell</u>
	quantitative in nature. Core (or costean, channel, etc) photography.	Detailed logging of lithology, structure, alteration, mineralisation, regolith and veining was undertaken. Photography of diamond core is undertaken during the logging process. Logging of lithology, structure, alteration, mineralisation, regolith and veining was undertaken at 1m intervals for RC and AC drilling. Photography of chip trays was completed.
		Pre Genesis (IGO and Metallo)
		Logging of lithology, structure, alteration, mineralisation, regolith and veining was undertaken.
		Genesis (Metallo)
		Detailed logging of lithology, structure, alteration, mineralisation, regolith and veining was undertaken. Photography of diamond core is undertaken during the logging process. Logging of lithology, structure, alteration, mineralisation, regolith and veining was undertaken at 1m intervals for RC drilling. Photography of chip trays was completed.
	The total length and percentage of the	<u>Ordell</u>
	relevant intersections logged.	All drill holes were logged in full.
		Historically all drill holes were logged in full.
	If core, whether cut or sawn and whether quarter, half or all core taken.	Ordell
	quarter, rian or an core takeri.	Where drilling was completed using DDH, half core was sampled except for duplicate samples where quarter core was taken.
		Genesis (Metallo)
Sub-sampling techniques and sample preparation		Where drilling was completed using DDH half core was sampled except for duplicate samples where quarter core was taken.
	If non-core, whether riffled, tube sampled, rotary split, etc and whether sampled wet	<u>Ordell</u>
	or dry.	Reverse circulation holes were sampled at 1m intervals collected via a cyclone, dust collection system and cone splitter.
		Air core holes were sampled at 1m intervals collected via a cyclone.
		Pre Genesis (IGO and Metallo)



Criteria	JORC Code explanation	Certified Person Commentary
		RC holes were sampled at 1m intervals collected via a cyclone, dust collection system and cone splitter.
		AC holes were sampled at 1m intervals collected via a cyclone.
		Genesis (Metallo)
		Reverse circulation holes were sampled at 1m intervals collected via a cyclone, dust collection system and cone splitter.
		Air core holes were sampled at 1m intervals collected via a cyclone.
	For all sample types, the nature, quality	<u>Ordell</u>
	and appropriateness of the sample preparation technique.	DDH and RC samples were analysed at Intertek Genalysis in Perth. Samples were dried at approximately 105°C. A Boyd crusher crushed samples to ~3mm in preparation for analysis. The sample preparation technique is considered appropriate.
		AC samples were collected as 5m composites and 1m bottom of hole samples. Samples were analysed at Intertek Genalysis in Perth following preparation in Perth. Samples were dried at approximately 120°C with the sample then being presented to a robotic circuit. In the robotic circuit, a modified and automated Boyd crusher crushes the samples to –2mm. The resulting material is then passed to a series of modified LM5 pulverisers and ground to a nominal 85% passing of 75µm. The milled pulps were weighed out (25g) and underwent Aqua-Regia digest and were analysed by Inductively Coupled Plasma Mass Spectrometry (aMS) with a 1ppb gold detection limit. Bottom of hole samples had a Multi-acid digest including Hydrofluoric, Nitric, Perchloric and Hydrochloric acids in Teflon Tubes. The samples were analysed by Inductively Coupled Plasma Mass Spectrometry.
		Pre Genesis (IGO and Metallo)
		All samples from Metallo and Independence Group were analysed at Intertek Genalysis in Perth.
		RC samples were dried at approximately 120°C with the sample then being presented to a robotic circuit. In the robotic circuit, a modified and automated Boyd crusher crushes the samples to –2mm. The resulting material is then passed to a series of modified LM5 pulverisers and ground to a nominal 85% passing of 75µm. The milled pulps were weighed out (50g) and underwent analysis by fire assay (method FA50/OE04).
		AC and RAB samples were analysed at Intertek Genalysis in Perth. Samples were dried at approximately 120°C with the sample then being presented to a robotic circuit. In the robotic circuit, a modified and automated Boyd crusher crushes the samples to –2mm. The resulting material is then passed to a series of modified LM5 pulverisers and ground to a nominal 85% passing of 75µm. The milled pulps were weighed out (25g) and underwent analysis by aqua regia (method AR25/aMS) with a 1ppb gold detection limit.
		Genesis (Metallo)
		DDH and RC samples were analysed at Intertek Genalysis in Perth following preparation in Perth. Samples were dried at approximately 120°C with the sample then being presented to a robotic circuit. In the robotic circuit, a modified and automated Boyd crusher crushes the samples to –2mm. The resulting material is then passed to a series of modified LM5 pulverisers and ground to a nominal 85% passing of 75µm. The milled pulps were weighed out (50g) and underwent analysis by fire assay (method FA50/OE04).
		AC samples were collected as 5m composites and 1m bottom of hole samples. Samples were analysed at Intertek Genalysis in Perth following preparation in Perth. Samples were dried at approximately 120°C with the sample then being presented to a robotic circuit. In the robotic circuit, a modified and automated Boyd crusher crushes the samples to –2mm. The resulting material is then passed to a series of modified LM5 pulverisers and ground to a nominal 85% passing of 75µm. The milled pulps were weighed



Criteria	JORC Code explanation	Certified Person Commentary
		out (50g) and underwent analysis by aqua regia and fire assay (method FA50/OE04).
	Quality control procedures adopted for all	<u>Ordell</u>
	sub-sampling stages to maximise representivity of samples.	Ordell submitted standards and blanks into the DDH and RC sample sequence as part of the QAQC process. CRM's and blanks were inserted at a ratio of approximately 1-in-40 samples. Field duplicate samples were submitted at a ratio of approximately 1-in-20 samples.
		Pre Genesis (IGO and Metallo)
		Both Metallo and Independence Group submitted standards and blanks into their sample sequences as part of the QAQC process. The analytical technique used approaches total dissolution of gold and partial (AR). No QAQC issues were reported.
		Genesis (Metallo)
		Genesis submitted standards and blanks into the sample sequence as part of the QAQC process. CRM's were inserted at a ratio of approximately 1-in-40 samples.
	Measures taken to ensure that the	Ordell
	sampling is representative of the in situ material collected, including for instance results for field duplicate/second-half sampling.	Sampling was carried out using Ordell's protocols and QAQC procedures as per industry best practice. Duplicate samples were routinely submitted and checked against originals for all drilling methods.
		Pre Genesis (IGO and Metallo)
		Both Metallo and Independence Group submitted standards and blanks into their sample sequences as part of the QAQC process. The analytical technique used approaches total dissolution of gold and partial (AR). No QAQC issues were reported.
		Genesis (Metallo)
		Sampling was carried out using Genesis' protocols and QAQC procedures as per industry best practice. Duplicate samples were routinely submitted and checked against originals.
	Whether sample sizes are appropriate to the grain size of the material being sampled.	Sample sizes are considered to be appropriate to correctly represent the style of mineralisation, the thickness and consistency of the intersections.
	The nature, quality and appropriateness of	<u>Ordell</u>
	the assaying and laboratory procedures used and whether the technique is considered partial or total.	Ordell DDH and RC samples have been analysed by Chrysos PhotonAssay™ at Intertek laboratory in Perth. Samples for PhotonAssay™ are dried at 105°C and then crushed to 3mm. A rotary splitter is then used to collect a 500g subsample, which is placed in the single use PhotonAssay™ jar. The jar is then fed into the Photon analyser with gold reported at detection limits of 0.02ppm to 350ppm.
		The analytical techniques used by previous explorers approaches total dissolution of gold.
Quality of assay data and laboratory tests		Ordell AC samples underwent Aqua-Regia digest and may not allow total dissolution of gold.
	For geophysical tools, spectrometers, handheld XRF instruments, etc, the parameters used in determining the analysis including instrument make and model, reading times, calibrations factors applied and their derivation, etc.	Ordell pXRF analyses is undertaken on selected holes.
	Nature of quality control procedures adopted (eg standards, blanks, duplicates, external laboratory checks) and whether acceptable levels of	Ordell In addition to Ordell's standards, duplicates and blanks, Intertek Genalysis incorporated laboratory QAQC including standards, blanks and repeats as a standard procedure. Certified reference materials that are relevant to the



Criteria	JORC Code explanation	Certified Person Commentary
Sitteria	accuracy (ie lack of bias) and precision have been established.	type and style of mineralisation targeted were inserted at regular intervals. Results from certified reference material highlight that sample assay values are accurate. Duplicate analysis of samples showed the precision of samples is within acceptable limits.
		Genesis (Metallo)
		In addition to Genesis' standards, duplicates and blanks, Intertek Genalysis incorporated laboratory QAQC including standards, blanks and repeats as a standard procedure. Certified reference materials that are relevant to the type and style of mineralisation targeted were inserted at regular intervals.
		Results from certified reference material highlight that sample assay values are accurate.
		Duplicate analysis of samples showed the precision of samples is within acceptable limits.
	The verification of significant intersections by either independent or alternative company personnel.	A Director of Ordell Minerals Limited verified the significant intercepts. No independent verification occurred.
	The use of twinned holes.	No twinned holes were completed.
Verification of	Documentation of primary data, data entry	Ordell
	procedures, data verification, data storage (physical and electronic) protocols.	Logging of data was completed in the field with logging data entered using a Toughbook with a standardised excel template with drop down fields. Data is stored in a custom designed database maintained by an external DB consultant.
sampling and assaying		Pre Genesis (IGO and Metallo)
assayiiig		Primary data documentation was not provided to Genesis but data provided was well organized and securely stored in a relational database;
		Genesis (Metallo)
		Logging of data was completed in the field with logging data entered using a Toughbook with a standardised excel template with drop down fields. Data was stored in a custom designed database maintained by an external DB consultant.
	Discuss any adjustment to assay data.	No adjustments have been made to assay data.
	Accuracy and quality of surveys used to locate drill holes (collar and down-hole	All maps and sample locations are in MGA Zone50 GDA grid and have been measured by hand-held GPS with an accuracy of ±2 metres.
Location of data	surveys), trenches, mine workings and other locations used in Mineral Resource estimation.	Collar locations were planned and pegged using a handheld Garmin GPS with reference to known collar positions in the field.
politis	Specification of the grid system used.	MGA Zone50 GDA.
	Quality and adequacy of topographic control.	Drill hole collar RL's are +/-2m accuracy. Topographic control is considered adequate for the stage of development.
	Data spacing for reporting of Exploration Results.	DDH and RC drill spacing is variable with sections ranging from 40m to 100m apart.
		AC drilling is on a nominal grid of 100m x 100m in the McNabs area increasing to $400m \times 100m$ to the south and east.
Data spacing and distribution	Whether the data spacing and distribution is sufficient to establish the degree of geological and grade continuity appropriate for the Mineral Resource and Ore Reserve estimation procedure(s) and classifications applied.	The current data spacing is not sufficient to confirm both geological and grade continuity to support the definition of Mineral Resource, and the classifications applied under the 2012 JORC Code.
	Whether sample compositing has been applied.	No compositing has been applied.
Orientation of	Whether the orientation of sampling	Ordell
data in relation	achieves unbiased sampling of possible	



Criteria	JORC Code explanation	Certified Person Commentary
to geological structure	structures and the extent to which this is known, considering the deposit type.	DDH and RC holes were generally angled to MGA grid north. Previous Explorers RC holes were generally angled to MGA grid west or MGA grid south. Holes were generally angled to MGA grid north or vertical.
	If the relationship between the drilling orientation and the orientation of key mineralised structures is considered to have introduced a sampling bias, this should be assessed and reported if material.	No orientation-based sampling bias is known at this time.
Sample security	The measures taken to ensure sample security.	Ordell Chain of custody was managed by Ordell. There were no issues. Pre Genesis (IGO and Metallo) Sample security measures are not known. Genesis (Metallo) Chain of custody was managed by Genesis. No issues were reported.
Audits or reviews	The results of any audits or reviews of sampling techniques and data.	No audits or reviews of sampling techniques and data were completed.



JORC Table 1 Section 2 Reporting of Exploration Results

Criteria	JORC Code explanation	Certified Person Commentary
Mineral tenement and land tenure status	Type, reference name/number, location and ownership including agreements or material issues with third parties such as joint ventures, partnerships, overriding royalties, native title interests, historical sites, wilderness or national park and environmental settings.	The Project comprises tenements: P58/1751 P58/1752 P58/1762 P58/1763 P58/1764 P58/1765 P58/1956 E58/574 M58/361 M58/371 P58/2026 PLA58/2030 PLA58/2031 PLA58/2031 Ordell Minerals Limited is the legal and beneficial owner of 100% of the share capital in Metallo Resources Pty Ltd (Metallo). Metallo is a party to the Mt Magnet Joint Venture Agreement (Barimaia JV) dated 29 November 2019 (JV Agreement) and currently holds an 80.3% equity in the JV.
	The security of the tenure held at the time of reporting along with any known impediments to obtaining a licence to operate in the area.	The tenements are in good standing.
	Acknowledgment and appraisal of exploration by other parties.	Limited modern day gold exploration had been carried out within the Project area prior to 2009 due to the area being largely covered by transported material and being regarded by previous explorers as being largely underlain by non-prospective granites.
		Independence Group – 2009
		In February 2009, Ralph McNab, a prospector based in Mt Magnet, submitted to IGO the assay results from a Water Corporation water bore completed 18 months before on historic P58/1461. The water bore was located 5km SSE of the town of Mt Magnet. This hole MMWC05 (vertical hole to 98m) returned 48m @ 0.18g/t Au from 36m with a peak gold intercept of 4m @ 0.72 g/t Au.
		On receipt of the data from McNab, IGO reviewed the area, including resampling the Water Corporation bore which led to IGO entering into a Joint Venture with McNab to explore the area.
Exploration done by other parties		A total of 39 AC drill holes were drilled by IGO in September 2009, with the objective of testing the extent of the mineralisation along the interpreted strike (then NE). However, the drilling failed to delineate any significant gold mineralisation and IGO decided to drop the JV with the tenement holders.
parties		Following the return of the tenements McNab decided to follow-up the anomalous water bore (MMWC005) with deeper reverse circulation (RC) holes. Results from the follow up holes replicated anomalism and also intersected higher grade and widths of gold anomalism (11m @ 1g/t Au). Mineralisation was noted to be hosted in sulphidic felsic porphyry but also present within the hanging wall ultramafic schists. The footwall was described as a granite and did not contain any mineralisation.
		Independence Group – 2013 to 2015
		The project was once again submitted to IGO for review in late 2013 who subsequently reacquired the Project under a new JV arrangement.
		IGO completed a multi-element RC sample pulp re-assaying program in March 2014 which highlighted a strong geochemical association of Au, Bi, Te, Pb, W and Ag. This element association was noted to be similar to the nearby Quasar Gold deposit at Ramelius' Mt Magnet Gold Project.
		IGO completed an AC drilling program in December 2014 to follow up on the previous RC programme and to identify new regional targets. A total of 76



Criteria	JORC Code explanation	Certified Person Commentary
		AC holes were completed with further significant gold intersections returned from both within and on the contacts of porphyry intrusions with the enclosing ultramafic units.
		During mid-2015, IGO suddenly withdrew from the JV citing difficult market conditions and a refocus of exploration activities away from gold due to the announcement of their takeover of Sirius Resources. IGO surrendered or divested a number of early-stage gold projects at that time.
		Metallo 2016
		In late 2015 the Project owners engaged consultants to undertake a technical review of the Project with the aim of drawing conclusions on remnant prospectivity and, if warranted, recommendations for future exploration programs. Following the review, 68 AC holes for 2,033m and 19 RAB holes for 403m were drilled in June 2016 at the McNabs, McNabs SW and McNabs East. The completed geological reviews and drilling program at McNabs successfully extended the known gold anomalism to an area of 1.5km x 0.5km with mineralisation at the time considered open in many areas. Twenty-one holes returned gold intersections greater than 0.1g/t Au. The McNabs Central and McNabs SW Prospects (Figure 5) were deemed ready for follow-up RC drilling while McNabs East required additional AC drilling to refine the targets.
		Genesis Minerals Limited – 2017 to 2023
		Genesis Minerals acquired Metallo Resources in 2017 and following the acquisition completed reconnaissance mapping, a data review as well as RC and AC drill programs from mid-2017 to 2021.
		A total of 209 AC holes for 3391m, 47 RC holes for 5,062m and 2 diamond holes for 245m were drilled. Drilling confirmed the presence of extensive porphyry intrusions hosting broad, low-grade, disseminated gold mineralisation with localised high-grade zones.
		Initial RC drilling in 2017 by Genesis was completed at the McNabs, McNabs SW and McNabs East together with AC drilling which expanded and defined the McNabs East area. The AC drilling program defined a coherent, east west trending +0.1g/t Au anomaly over +1km associated with a felsic porphyry intrusion(s) within mafic to ultramafic units. All of the 2017 RC drill holes were drilled MGA grid west.
		A very wide spaced test of the 2017 AC defined gold anomalism was completed in 2018 with RC drilling. The majority of the 2018 RC holes were drilled MGA grid south orthogonal to the interpreted gold mineralised felsic porphyry intrusions defined by AC drilling.
		Further AC drilling was completed in 2019 and 2021. The 2019 drilling continued to define anomalous gold mineralisation further to the east of McNabs East and also test areas to the south to define the granite greenstone contact. AC drilling in 2021 further expanded gold anomalism within the main felsic intrusion to the east of McNabs East.
	Deposit type, geological setting and style of mineralisation.	The geology of the Project is dominated by late granites to the south, with ultramafic-mafic lithologies to the north and felsic volcanics and sediments (BIF) the west. The granite contact is poorly defined and drilling at McNabs shows the contact to be further south than interpreted on 250,000 GSWA geology maps, indicating prospective greenstone lithologies to be more extensive and adding to the overall prospectivity of the area.
Geology		Structurally the Project is dominated by a series of NW trending structural corridors and lesser NE trending Boogardie Break (an important control to the majority of mineralisation in the Mt Magnet District) corridors with minor cross cutting features. The structural interpretation is largely taken from magnetics, however the low magnetic contrast between lithologies and transported cover makes confirmation difficult.
		The gold mineralisation and alteration style identified to date comprises felsic intrusion(s) associated mineralisation, where gold is hosted within silica-sericite-pyrite altered felsic bodies. This style of mineralisation is less



Criteria	JORC Code explanation	Certified Person Commentary
		common than the typical BIF hosted mineralisation of the Mt Magnet District.
Drill hole Information	A summary of all information material to the understanding of the exploration results including a tabulation of the following information for all Material drill holes: o easting and northing of the drill hole collar o elevation or RL (Reduced Level – elevation above sea level in metres) of the drill hole collar o dip and azimuth of the hole o down hole length and interception depth o hole length.	Appropriate tabulations for drill results have been included in this report.
	If the exclusion of this information is justified on the basis that the information is not Material and this exclusion does not detract from the understanding of the report, the Competent Person should clearly explain why this is the case.	Appropriate tabulations for drill results have been included in this report.
Data aggregation methods	In reporting Exploration Results, weighting averaging techniques, maximum and/or minimum grade truncations (eg cutting of high grades) and cut-off grades are usually Material and should be stated	No top cuts were applied. Intercepts results were formed from 1m samples.
	Where aggregate intercepts incorporate short lengths of high grade results and longer lengths of low grade results, the procedure used for such aggregation should be stated and some typical examples of such aggregations should be shown in detail.	Maximum internal dilution of 3m was included.
	The assumptions used for any reporting of metal equivalent values should be clearly stated.	No metal equivalent values are currently used for reporting of exploration results
Relationship between mineralisation widths and intercept lengths	These relationships are particularly important in the reporting of Exploration Results. If the geometry of the mineralisation with respect to the drill hole angle is known, its nature should be reported. If it is not known and only the down hole lengths are reported, there should be a	Only down hole lengths are reported. Down hole length, true width not known.
	clear statement to this effect (eg 'down hole length, true width not known').	Appropriate plans are included in this report
Diagrams	Appropriate maps and sections (with scales) and tabulations of intercepts should be included for any significant discovery being reported These should include, but not be limited to a plan view of drill hole collar locations and appropriate sectional views.	Appropriate plans are included in this report.
Balanced reporting	Where comprehensive reporting of all Exploration Results is not practicable, representative reporting of both low and high grades and/or widths should be	All significant exploration results are reported and all drill holes listed.



Criteria	JORC Code explanation	Certified Person Commentary
	practiced to avoid misleading reporting of Exploration Results.	
Other substantive exploration data	Other exploration data, if meaningful and material, should be reported including (but not limited to): geological observations; geophysical survey results; geochemical survey results; bulk samples – size and method of treatment; metallurgical test results; bulk density, groundwater, geotechnical and rock characteristics; potential deleterious or contaminating substances.	No meaningful data collected at this early stage of exploration.
	The nature and scale of planned further work (eg tests for lateral extensions or depth extensions or large-scale step-out drilling).	Further work will include systematic infill and extensional drilling.
Further work	Diagrams clearly highlighting the areas of possible extensions, including the main geological interpretations and future drilling areas, provided this information is not commercially sensitive.	Appropriate plans are included in this report.