

HIGH GRADE GOLD IN A WORLD CLASS JURISDICTION CAPE RAY GOLD PROJECT May 2019 East Coast Roadshow

DISCLAIMER

Disclaimer and Forward Looking Statements

ATADOR

This presentation is not a prospectus nor an offer of securities for subscription or sale in any jurisdiction nor a securities recommendation. The information in this presentation is an overview and does not contain all information necessary for investment decisions. In making investment decisions, investors should rely on their own examination of Matador Mining Limited (Matador or the Company) and consult with their own legal, tax, business and/or financial advisers in connection with any acquisition of securities or interest in the Cape Ray Project. The information contained in this presentation has been prepared in good faith by the Company. However, no representation or warranty, express or implied, is made as to the completeness or adequacy of any statements, estimates, opinions or other information contained in this presentation. To the maximum extent permitted by law, the Company, its directors, officers, employees and agents disclaim liability for any loss or damage which may be suffered by any person through the use of, or reliance on, anything contained in or omitted from this presentation. Certain information in this presentation refers to the intentions of the Company, but these are not intended to be forecasts, forward looking statements, or statements about future matters for the purposes of the Corporations Act 2001 (Cth) or any other applicable law. The occurrence of events in the future are subject to risks, uncertainties and other factors that may the Company's actual results, performance or achievements to differ from those referred to in this presentation to occur as contemplated. The presentation contains only a synopsis of more detailed information available in relation to the matters described in this document and accordingly no reliance may be placed for any purpose whatsoever on the sufficiency or completeness of such information and to do so could potentially expose you to a significant risk of losing any of the property invested by you or incurring by you of additional liability. Recipients of this presentation should conduct their own investigation, evaluation and analysis of the business, data and property described in this presentation. In particular, any estimates or projections or opinions contained herein necessarily involve significant elements of subjective judgment, analysis and assumptions and you should satisfy yourself in relation to such matters.

Mineral Resources

The information in this Presentation that relates to the Mineral Resource estimate for the Cape Ray Gold Project was announced on 30 January 2019. Matador confirms that it is not aware of any new information or data that materially affects the information included in the announcement of 30 January 2019 and that all material assumptions and technical parameters underpinning the Mineral Resource estimate in the announcement of 30 January 2019 continue to apply and have not materiallychanged.

Exploration Target

The information in this Presentation that relates to the Exploration Target for the Cape Ray Gold Project was announced on 7 August 2018. The potential quantity and grade of the Exploration Target is conceptual in nature and therefore is an approximation. There has been insufficient exploration to estimate a Mineral Resource across the entire Project and it is uncertain if further exploration will result in the estimation of a Mineral Resource across the entire Project. Matador confirms that it is not aware of any new information or data that materially affects the information included in the announcement of 7 August 2018.

Exploration Results and Metallurgical Testwork Results

The information in this Presentation that relates to exploration results and metallurgical testwork results was announced on 5 April 2018, 31 January 2019, 26 February 2019 and 12 March 2019 respectively. Matador confirms that it is not aware of any new information or data that materially affects the information included in the announcements of 5 April 2018, 31 January 2019, 26 February 2019, 12 March 2019 and 2 May 2019.

MATADOR MINING (MZZ.ASX)

65km of strike along prolific Cape Ray Shear Zone

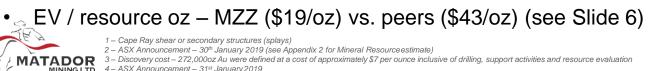
One of the most prospective, yet under explored gold regions in North America

Majority of gold discovered in Newfoundland is along the Cape Ray Shear Zone¹

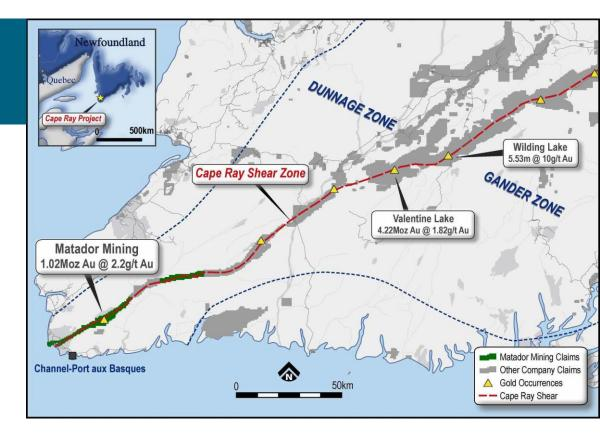
Investment Rationale:

- JORC resource 1.02Moz at 2.2g/t Au²
- Discovery cost (2018 exploration program) \$7/oz Au³
- Positive metallurgical test work (CIL 96% recovery)⁴
- Fully funded exploration program \$5.0m cash⁵
- +10,000m drill program to commence in June
- World class supporting infrastructure (roads, power, port, workforce)

Significantly under-valued compared to ASX listed gold peers



5 - Includes \$2.9m from Tranche 2 placement that is subject to shareholder approval (ASX announcement 3rd April 2019)



MATADOR MINING (MZZ.ASX)

\$5m capital raising and Acquisition of Project


Capital raising underpins aggressive upcoming exploration strategy

Capital Raising:

- \$5m placement to Sophisticated and Professional Investors
 - \$0.16/share with one free attached option¹
- Highly regarded mining executive, Mark Clark and other WA gold mining figures, including Nick Giorgetta cornerstone the Placement
- Funds raised will be used in the upcoming exploration program
- Two Tranche placement shareholder approval (June 2019)

Increase ownership at the Cape Ray Project to 100%

- Acquire outstanding 20% interest for 13.5m shares
- Shareholder approval June 2019





GUIDING NEWFOUNDLAND'S GOLDEN OPPORTUNITY Corporate Snapshot - MZZ:ASX

CAPITAL STRUCTURE¹

98.6m

Shares on Issue

~5.0m Cash as at 30th April

~25m Market Cap at A\$0.25

68.3m

Options (\$0.20 – \$0.75)

BOARD AND MANAGEMENT

Keith Bowes Executive Director – Technical Adam Kiley Executive Director – Corporate Grant Davey Non-Executive Director Alf Gillman Geological Consultant Stuart McKenzie Company Secretary

1- On completion of Tranche 2 Placement and 20% acquisition, which is subject to shareholder approval (ASX announcement 3^d April 2019)



matadormining.com.au

CAPE RAY - TICKS THE RIGHT BOXES

| Significant valuati | on opportunity v | | | | |
|--|--|---|----------------|---|--|
| 82 31 | | 15 | 6 | 4 | |
| companies companies | | companies | companies | companies | |
| ASX listed gold explorers and developers ¹ | Resource > 1Moz Au (Av. Grade 1.6g/t) | Gold grade > 2g/tSovereign riskPeer comparisonTop 25 jurisdiction as per the ser Institute (2017) | | Metallurgy Metallurgical recoveries +90% recoveries | |
| | MATADOR | | ECHO RESOURCES | Bellevue | |
| ASX TICKER | MZZ | CAI | EAR | BGL | |
| MARKET CAP (A\$ M) ² | \$25M ³ | \$42M | \$77M | \$273M | |
| RESOURCE SIZE (M oz Au) ⁴ | 1.0 | 1.1 | 1.7 | 1.5 | |
| RESOURCE GRADE (g/t Au) | 2.2 | 2.4 | 2.0 | 12.0 | |
| % OF RESOURCE - M&I | 65% | 64% | 76% | 0% | |
| OP, UG, BOTH | Both | Both | OP | UG | |
| LOCATION | Newfoundland | WA | WA | WA | |
| METALLURGICAL TESTWOR | к СIL - 96% | CIL - 96% | CIL - 92% | CIL - 96% (hist.) | |
| EV / RESOURCE OZ ⁵ | \$19 | \$34 | \$42 | \$169 | |
| PROJECT STAGE | | Exploration | DFS | Exploration | |

2 - Market capitalisation information is based on the shares on issue and closing price on the ASX as at 29th April 2019

3 – Proforma share on issue post Placement and Acquisition – ASX announcement 3rd April 2019

4 - Cut off grade applied in mineral resource estimate - MZZ: 0.5g/t Au, CAI: 0.8g/t Au, EAR: 0.5-1.0g/t Au, BGL: 3.5g/t Au

5 - Based on market capitalisation divided by attributable resource size

6 – Source: Gold Nerds, company reports

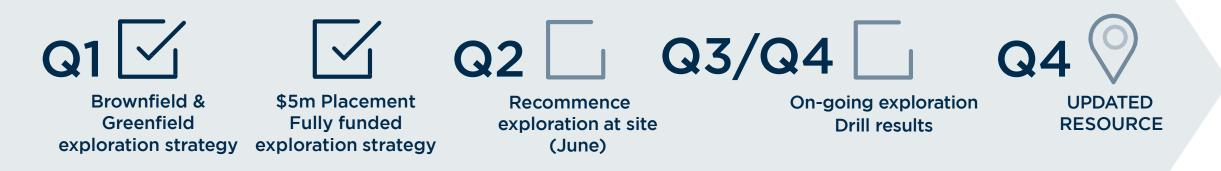
MATADOR

MININGIT

BUILDING MOMENTUM THROUGH TECHNICAL SUCCESS



Exploration success to drive news flow through 2019





- 1 Matador acquired an 80% interest in the Cape Ray Gold Project. See ASX announcement 5th April 2018
- 2 ASX announcement 30th January 2019
- 3 ASX announcement 31st January 2019
- 4 Subject to shareholder approval required (ASX announcement 3rd April 2019)

GOLD ON THE CAPE

Cape Ray Project Overview

Majority of gold discovered in Newfoundland is along the Cape Ray Shear¹

JORC (2012) Resource – 1.02M oz at 2.2g/t²

- Indicated Resource 660koz Au 2.7g/t
- Discovery cost (2018 exploration program) \$7/oz Au³

Resource contained in four deposits along 14km of strike

Open pit and underground potential

- Majority of drilling <120m from surface
- Significant potential at depth across all deposits

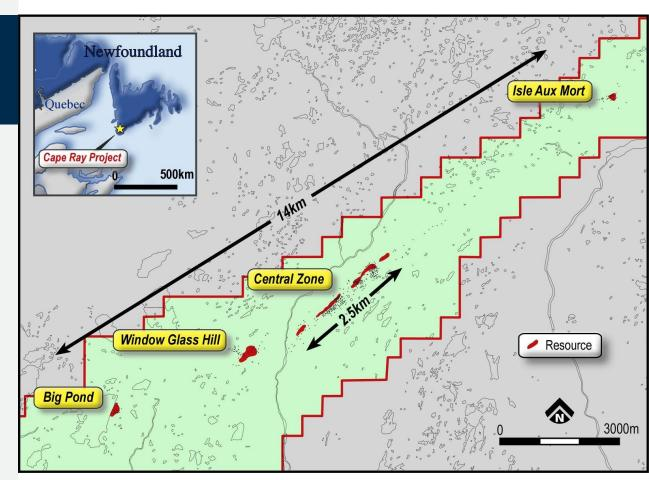
Metallurgical test work – Average recoveries (96% - CIL)⁴

Significant exploration opportunity

- +10,000m drill program to commence in June
- Limited modern exploration across majority of ground

1 – Cape Ray Shears or secondary structures (splays) 2 – ASX Announcement 30th January 2019

3 – Discovery cost – 272,000 oz Au were defined at a cost of approximately \$7 per ounce inclusive of drilling, support activities and resource evaluation 4 – ASX announcement 31st January 2019



CENTRAL ZONE

Cornerstone for future development

2.5km of strike and open in all directions

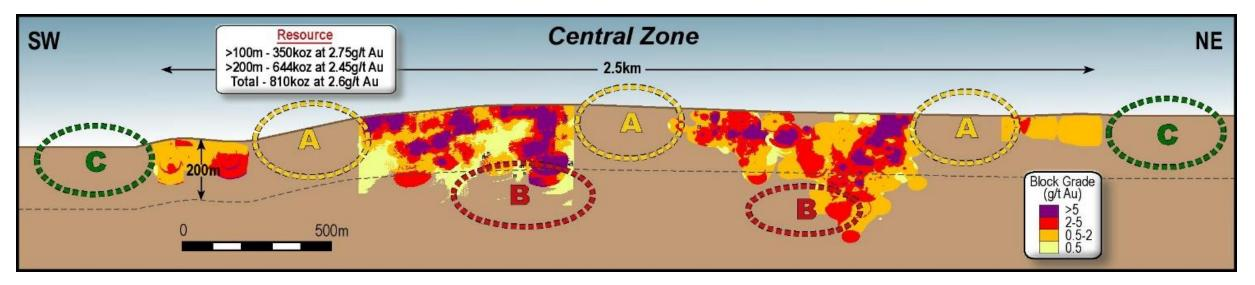
JORC (2012) Resource – 810koz at 2.6g/t Au¹

Historically modelled as numerous small projects, recent drilling indicates a single system

Major focus of upcoming exploration program

Significant open pit and under ground potential

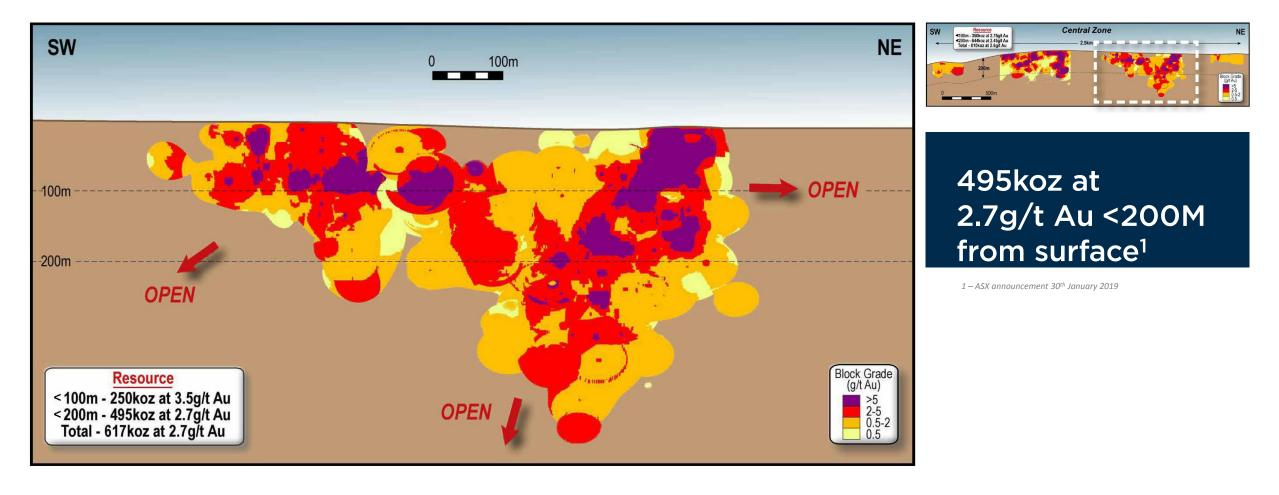
- A Fill in the "gaps" between the deposits
- B High grade potential remains open at depth
- C High grade geochem indicates potential along strike





CENTRAL ZONE

Shallow high-grade resource highlights open-pit potential





WINDOW GLASS HILL

Significant potential for large tonnage deposit

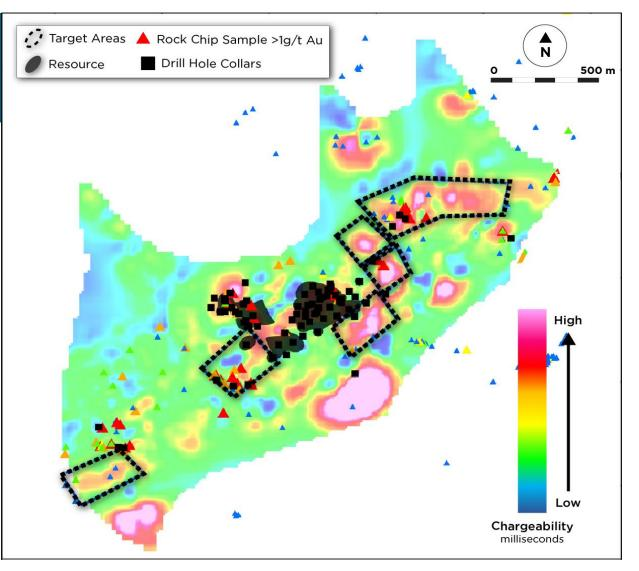
Underexplored deposit with similar characteristics to 4.2Moz Au project

Same geological, structural and mineralisation as 4.2Moz Au Valentine Lake project

- Large granite intrusion
- Second order structures from Cape Ray shear
- Shallow dipping sheeted veins, plus similar gold tenor
- Current resource 134koz au at 1.2g/t¹

Strong geophysics response due to mineral assemblage

- Quartz-pyrite-chalco-galena mineralisation provides a strong response for geophysics testwork (Appendix 6)
- Six high priority geophysical anomalies identified which align to geochem and structural geology no drilling





UNTOUCHED EXPLORATION POTENTIAL

60km of untested greenfield exploration*

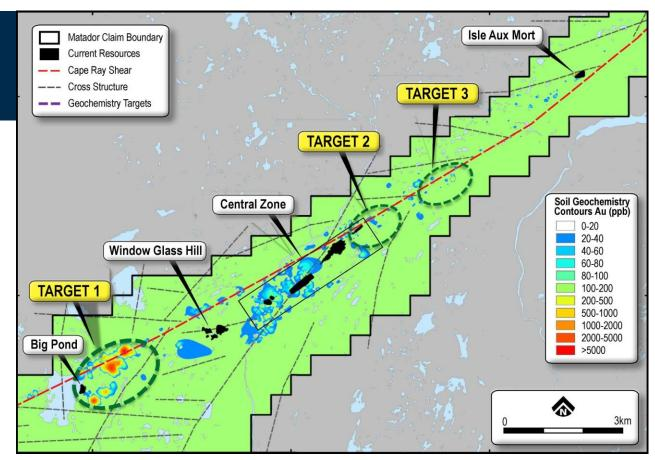
Limited historical exploration and untested by modern techniques

Historical work focused on known mineralised areas

Matador is undertaking a significant greenfield exploration program using modern exploration

- Structural mapping existing deposits hosted along the Cape Ray Shear or second order structures (splays)
- Aeromagnetic data (geophysics) support identification of cross structures
- Geochemical sampling (combination of historical and new)
 identification of surface anomalies

Priority targets to be drill-tested in the upcoming exploration season



ASX announcement 12th March 2019

MATADO

NEWFOUNDLAND'S GOLDEN CAPE

De-risked project provides value opportunity



RESOURCE 1.02Moz at 2.2g/t Au¹

METALLURGICAL recoveries 96% (CIL)² FULLY FUNDED \$5.0M cash position

SIGNIFICANT resource growth potential ~60km of untested greenfield EV / RESOURCE OZ MZZ (\$19/oz) VS. Peers (\$43/oz) (see Slide 6)

STRONG NEWS FLOW THROUGH 2019

Q3/4Q2Q4Q **Brownfield & \$5m Placement** UPDATED **On-going exploration** Recommence Greenfield **Fully funded** RESOURCE exploration assay results exploration strategy exploration strategy

> 1 – ASX announcement 30th January 2019 2 – ASX announcement 31st January 2019

MATADOF

matadormining.com.au 13

MATADOR MINING LTD

ASX:MZZ matadormining.com.au

APPENDIX 1 JORC <u>Resource¹</u>

| - | | INDICATED | | | INFERRED | | | TOTAL | |
|-----------------|------|-------------------|----------|------|-------------------|----------|-------|-------------------|----------|
| | МТ | GRADE AU (G/T) | KOZ (AU) | МТ | GRADE AU (G/T) | KOZ (AU) | МТ | GRADE AU (G/T) | KOZ (AU) |
| CENTRAL ZONE | 7.69 | 2.7 | 660 | 2.03 | 2.3 | 150 | 9.72 | 2.6 | 810 |
| ISLE AUX MORT | - | - | - | 0.78 | 2.4 | 60 | 0.78 | 2.4 | 60 |
| BIG POND | - | - | - | 0.11 | 5.3 | 18 | 0.11 | 5.3 | 18 |
| WGH | - | - | - | 3.64 | 1.2 | 134 | 3.64 | 1.2 | 134 |
| TOTAL | 7.69 | 2.7 | 660 | 6.56 | 1.7 | 360 | 14.25 | 2.2 | 1,020 |



APPENDIX 2 Exploration Target

Exploration Target of 30 to 36 million tonnes at a grade range of 1.4 to 2.4 g/t Au for 1.3Moz to 2.8Moz¹

The potential quantity and grade of the Exploration Target is conceptual in nature and therefore is an approximation. There has been insufficient exploration to estimate a Mineral Resource across the entire Project and it is uncertain if further exploration will result in the estimation of a Mineral Resource.

Considers 35% of the total strike extent

Conservative discovery and productivity metrics assumed

| Extensional Resource drilling along strike and at depth | 5km Central Zone, Big Pond, Isle aux Mort, WGH | |
|---|---|---|
| Drill target generation: Soil geochemical survey, rock chip, mapping, geophysics | 14km Brownfields Exploration Target | 51km Exploration target not yet defined |
| To be expanded as current programs completed. Significant land package to exploit through considered, systematic exploration | Total strike of Ca | 65km be Ray Shear Zone under tenure |



APPENDIX 3 Newfoundland

Large Island off the East coast of Canada

528,000 Population

Ranked 11th

on the Fraser Institute Global investment attractiveness index World Class infrastructure

Forestry, fishing

and tourism

Major industries

Roads, power and water access

Cape Ray Project – 25km from Port Aux Basques

Deep sea water port Industry – tourism Skilled work force Newfoundland Labrador Welcome



APPENDIX 4 Why does this opportunity exist?



INVESTORS

North American investors have shifted focus away from the resources sector to new growth industries (Crypto and Marijuana).



UNDER FUNDED OWNERS

Limited work completed since the 1980's due to owners generally being under funded, and focused on the development of small sections of the project.

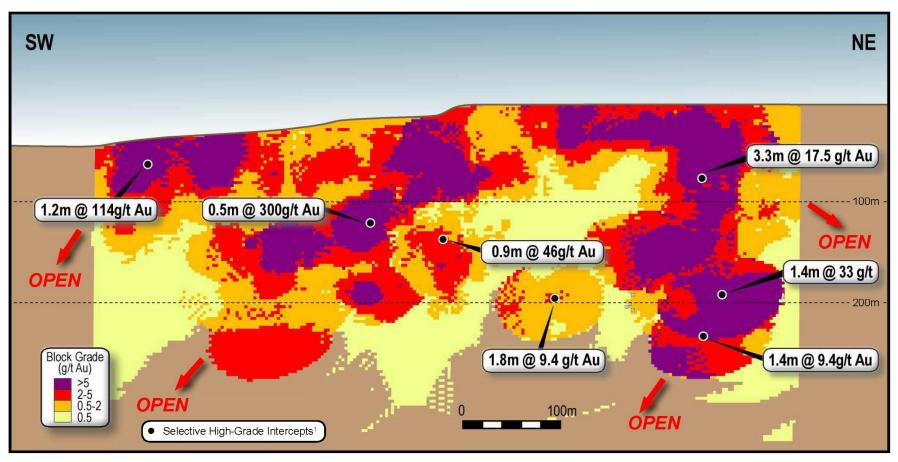


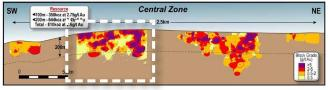
APPLICATION PROCESS

Historically it was difficult for company's to consolidated a large, continuous holding due to "archaic" application process.



APPENDIX 5 Central Zone – UG Potential with exceptional grade





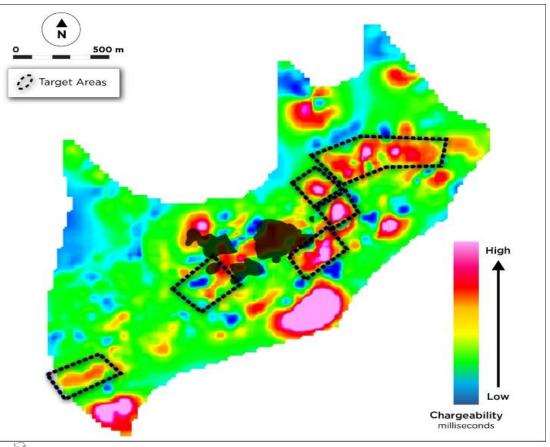
Multiple highgrade intercepts highlights underground potential

ASX announcement 5th April 2018

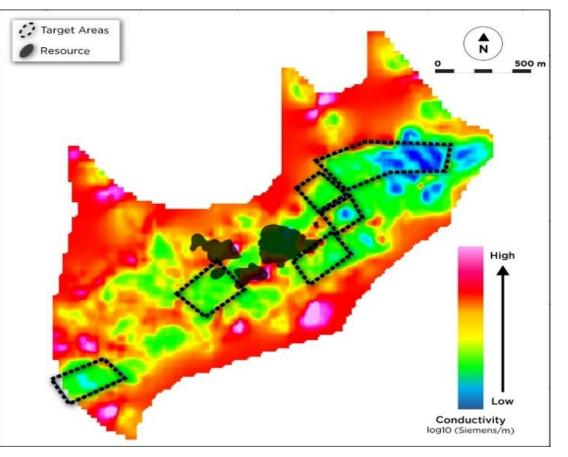


APPENDIX 6 Window Glass Hill - Geophysics

CHARGEABILITY¹ (Highs - sulphide mineralisation)

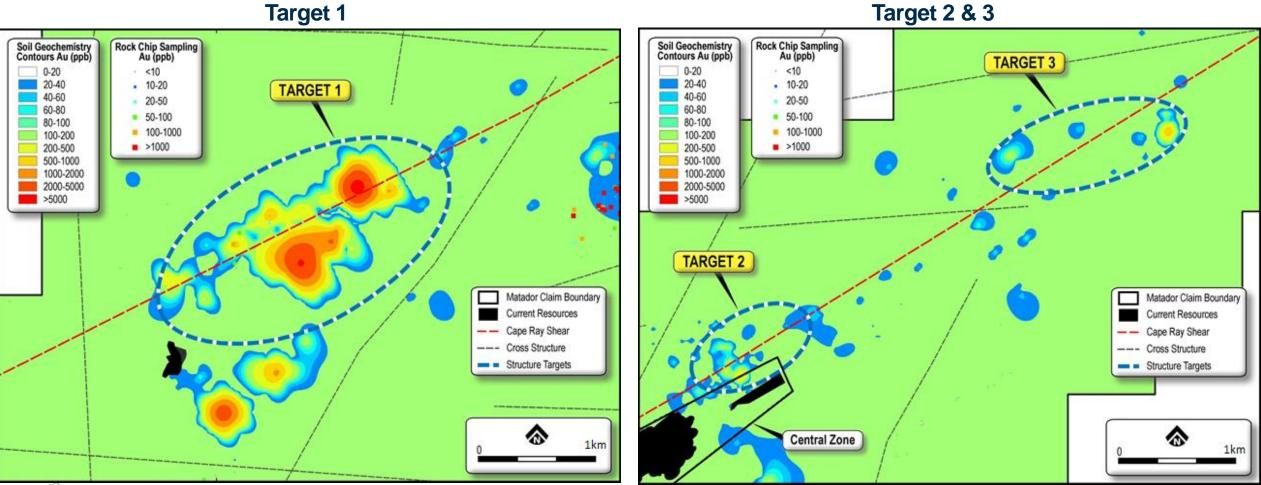


CONDUCTIVITY¹ (Lows - quartz veining and fault zones)





APPENDIX 7 Greenfield exploration – Geochem & structural geology





1 – ASX announcement 12th March 2019

MATADOR MINING LTD

ASX:MZZ matadormining.com.au

Level 1, Emerald House, 1202 Hay Street West Perth, WA 6005