

ASX : LTR | 11th May 2020

### ASX ANNOUNCEMENT



# Kathleen Valley confirmed as a world-class lithium deposit as Mineral Resource increases to 156Mt @ 1.4% Li<sub>2</sub>O

Third successive Mineral Resource upgrade provides strong foundation for updated Pre-Feasibility Study, due for completion in Q3/Q4 2020

### HIGHLIGHTS

- Measured, Indicated and Inferred Mineral Resource Estimate (MRE) for Liontown's 100%-owned Kathleen Valley Lithium-Tantalum Project in WA now stands at:
  - $\circ$  <u>156Mt @ 1.4% Li\_2O and 130ppm Ta\_2O\_5</u> (reported above a cut-off grade of 0.55% Li\_2O).
  - $\circ$  Containing 2.1Mt of Li<sub>2</sub>O or 5.3Mt of lithium carbonate equivalent (LCE) and 44Mlbs of Ta<sub>2</sub>O<sub>5</sub>.
- The updated MRE represents a 108% increase in tonnes and 119% increase in contained lithium from the July 2019 MRE of 74.9Mt @ 1.3% Li₂O and 140ppm Ta₂O₅ which underpinned the positive Pre-Feasibility Study (PFS) released in December 2019.
- It also represents a 636% increase in tonnes and contained lithium from the maiden MRE of 21.2Mt @ 1.4% Li<sub>2</sub>O and 166ppm Ta<sub>2</sub>O<sub>5</sub> released in September 2018.
- 80% of the updated Mineral Resource is classified as Measured or Indicated.
- The updated MRE will provide the foundation for an updated PFS, which will incorporate ongoing metallurgical test work results and mining studies designed to optimise and improve the planned development configuration of the Project compared with that outlined in the December 2019 PFS.
- The lithium is hosted by mineralised pegmatites that have been intersected over a strike length of 1.7km and to a vertical depth of 600m with the system remaining open towards the north-west and down-dip.
- The MRE is largely located on granted Mining Leases in an established, well-serviced mining district, close to existing transport, power and camp infrastructure.

Liontown Resources Limited (ASX: LTR – "Liontown" or "the Company") is pleased to report a substantial increase in the Mineral Resource Estimate (MRE) for its 100%-owned **Kathleen Valley** Lithium Project, located 670km north-east of Perth (*Figure 1*).

The updated MRE, which represents the third successive increase since the maiden Mineral Resource was published in September 2018, clearly establishes Kathleen Valley as one of Australia's premier lithium deposits.

The latest MRE will provide the basis for an updated PFS due for completion by year-end.



Liontown's Managing Director, Mr David Richards, said the continued growth in the Kathleen Valley resource reflected both the quality and scale of the deposit and the outstanding success of the Company's drilling programs.

"This latest resource update clearly establishes Kathleen Valley as one of the world's premier hardrock lithium deposits, with clear potential to underpin a long-life mining operation," he said.

"The potential combination of open pit and underground mining to unlock the full value of the resource will be evaluated as part of the updated PFS, which will also incorporate metallurgical test work and other technical studies designed to optimise the project development strategy."

#### **MRE Update**

The Measured, Indicated and Inferred Mineral Resource, which was prepared by independent specialist resource and mining consulting group Optiro Pty Ltd ("Optiro"), comprises **156Mt at an average grade of 1.4% Li<sub>2</sub>O and 130ppm Ta<sub>2</sub>O<sub>5</sub>** and is set out in Table 1.

Resource category	Million tonnes	Li₂O %	Ta₂O₅ ppm
Measured	20	1.3	140
Indicated	105	1.4	130
Inferred	32	1.3	110
Total	156	1.4	130

#### Table 1: Kathleen Valley Mineral Resource as at May 2020

Notes: • Reported above a Li<sub>2</sub>O cut-off grade of 0.55%.

• Tonnages and grades have been rounded to reflect the relative precision of the estimate. Inconsistencies in the totals are due to rounding.

The MRE is reported and classified in accordance with the guidelines of the 2012 Australasian Code for Reporting of Exploration Results, Mineral Resources and Ore Reserves (the JORC Code; 2012).

Liontown is investigating both open pit and underground mining methods and the Company has selected a cut-off grade of 0.55% Li<sub>2</sub>O for resource reporting, which strikes a balance between the potential open pit and underground expected cut-off grades.

The updated MRE represents an increase of 108% in tonnes and 119% in contained lithium compared with the Mineral Resource announced in July 2019 which formed the basis of a PFS that was completed in December 2019. The updated MRE comprises 2.1Mt of contained lithium oxide and 44Mlbs of contained tantalite.

Using the benchmark Lithium Carbonate Equivalent (LCE) measure, the resource contains 5.3Mt of LCE, underlining its position as one of the few undeveloped, significant lithium projects of scale (*Figure 2*) being progressed towards development in Australia.

The December 2019 PFS identified a number of opportunities to improve the financial metrics of the Project, including expanding the high-grade mineralisation that could be accessed earlier in the life of a future mining and processing operation. Consequently, further drilling designed to confirm the internal continuity of the high-grade mineralisation and test for extensions of the mineralised system was completed with the results incorporated into the latest MRE.

Given the definition of significant high-grade mineralisation (>1.5%  $Li_2O/Figure 3$ ) at depth, Liontown is investigating the possible underground extraction of portions of the resource that may enable higher grade ore to be fed to the planned processing plant – thereby potentially reducing dilution while improving recovery, product quality and operating margins.



In light of external challenges associated with the COVID-19 pandemic together with the potential improvements and enhancements to the Project, Liontown has decided to postpone the Definitive Feasibility Study (DFS) and will instead produce an upgraded PFS that incorporates the Project's updated MRE.

The upgraded PFS ( $\pm$ 25% accuracy) will provide a solid and improved basis for a DFS ( $\pm$ 15% accuracy), which is now planned to commence in 2021.

### Geology

The Kathleen Valley Lithium Project is located on the western edge of the Norseman-Wiluna Greenstone Belt within the Archaean Yilgarn Craton, approximately 400km north of Kalgoorlie. The lithium mineralisation is hosted within spodumene-bearing pegmatites, which are part of a series of LCT-type rare metal pegmatites that intrude mafic and sedimentary rocks in the region.

Twenty mineralised pegmatites have been modelled at the Kathleen Valley Project hosted by two, outcropping, NW/SE trending pegmatite swarms (*Figure 4*) – a shallowly-dipping, north-eastern swarm (Kathleen's Corner), which contains approximately 90% of the pegmatites, and a steeper dipping south-western swarm (Mt Mann). The two swarms are interpreted to merge at depth to form a single, thick, moderately dipping mineralised body which remains open down-dip and along strike.

The majority of the lithium is contained within spodumene. Small, isolated zones of petalite mineralisation, which contain <0.5% of the resource samples, have been defined in the north-western part of the deposit.

### Mineral Resource

A number of drilling programmes have been undertaken since early 2017 and the database used to define the lithium-tantalum mineralisation at Kathleen Valley comprises 355 reverse circulation (RC) drill holes for a total of 63,068m and 90 diamond core drill holes for a total of 22,889m. The drill section spacing ranges from 30m to 100m, with drill holes spaced at 25m to 60m on section.

Statistics, including mineralised intersections, for most of the drill holes in the MRE database are provided in Liontown's ASX Announcement dated 30<sup>th</sup> March 2020, which is available on the Company's website. Statistics for eight drill holes for which assays were received after this date are listed in Appendix 2.

The resource model for the Kathleen Valley deposit was constructed using a parent block size of 10mE by 10mN on 3m benches, and the parent blocks were allowed to sub-cell down to 2.5mE by 2.5mN by 0.5mRL to more accurately represent the geometry and volumes of the mineralised pegmatites.

Lithium oxide (Li<sub>2</sub>O) % and tantalum pentoxide (Ta<sub>2</sub>O<sub>5</sub>) ppm block grades were estimated using ordinary kriging techniques, with an appropriate top-cut applied to the Ta<sub>2</sub>O<sub>5</sub> data. Bulk densities were measured from NQ, HQ and PQ diamond core with 2.71t/m<sup>3</sup> applied to the pegmatite within the oxidised and weathered horizons, 2.74t/m<sup>3</sup> to the fresh pegmatite with spodumene mineralisation and 2.51t/m<sup>3</sup> to the fresh pegmatite with petalite mineralisation.

The Mineral Resource has been classified on the basis of confidence in geological and grade continuity and taking into account the quality of the sampling and assay data, data density and confidence in the estimation of  $Li_2O$  and  $Ta_2O_5$  content (from the kriging metrics).

Liontown is investigating both open pit and underground mining methods. The Company has selected a cut-off grade of 0.55%  $Li_2O$  for resource reporting, which strikes a balance between the potential open pit and underground expected cut-off grades. This cut-off grade is commensurate



with cut-off grades applied for the reporting of lithium Mineral Resources hosted in spodumene-rich pegmatites elsewhere in Australia.

The deposit is located in a well-established mining region and in close proximity to existing transport, power and camp infrastructure. It is considered that the classified portion of the deposit has reasonable prospects for eventual economic extraction.

The Mineral Resource has been reported above a range of Li<sub>2</sub>O cut-off grades in *Table 2*.

Cut-off Li <sub>2</sub> O%	Million tonnes	Li <sub>2</sub> O %	Ta₂O₅ ppm
0.4	158	1.34	128
0.55	156	1.35	128
0.6	155	1.35	128
0.8	148	1.39	129
1.0	130	1.45	131
1.2	100	1.56	132
1.4	64	1.70	131

#### Table 2: Mineral Resource reported by Li<sub>2</sub>O % cut-off grades

### Summary of JORC 2012 Table 1

A summary of JORC Table 1 (included as Appendix 3) is provided below for compliance with the Mineral Resource and in-line with requirements of ASX listing rule 5.8.1.

#### Geology and Mineralisation Interpretation

Twenty mineralised pegmatites were modelled at the Kathleen Valley Project.

At Mt Mann, two steeply-dipping (-70° west) pegmatites have been drilled over a strike length of 1,200m and to a vertical depth of 300 - 400m. The two pegmatites are up to 35 m thick and have average thicknesses of 9m and 11m.

At Kathleen's Corner, 18 sub-horizontal pegmatites have been drilled over an area of 1,800m by 1,300m. These pegmatites outcrop in the northeast, are up to 40m thick with an average thickness of 8m and extend down-dip for 850m to 950m, where they merge with Mt Mann pegmatites 300m to 400m below surface to form a single, thick (35 m to 75 m) mineralised body that extends for another 600 – 700m down dip.

Mineralisation interpretation was based on geological logging (identification of pegmatite with spodumene) and assay data (>0.4% Li<sub>2</sub>O).

#### Drilling Techniques

Drill holes within the resource model were reverse circulation (RC) drill holes drilled with a 5.5" diameter face sampling hammer and NQ2/HQ/PQ, standard tube, diamond core holes.

#### Sampling Techniques

RC samples were collected by the metre from the cyclone as two 1m split samples in calico bags and a bulk sample in plastic mining bags.

Diamond core samples have been typically collected in intervals of 1m where possible, otherwise as intervals as close as possible to 1m based on geological boundaries.

#### Sampling Analyses

All samples were analysed for rare metals including Li and Ta by standard industry techniques at the Nagrom and ALS laboratories in Perth, WA.



#### Mineral Resource Classification

The Mineral Resource has been classified on the basis of confidence in geological and grade continuity and taking into account the quality of the sampling and assay data, data density and confidence in the estimation of  $Li_2O$  and  $Ta_2O_5$  content (from the kriging metrics).

In general, the pegmatites where drill spacing is up to 50m by 50m have high confidence in the geological interpretation and, having higher estimation quality, were classified as Measured.

Areas where the drill spacing is up to 60m by 100m that have good confidence in the geological interpretation and where the majority of block grades were estimated within the first search (but where the estimation quality is lower than the Measured areas) were classified as Indicated.

Areas where the drill spacing is up to 60m by 100m, that have good confidence in the geological interpretation and where the majority of block grades were estimated in the second and third search passes or in areas of grade extrapolation have been classified as Inferred.

#### Estimation Methodology

Block grades for  $Li_2O\%$  and  $Ta_2O_5$  ppm were estimated using ordinary kriging (OK) with an appropriate top-cut applied to  $Ta_2O_5$ . Variogram analyses were undertaken to determine the grade continuity and the kriging estimation parameters used for the OK.

#### Cut-off Grade

Liontown has selected a cut-off grade of 0.55%  $Li_2O$  for resource reporting, which reflects a balance between the potential open pit and underground resources and their expected different cut-off grades. This cut-off grade is commensurate with cut-off grades applied for the reporting of lithium Mineral Resources hosted in spodumene-rich pegmatites elsewhere in Australia.

#### Mining Factors

The mineralisation at Kathleen Valley is hosted by multiple, outcropping pegmatites which are initially largely shallowly dipping before steepening at depth where they merge to form a single thick coherent body. The deposit, which is in a well-established mining region and close to existing transport, energy and camp infrastructure, appears suitable for open pit and underground mining.

Subsequent to the completion of the December 2019 PFS, a high level review of the future development methodology for the Kathleen Valley deposit was instigated with the primary goal being to identify lower unit costs that would enhance overall project economics.

The review is ongoing; however, initial results indicate that access to higher grade zones via underground mining is achievable.

#### Iron Content

Liontown does not report iron in the resource estimate as it does not routinely assay all drill samples for iron due to:

- Contamination from abrasion and wear of drill bits and rods during reverse circulation drilling operations; and
- Contamination during sample preparation from abrasion and wear of crushing and milling equipment.

Analysis of barren, silica-only material inserted as part of QA/QC protocols indicates that 0.1-1.0% Fe<sub>2</sub>O<sub>3</sub> is added to the sample during sample preparation.

Mineralised pegmatite intervals from 55 diamond core holes have returned an average iron value of 0.6%. Given the contamination from the sample preparation equipment prior to assaying, this indicates that the average iron content of the mineralised pegmatite is <0.5\%.



#### Metallurgical Factors

A total of 81 composited drill core samples were collected from across the deposit for the December 2019 Pre-Feasibility Study (PFS) metallurgical test work programme. These samples include a range of grades and depths.

The metallurgical test work process consisted of three-stage comminution including high-pressure grinding rolls (HPGR), Dense Medium Separation (DMS) followed by flotation. This is a similar circuit to that used in several hard rock lithium mines currently operating in Western Australia.

The feed composite used in the PFS test work consisted of diamond drill core and was compiled based on the mine plan for the study. The feed composite was deliberately diluted with 10% iron-rich gabbro which hosts the mineralised pegmatites.

The PFS test work did not include any iron removal ahead of DMS separation and only low intensity magnetic separation for iron removal ahead of flotation. A combined spodumene concentrate with a grade of 6.1% Li<sub>2</sub>O containing 1.42% Fe<sub>2</sub>O<sub>3</sub> was produced from the PFS composite sample, which is within Liontown's understanding of chemical grade product requirements and supports the ability to produce saleable concentrate from the Kathleen Valley resource.

This announcement has been authorised for release by the Board.

Durch Hickord

DAVID RICHARDS Managing Director

For More Information:

David Richards Managing Director T: +61 8 9322 7431 Investor Relations:

Nicholas Read Read Corporate T: +61 8 9388 1474

#### **Competent Person Statement**

The information in this report which relates to Mineral Resources for the Kathleen Valley deposit is based upon and fairly represents information compiled by Mrs Christine Standing who is a Member of the Australian Institute of Geoscientists and a Member of the Australasian Institute of Mining and Metallurgy. Mrs Standing is an employee of Optiro Pty Ltd and has sufficient experience relevant to the style of mineralisation, the type of deposit under consideration and to the activity undertaken to qualify as a Competent Person as defined in the 2012 edition of the 'Australasian Code for Reporting of Exploration Results, Mineral Resources and Ore Reserves'. Mrs Standing consents to the inclusion in the report of a summary based upon her information in the form and context in which it appears.

The Information in this report that relates to Ore Reserves and Pre-Feasibility Study (PFS) for the Kathleen Valley Project is extracted from the ASX announcements "Kathleen Valley Pre-Feasibility Study confirms potential for robust new long-life open pit lithium mine in WA" released on 2<sup>nd</sup> December 2019 which is available on www.ltresources.com.au.

The Information in this report that relates to Exploration Results is based on and fairly represents information and supporting documentation prepared by Mr David Richards, who is a Competent Person and a member of the Australasian Institute of Geoscientists (AIG). Mr Richards is a full-time employee of the company. Mr Richards has sufficient experience that is relevant to the style of mineralisation and type of deposit under consideration and to the activities being undertaken to qualify as a Competent Person as defined in the 2012 Edition of the 'Australasian Code for Reporting of Exploration Results, Mineral Resources and Ore Reserves'. Mr Richards consents to the inclusion in the report of the matters based on his information in the form and context in which it appears.



#### **Forward Looking Statement**

This announcement contains forward-looking statements which involve a number of risks and uncertainties. These forward looking statements are expressed in good faith and believed to have a reasonable basis. These statements reflect current expectations, intentions or strategies regarding the future and assumptions based on currently available information. Should one or more of the risks or uncertainties materialise, or should underlying assumptions prove incorrect, actual results may vary from the expectations, intentions and strategies described in this announcement. No obligation is assumed to update forward looking statements if these beliefs, opinions and estimates should change or to reflect other future developments.

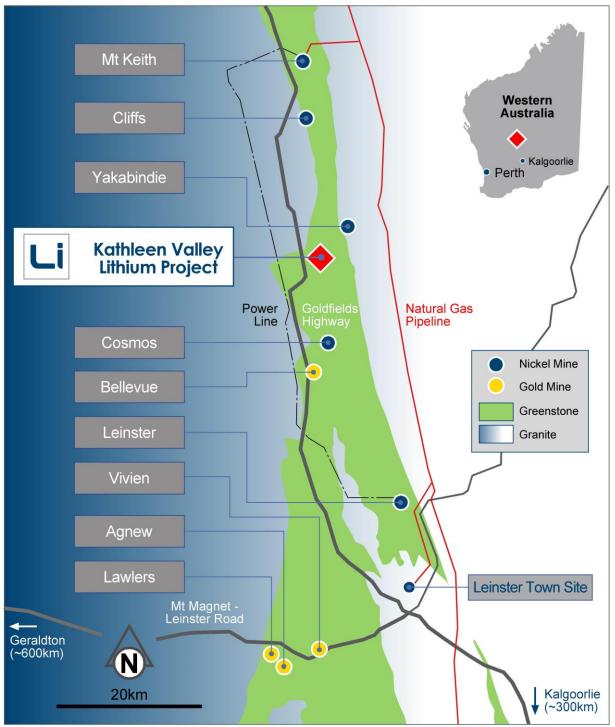


Figure 1: Kathleen Valley – Location, infrastructure, mining operations and regional geology.



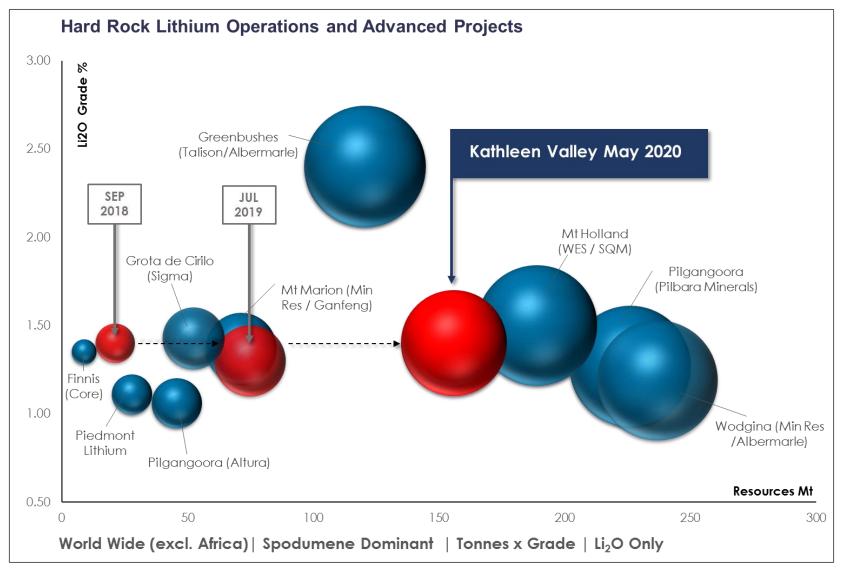


Figure 2: Kathleen Valley – Comparison with other significant lithium deposits (see Appendix 1 for peer comparison information)



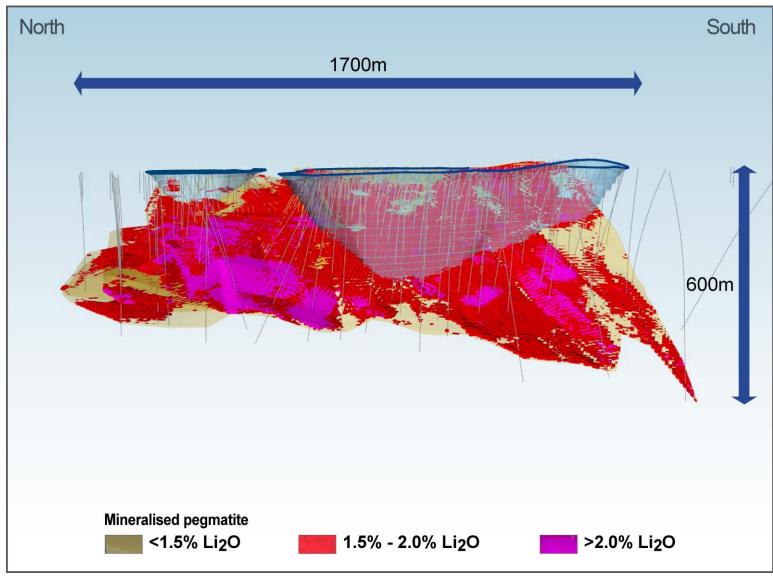


Figure 3: Kathleen Valley – Block model (looking east).



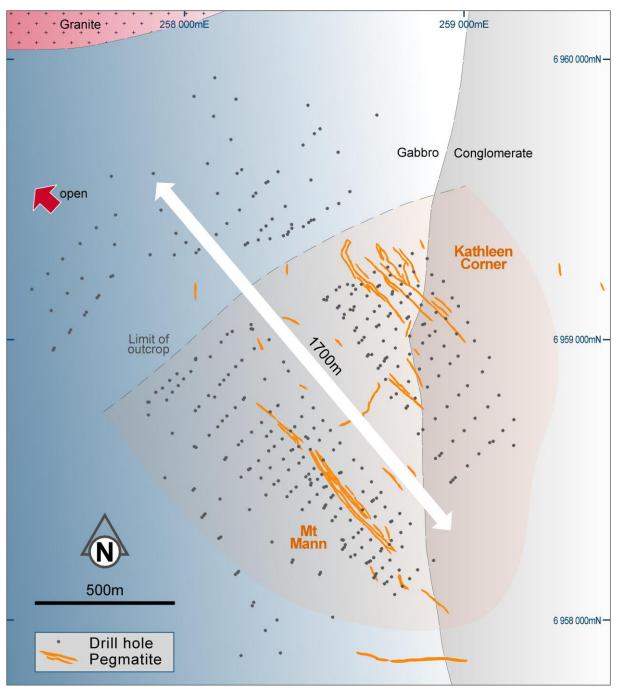


Figure 4: Kathleen Valley – Drill hole and geology plan



#### Appendix 1: Peer Comparison Information – Mineral Resource Estimates

Company	Project	Stage	Measured Mt	Indicated Mt	Inferred Mt	Global MRE Mt	MRE Grade	Information Source
Liontown Resources	Kathleen Valley	Development	20	105	32	156	1.35	ASX Announcement, 11 May 2020: https://www.ltresources.com.au
Pilbara Minerals	Pilgangoora	Operating	22.8	112.8	90.4	226	1.27	ASX Announcement, 17 Sept 2018: http://www.pilbaraminerals.com.au/site/PDF/2235_0/PilgangooraR eserveandResourceUpgrade
Wesfarmers / SQM	Mt Holland	Development	66	106	17	189	1.50	ASX Announcement, 19 March 2018: https://wcsecure.weblink.com.au/pdf/KDR/01963105.pdf
Talison / Albermarle	Greenbushes	Operating	0.6	117.9	2.1	120.6	2.40	Talison Lithium 1st Quarter FY 2013 Results: https://www.sedar.com/CheckCode.do
Piedmont Lithium	Piedmont	Development	0	13.9	14	27.9	1.11	ASX Announcement, 25 June 2019: https://d1io3yog0oux5.cloudfront.net/_aee37ed4f1b7c04614dea0 a7b549e5c2/piedmontlithium/db/336/2543/pdf/190625+- +Resource+Update_Final.pdf
Sigma Lithium	Grota de Cirilo	Development	26.3	19.4	6.6	52.4	1.43	Investor Presentation, January 2020: <u>http://www.sigmalithiumresources.com/wp-</u> <u>content/uploads/2020.01.14-Sigma-Marketing-Presentation.pdf</u>
Mineral Resources / Jiangxi Ganfeng	Mt Marion	Operating	0	22.7	48.7	71.3	1.37	ASX Announcement, 28th October: https://www.neometals.com.au/reports/2018-10-31-1697- <u>MINMtMario.pdf</u>
Altura Mining	Pilgangoora	Operating	7.4	34.2	4.1	45.7	1.06	ASX Announcement, 9 October 2019: https://alturamining.com/wp-content/uploads/2019/10/1982592.pdf
Core Lithium	Finnis	Development	1.1	1.9	5.9	8.9	1.35	Investor Presentation, November 2019 – https://wcsecure.weblink.com.au/pdf/CXO/02178950.pdf
Mineral Resources / Albermarle	Wodgina	Care & Maintenance	0	177	59.9	236.9	1.19	ASX Announcement, 23 October 2018 (only pegmatite resource used) - <u>http://clients3.weblink.com.au/pdf/MIN/02037855.pdf</u>

Note: Any arithmetic inconsistencies are due to rounding.



### Appendix 2: Statistics for drill holes not reported in ASX release dated 30th March 2020

Hole_ID	East	North	RL	Dip	Azimuth	Depth (m)	Signifi	cant Li2O	(>0.4%) and <sup>-</sup>	Ta2O5 (>50	ppm) results
Tiole_ID	Last	North		Dib	Azimutii	Deptil (III)	From(m)	To(m)	Interval(m)	Li2O (%)	Ta2O5 (ppm)
							138	160	22	1.4	97
							incl. 8	8m @ 1.9%	Li2O and 83p	opm Ta2O5	from 142m
							and 3	n @ 1.7%	Li2O and 144	ppm Ta2O5	5 from 154m
							192	196	4	1.5	44
							incl. 2	2m @ 1.8%	Li2O and 24p	opm Ta2O5	from 194m
							198	199	1	1	92
							230	236	6	1.8	312
KVRC0300	257974	6958882	506	-73	317	350	incl. 3	m @ 2.9%	Li2O and 296	ppm Ta2O	5 from 231m
							240	243	3	0.9	155
							255	268	13	1.1	128
							incl. 1	.m @ 2.2%	Li2O and 86p	opm Ta2O5	from 256m
							and 3	n @ 2.7%	Li2O and 125	ppm Ta2O5	5 from 287m
							and 4	n @ 2.1%	Li2O and 130	ppm Ta2O5	5 from 292m
							315	317	2	0.9	149
							320	322	2	1.1	131
					145		302	305	3	0.8	80
KVRC0309	257638	6959219		-89		378	316	317	1	1.1	203
KVRCUSU9	257050	0959219	505	-09	145	570	351	356	5	1.5	103
							incl. 4	m @ 1.7%	Li2O and 114	ppm Ta2O	5 from 352m
		567 6959289 50		5 -90	54	372	286	296	10	1.4	149
			9 505				incl. 2	m @ 2.6%	Li2O and 180	ppm Ta2O	5 from 293m
KVRC0310	257567						355	365	10	1.6	114
							incl. 1	m @ 2.2%	Li2O and 110	ppm Ta2O	5 from 355m
							and 4	n @ 1.9%	Li2O and 114	ppm Ta2O5	5 from 360m
						400	227	234	7	2	19
							incl.	3m @ 3.4%	6 Li2O and 8p	pm Ta2O5	from 228m
KVRC0311	257585	6959166	505	-90	90 265		319	327	8	0.6	143
							366	376	10	1.7	98
							incl. 5	m @ 2.3%	Li2O and 105	ppm Ta2O	5 from 367m
							256	260	4	1.7	40
						394	265	273	8	1.3	49
KVRC0312	257527	6959108	505	505 -89	80		incl. 2	2m @ 2.0%	Li2O and 61p	opm Ta2O5	from 269m
							372	382	10	0.8	135
							incl. 1	m @ 1.7%	Li2O and 193	ppm Ta2O	5 from 376m
							244	245	1	1.3	116
KVRC0313	257627	6959343	506	-89	101	312	278	289	11	1.4	179
							incl. 2	m @ 2.0%	Li2O and 178		5 from 287m
							300	306	6	0.9	154
		513 6959234 505						Li2O and 227			
KVRC0314	257513		4 505	5 -90	9	400	365	373	8	1.3	84
									Li2O and 81p		
								-	Li2O and 67p	•	
KVRC0315	257456	6959178	505	-90	190	406	292	307	15	1.4	69
	1			-			incl. 3	Sm @ 3.5%	Li2O and 24p	opm Ta2O5	from 297m

True widths estimated as follows:

Holes drilled towards NE (~045) and intersecting Kathleen's Corner lodes - true widths 85-100% of downhole width Holes drilled towards NE (~045) and intersecting Mt Mann lodes - true widths 65-100% of downhole width Holes drilled towards SW (~225) and intersecting Kathleen's Corner lodes - true widths 65-75% of downhole width Holes drilled towards SW (~225) and intersecting Mt Mann lodes - true widths 30-50% of downhole width Holes drilled on NW/SE lines - true widths 60-100% of downhole widths



### Appendix 3: Kathleen Valley – JORC Code 2012 Table 1 Criteria

The table below summaries the assessment and reporting criteria used for the Kathleen Valley Lithium Project and reflects the guidelines in Table 1 of *The Australasian Code for the Reporting of Exploration Results, Mineral Resources and Ore Reserves* (the JORC Code, 2012).

Criteria	JORC Code explanation	Commentary
Sampling techniques	Nature and quality of sampling (eg cut channels, random chips, or specific specialised industry standard measurement tools appropriate to the minerals under investigation, such as down hole gamma sondes, or handheld XRF instruments, etc). These examples should not be taken as limiting the broad meaning of sampling.	<ul> <li>Sub-surface samples have been collected by reverse circulation (RC) and diamond core drilling techniques (see below).</li> <li>Drillholes are oriented perpendicular to the interpreted strike of the mineralised trend except where limited access necessitates otherwise.</li> </ul>
	<ul> <li>Include reference to measures taken to ensure sample representivity and the appropriate calibration of any measurement tools or systems used.</li> <li>Aspects of the determination of mineralisation that are Material to the Public Report.</li> <li>In cases where 'industry standard' work has been done this would be relatively simple (eg 'reverse circulation drilling was used to obtain 1 m samples from which 3 kg was pulverised to produce a 30 g charge for fire assay'). In other cases more explanation may be required, such as where there is coarse gold that has inherent sampling problems. Unusual commodities or mineralisation types (eg submarine nodules) may warrant disclosure of detailed information.</li> </ul>	<ul> <li>RC samples are collected by the metre from the drill rig cyclone as two 1 m cone split samples in calico bags and a bulk sample in plastic mining bags.</li> <li>The 1 m samples from the cyclone are retained for check analysis. Only samples of pegmatite and adjacent wall rock (~4 m) are collected for assay.</li> <li>Diamond core has been sampled in intervals of ~1 m (up to 2.0 m within the main project area) where possible, otherwise intervals less than 1 m have been selected based on geological boundaries. Geological boundaries have not been crossed by sample intervals.</li> </ul>
Drilling techniques	Drill type (eg core, reverse circulation, open-hole hammer, rotary air blast, auger, Bangka, sonic, etc) and details (eg core diameter, triple or standard tube, depth of diamond tails, face-sampling bit or other type, whether core is oriented and if so, by what method, etc).	<ul> <li>Drilling techniques used at Kathleen Valley comprise:         <ul> <li>Reverse Circulation (RC/5.5") with a face sampling hammer</li> <li>NQ2, HQ and PQ Diamond Core, standard tube to a depth of ~650 m.</li> <li>Diamond core holes drilled directly from surface or from bottom of RC pre-collars. Core orientation was provided by an ACT REFLEX (ACT II RD) tool.</li> </ul> </li> </ul>
Drill sample recovery	Method of recording and assessing core and chip sample recoveries and results assessed.	<ul> <li>Sample recoveries are estimated for RC by correlating sample heights in the plastic bag to estimate a recovery for each metre.</li> <li>For diamond core the recovery is measured and recorded for every metre.</li> </ul>
	Measures taken to maximise sample recovery and ensure representative nature of the samples.	<ul> <li>RC drill collars are sealed to prevent sample loss and holes are normally drilled dry to prevent poor recoveries and contamination caused by water ingress. Wet intervals are noted in case of unusual results.</li> <li>For diamond core loss, core blocks have been inserted in sections where core loss has occurred. This has then been written on the block and recorded during the logging process and with detailed photography of dry and wet core.</li> </ul>
	Whether a relationship exists between sample recovery and grade and whether sample bias may have occurred due to preferential loss/gain of fine/coarse material.	<ul> <li>It has been demonstrated that no relationship exists between sample recovery and grade. No grade bias was observed with sample size variation.</li> </ul>

Section 1 Sampling Techniques and Data



Criteria	JORC Code explanation	Commentary
Logging	Whether core and chip samples have been geologically and geotechnically logged to a level of detail to support appropriate Mineral Resource estimation, mining studies and metallurgical studies.	<ul> <li>All RC drillholes are logged on 1 m intervals and the following observations recorded:         <ul> <li>Recovery, quality (i.e. degree of contamination), wet/dry, hardness, colour, grainsize, texture, mineralogy, lithology, structure type and intensity, pegmatite and vein type and %, lithium mineralogy and %, alteration assemblage, UV fluorescence.</li> </ul> </li> <li>Diamond core is logged in its entirety as per detailed geological description listed above. Geotechnical logging has been completed for the entire hole.</li> </ul>
	Whether logging is qualitative or quantitative in nature. Core (or costean, channel, etc) photography.	<ul> <li>Logging is quantitative, based on visual field estimates.</li> <li>Diamond core is photographed post metre marking, for the entire length of the hole, two trays at a time, wet and dry.</li> </ul>
	The total length and percentage of the relevant intersections logged.	Drillholes are logged in their entirety.
Sub-sampling techniques and sample preparation	If core, whether cut or sawn and whether quarter, half or all core taken.	<ul> <li>The core has been cut in half and then quartered for sample purposes. Half core used for metallurgical studies with the remaining quarter stored as a library sample.</li> <li>Density measurements have been taken on all quarter core samples using the Archimedes method.</li> </ul>
	If non-core, whether riffled, tube sampled, rotary split, etc and whether sampled wet or dry.	RC samples are collected as rotary split samples.     Samples are typically dry.
	For all sample types, the nature, quality and appropriateness of the sample preparation technique.	<ul> <li>Sample preparation follows industry best practice standards and is conducted by internationally recognised laboratories; i.e.</li> <li>Oven drying, jaw crushing and pulverising so that 80% passes -75 microns.</li> </ul>
	Quality control procedures adopted for all sub- sampling stages to maximise representivity of samples.	<ul> <li>Duplicates and blanks submitted approximately every 1 in 20 samples.</li> <li>Standards are submitted every 20 samples or at least once per hole.</li> <li>Cross laboratory checks and blind checks have been used at a rate of 5%.</li> </ul>
	Measures taken to ensure that the sampling is representative of the in situ material collected, including for instance results for field duplicate/second-half sampling.	<ul> <li>Measures taken include:         <ul> <li>regular cleaning of cyclones and sampling equipment to prevent contamination</li> <li>industry standard insertion of standards, blanks and duplicate samples.</li> </ul> </li> <li>Analysis of duplicates (field, laboratory and umpire) was completed and no issues identified with sampling representatively.</li> <li>Analysis of results from blanks and standards indicates no issues with contamination (or sample mix-ups) and a high level of accuracy.</li> </ul>
	Whether sample sizes are appropriate to the grain size of the material being sampled.	Sample size is considered appropriate and is in-line with industry standards.
Quality of assay data and laboratory tests	The nature, quality and appropriateness of the assaying and laboratory procedures used and whether the technique is considered partial or total.	<ul> <li>Initial assaying (2017) completed by ALS Perth. Subsequent assaying (2018 onwards) completed by Nagrom laboratories Perth.</li> <li>Both laboratories use industry standard procedures for rare metals such as Li and Ta. Analytical techniques are total.</li> </ul>
	For geophysical tools, spectrometers, handheld XRF instruments, etc, the parameters used in determining	None used.



Criteria	JORC Code explanation	Commentary
	the analysis including instrument make and model, reading times, calibrations factors applied and their derivation, etc.	
	Nature of quality control procedures adopted (eg standards, blanks, duplicates, external laboratory checks) and whether acceptable levels of accuracy (ie lack of bias) and precision have been established.	<ul> <li>Duplicates and blanks submitted approximately every 20 samples.</li> <li>Standards are submitted every 20 samples or at least once per hole.</li> <li>Cross laboratory checks and blind checks have been used at a rate of 5%.</li> <li>Analysis of reference blanks, standards and duplicate samples show the data to be of acceptable accuracy and precision for the Mineral Resource estimation and classification applied.</li> </ul>
Verification of	The verification of significant intersections by either independent or alternative company personnel.	Internal review by alternate company personnel.
sampling and assaying	The use of twinned holes.	• 11 diamond holes have been drilled as twins or in close proximity to existing RC drillholes. Results compare well with the original RC drillholes.
	Documentation of primary data, data entry procedures, data verification, data storage (physical and electronic) protocols.	<ul> <li>Drilling and logging data are entered directly into Microsoft Excel spreadsheets onsite while drilling is ongoing. Data is then entered into Access Database and validated before being processed by industry standard software packages such as MapInfo and Micromine.</li> <li>Representative chip samples are collected for later reference.</li> </ul>
	Discuss any adjustment to assay data.	• Li% is converted to Li <sub>2</sub> O% by multiplying by 2.15, Ta ppm is converted to Ta <sub>2</sub> O <sub>5</sub> ppm by multiplying by 1.22.
Location of data points	Accuracy and quality of surveys used to locate drillholes (collar and down-hole surveys), trenches, mine workings and other locations used in Mineral Resource estimation.	<ul> <li>All drill collars and geochemical samples are initially located using a handheld GPS.</li> <li>Drill collars are subsequently surveyed accurately by a licensed surveyor using DGPS techniques. Eastings and northings are measured to within +/-2 cm while elevations are measured to within +/-10 cm.</li> <li>All RC drillholes have been surveyed by a multishot digital downhole camera provided by the drilling contractor.</li> <li>All diamond drillholes have been surveyed with a REFLEX EZI-SHOT (1001) magnetic single shot camera.</li> </ul>
	Specification of the grid system used.	GDA 94 Zone 51.
	Quality and adequacy of topographic control.	<ul> <li>GDA 94 2016 51.</li> <li>Initial collar elevations are based on regional topographic dataset.</li> <li>Drillhole collars are surveyed post drilling with DGPS (see above).</li> <li>Further topographic data (20 cm contours) has been provided for the Project by a LIDAR flown by Fugro.</li> </ul>
Data spacing and distribution	Data spacing for reporting of Exploration Results.	<ul> <li>Drillhole spacing varies due to initial drill programmes largely designed to test the down-dip potential of mineralised outcrops. The drill section spacing is 40 m to 100 m and on-section spacing is generally 30 m to 60 m.</li> </ul>
	Whether the data spacing and distribution is sufficient to establish the degree of geological and grade continuity appropriate for the Mineral Resource and Ore Reserve estimation procedure(s) and classifications applied.	• The data spacing and distribution is sufficient to establish the degree of geological and grade continuity appropriate for the Mineral Resource estimation and classification applied.

ASX: LTR



Criteria	JORC Code explanation	Commentary
	Whether sample compositing has been applied.	None undertaken.
Orientation of data in relation to	Whether the orientation of sampling achieves unbiased sampling of possible structures and the extent to which this is known, considering the deposit type.	• Drilling is typically oriented perpendicular to the interpreted strike of mineralisation.
geological structure	If the relationship between the drilling orientation and the orientation of key mineralised structures is considered to have introduced a sampling bias, this should be assessed and reported if material.	<ul> <li>Drilling orientation intersects the mineralisation at appropriate angles so as to be mostly unbiased and suitable for resource estimation of the major pegmatite bodies.</li> </ul>
Sample security	The measures taken to ensure sample security.	<ul> <li>Sample security is not considered to be a significant risk given the location of the deposit and bulk-nature of mineralisation.</li> <li>Nevertheless, the use of recognised transport providers, sample dispatch procedures directly from the field to the laboratory, and the large number of samples are considered sufficient to ensure appropriate sample security.</li> <li>Company geologist supervises all sampling and subsequent storage in field. The same geologist arranges delivery of samples to Nagrom laboratories in Perth via courier.</li> </ul>
Audits or reviews	The results of any audits or reviews of sampling techniques and data.	<ul> <li>Independent, expert competent person reviews have been completed by Ms. Wild of Wildfire Resources Pty Ltd and Mrs. Standing of Optiro Limited on the resource drilling, sampling protocols and data.</li> <li>This included a laboratory visit to Nagrom by Ms. Wild.</li> <li>Results indicate sampling and QAQC procedures are in-line with industry standards.</li> </ul>

#### Section 2 Reporting of Exploration Results

Criteria	JORC Code explanation	Commentary
Mineral tenement and land tenure status	Type, reference name/number, location and ownership including agreements or material issues with third parties such as joint ventures, partnerships, overriding royalties, native title interests, historical sites, wilderness or national park and environmental settings.	<ul> <li>The Kathleen Valley Project is located ~670 km NE of Perth and ~45 km NNW of Leinster in Western Australia. The Project comprises four granted mining leases - MLs 36/264, 265, 459, 460 and one Exploration License - E36/879.</li> <li>The mining leases (MLs) and rights to pegmatite hosted rare-metal mineralisation were acquired from Ramelius Resources Limited via a Sales Agreement completed in 2016. The MLs have been transferred to LRL (Aust) Pty Ltd, a wholly owned subsidiary of Liontown Resources Limited (Liontown).</li> <li>Ramelius acquired 100% of the Kathleen Valley Project MLs in June 2014 from Xstrata Nickel Operations Pty Ltd (Xstrata). Xstrata retains rights to any nickel discovered over the land package via an Offtake and Clawback Agreement.</li> <li>The Gold Rights were acquired from Ramelius via a Sales Agreement completed in June 2019.</li> <li>LRL (Aust) Pty Ltd has assumed the following Agreement:         <ul> <li>Bullion and Non-Bullion Royalty Agreement of a 2% Gross Production Royalty affecting M36/264-265 and 459-460.</li> <li>The EL is in the name of Liontown Resources Limited with no third-party obligations apart from statutory requirements.</li> </ul> </li> </ul>



Criteria	JORC Code explanation	Commentary
	The security of the tenure held at the time of reporting along with any known impediments to	<ul> <li>The tenements are covered by the Tjiwarl Determined Native Title Claim (WC11/7). Liontown has signed a number of agreements with the Tjiwarl which provide protocols for field activities by the Company.</li> <li>LRL (Aust) Pty Ltd has received Section 18 consent to drill on certain areas within M36/459, M36/460 and E36/879.</li> <li>All tenements are in good standing.</li> </ul>
	obtaining a licence to operate in the area.	
Exploration done by other parties	Acknowledgment and appraisal of exploration by other parties.	<ul> <li>Multiple phases of exploration have previously been completed for gold and nickel. This has not been reviewed in detail due to Liontown's focus on rare metal pegmatites.</li> </ul>
		<ul> <li>There has been limited sporadic prospecting for Li, Ta and Sn, principally by Jubilee Mines (subsequently taken over by Xstrata). Work comprised geological mapping, broad spaced soil sample lines and rock chip sampling of the pegmatites. Details of the methods and procedures used have not been documented.</li> <li>There has been no previous drill testing of the Li and Ta prospective pegmatites prior to Liontown acquiring the Project.</li> </ul>
Geology	Deposit type, geological setting and style of mineralisation.	<ul> <li>The Project is located on the western edge of the Norseman- Wiluna Belt within the Archaean Yilgarn Craton.</li> <li>The Kathleen Valley Project contains a series of quartz-feldspar-muscovite-spodumene pegmatites hosted in mafic rocks related to the Kathleen Valley Gabbro or the Mt Goode Basalts.</li> <li>The pegmatites are LCT type lithium bearing- pegmatites.</li> </ul>
Drillhole Information	<ul> <li>A summary of all information material to the understanding of the exploration results including a tabulation of the following information for all Material drillholes:</li> <li>easting and northing of the drillhole collar</li> <li>elevation or RL (elevation above sea level in metres) of the drillhole collar</li> <li>dip and azimuth of the hole</li> <li>down hole length and interception depth</li> <li>hole length.</li> </ul>	See appendix 2 in accompanying report
Data aggregation methods	In reporting Exploration Results, weighting averaging techniques, maximum and/or minimum grade truncations (e.g. cutting of high grades) and cut-off grades are usually Material and should be stated.	<ul> <li>Li<sub>2</sub>O intercepts calculated using 0.4% cut off with a maximum 2m internal dilution typically applied except where drill hole logging (e.g. continuous pegmatite) and assays indicate wider dilution is warranted as overall grade is high enough to allow mining to take entire geological unit.</li> <li>Higher grade intervals calculated using 1.5% Li<sub>2</sub>O cut off. No upper cuts applied.</li> <li>Ta<sub>2</sub>O<sub>5</sub> values only quoted when lithium intersections reported.</li> <li>Metal equivalents have not been used.</li> </ul>
Relationship between mineralisation widths and	If the geometry of the mineralisation with respect to the drillhole angle is known, its nature should be reported. If it is not known and only the down hole lengths are reported, there should be a clear statement to this effect (e.g. 'down hole length, true width not known').	<ul> <li>Drillholes intersected mineralisation at near perpendicular to the dip orientation of the host lithologies and mineralisation.</li> <li>Estimates of true widths provided at end of Appendices attached to ASX announcements</li> </ul>



Criteria	JORC Code explanation	Commentary
intercept lengths		which list drill hole statistics •
Diagrams	Appropriate maps and sections (with scales) and tabulations of intercepts should be included for any significant discovery being reported These should include, but not be limited to a plan view of drillhole collar locations and appropriate sectional views.	Relevant diagrams have been included within the announcement.
Balanced reporting	Where comprehensive reporting of all Exploration Results is not practicable, representative reporting of both low and high grades and/or widths should be practiced to avoid misleading reporting of Exploration Results.	All recent exploration results reported and tabulated.
Other substantive exploration data	Other exploration data, if meaningful and material, should be reported including (but not limited to): geological observations; geophysical survey results; geochemical survey results; bulk samples – size and method of treatment; metallurgical test results; bulk density, groundwater, geotechnical and rock characteristics; potential deleterious or contaminating substances.	Where relevant, this information has been included or referred to elsewhere in this Table.
Further work	The nature and scale of planned further work (e.g. tests for lateral extensions or depth extensions or large-scale step-out drilling).	<ul> <li>Option studies (including detailed mining studies) to define parameters for an updated Pre- Feasibility Study (PFS).</li> <li>Optimisation of the overall flowsheet, detailed test work to check the variability across the deposit and development of a flow sheet for tantalum recovery.</li> </ul>

Criteria	JORC Code explanation	Commentary
Database integrity	Measures taken to ensure that data has not been corrupted by, for example, transcription or keying errors, between its initial collection and its use for Mineral Resource estimation purposes.	<ul> <li>Drillhole data was extracted directly from the Company's drillhole database, which includes internal data validation protocols.</li> <li>Data was further validated by Optiro upon receipt, and prior to use in the estimation.</li> </ul>
	Data validation procedures used.	• Validation of the data was confirmed using mining software (Datamine) validation protocols, and visually in plan and section views.
Site visits	Comment on any site visits undertaken by the Competent Persons and the outcome of those visits.	<ul> <li>Liontown personnel Mr. Richards and Mr. Day have visited the site on numerous occasions to supervise the drilling programmes.</li> <li>Ms. Wild (Principal Geologist and Director of Wildfire Resources Pty Ltd) and Mrs. Standing (Optiro Pty Ltd) have visited the site on separate occasions during resource definition drilling programmes to review sampling procedures.</li> <li>Ms. Wild reported that, in general, site practices were quite good, core quality was excellent and RC sample quality was moderate.</li> <li>Mrs. Standing has confirmed site practices are appropriate and satisfactory for the preparation of a Mineral Resource Estimate.</li> </ul>
Geological interpretation	Confidence in (or conversely, the uncertainty of the geological interpretation of the mineral deposit.	• The confidence in the geological interpretation is reflected by the assigned resource classification.
	Nature of the data used and of any assumptions made.	<ul> <li>Both assay and geological data were used for the mineralisation interpretation.</li> <li>The lithium mineralisation is defined by a nominal 0.4% Li<sub>2</sub>O cut-off grade.</li> <li>Continuity between drillholes and sections is good.</li> </ul>



Criteria	JORC Code explanation	Commentary
	The effect, if any, of alternative interpretations on Mineral Resource estimation.	<ul> <li>No alternative interpretations were considered.</li> <li>Any alternative interpretations are unlikely to significantly affect the Mineral Resource estimate.</li> </ul>
	The use of geology in guiding and controlling Mineral Resource estimation.	• Geological logging (including spodumene crystal orientation from the diamond core) has been used for interpretation of the pegmatites.
	The factors affecting continuity both of grade and geology.	<ul> <li>The mineralisation is contained within pegmatite veins that are readily distinguished from the surrounding rocks.</li> <li>Sectional interpretation and wireframing indicates good continuity of the interpreted pegmatite veins both on-section and between sections.</li> <li>The confidence in the grade and geological continuity is reflected by the assigned resource</li> </ul>
Dimensions	The extent and variability of the Mineral Resource expressed as length (along strike or otherwise), plan width, and depth below surface to the upper and lower limits of the Mineral Resource.	<ul> <li>classification.</li> <li>Twenty lithium mineralised pegmatites have been identified at the Kathleen Valley Project which extend from surface to a depth of 640 m.</li> <li>At Mt Mann, two steeply-dipping (-70° west) pegmatites have been drilled over a strike length of 1,200 m and to a vertical depth of around 300m to 400 m. The two pegmatites are up to 35 m thick and have average thicknesses of 9 m and 11 m.</li> <li>At Kathleen's Corner, 18 sub-horizontal pegmatites have been drilled over an area of 1,800 m by 1,300 m. These pegmatites outcrop in the northeast and are up to 40 m thick with an average thickness of 8 m. The pegmatites at approximately 300 m to 400 m below surface to form a single, thick (35 m to 75 m) mineralised body that extends for a further 600 m to 700 m down-dip.</li> </ul>
Estimation and modelling techniques	The nature and appropriateness of the estimation technique(s) applied and key assumptions, including treatment of extreme grade values, domaining, interpolation parameters and maximum distance of extrapolation from data points. If a computer assisted estimation method was chosen include a description of computer software and parameters used.	<ul> <li>Data analysis and estimation was undertaken using Snowden Supervisor and Datamine software.</li> <li>Lithium oxide (Li<sub>2</sub>O) % and tantalum pentoxide (Ta<sub>2</sub>O<sub>5</sub>) ppm block grades were estimated using ordinary kriging (OK). Optiro considers OK to be an appropriate estimation technique for this type of mineralisation.</li> <li>Caesium (Cs), potassium (K), niobium (Nb), rubidium (Rb), phosphorus (P) and tin (Sn) block grades were estimated using ordinary kriging (OK). These additional variables were included for analysis of the mineralisation and fractionation trends of the pegmatite, from the K/Cs, K/Rb and Nb/Ta ratios.</li> <li>The nominal spacing of the drillholes is 50 m by 50 m. The along section spacing ranges from 30 m to 100 m and on-section spacing ranges from generally 30 m to 60 m.</li> <li>Almost 90% of the assay data for within the lithium mineralised pegmatites is from samples of 1 m intervals, 1.5% is from sample of &gt;1 m (to a maximum of 2 m) and almost 9% is from intervals of less than 1 m. The data was composited to 1 m downhole intervals for analysis and grade estimation.</li> </ul>



Criteria	JORC Code explanation	Commentary
		<ul> <li>Variogram analysis was undertaken to determine the kriging estimation parameters used for OK estimation of Li<sub>2</sub>O and Ta<sub>2</sub>O<sub>5</sub>.</li> <li>Li<sub>2</sub>O mineralisation continuity was interpreted from variogram analyses to have an along strike range of 145 m to 230 m and a down-dip (or across strike) range of 110 m to 230 m.</li> <li>Ta<sub>2</sub>O<sub>5</sub> mineralisation continuity was interpreted from variogram analyses to have an along strike range of 58 m to 150 m and a down-dip (or across strike) range of 47 m to 170 m.</li> <li>A maximum extrapolation distance of 50 m was applied along strike and down dip extrapolation was generally 30 m.</li> <li>Kriging neighbourhood analysis was performed in order to determine the block size, sample numbers and discretisation levels.</li> <li>Three estimation passes were used for Li<sub>2</sub>O and Ta<sub>2</sub>O<sub>5</sub>; the first search was based upon the variogram ranges; the second search was two times the initial search and the third search was up to four times the second search and the second and third searches had reduced sample numbers required for estimation.</li> <li>Within the lithium mineralised pegmatites Almost 84% of the total Li<sub>2</sub>O block grades were estimated in the first search pass, 14% within the second search pass.</li> <li>The estimated block model grades were visually validated against the input drillhole data and comparisons were carried out against the declustered drillhole data and by northing, easting</li> </ul>
	Description of how the geological interpretation was used to control the resource estimates.	<ul> <li>and elevation slice.</li> <li>Geological interpretations were completed on sections which were wireframed to create a 3D</li> </ul>
		<ul> <li>interpretation of the mineralised pegmatites.</li> <li>The interpretation of mineralisation was based on geological logging and Li<sub>2</sub>O content. A nominal grade of 0.4% Li<sub>2</sub>O was used to define the mineralisation within the interpreted pegmatites.</li> <li>The mineralised domain is considered geologically robust in the context of the resource classification applied to the estimate.</li> </ul>
	Discussion of basis for using or not using grade cutting or capping.	<ul> <li>Li<sub>2</sub>O and Ta<sub>2</sub>O<sub>5</sub> have low coefficients of variation (CV). Some higher-grade outliers were noted and the Ta<sub>2</sub>O<sub>5</sub> grades were capped (top-cut).</li> <li>Cs, K, Rb, P and Sn have low coefficients of variation and Nb has a moderate coefficient of variation (1.4). A small number of high-grade outliers are present in the Cs, Nb, Rb, P and Sn data and grades were capped.</li> <li>The top-cut level was determined using a combination of top-cut analysis tools, including grade histograms, log probability plots and the CV.</li> </ul>
	The availability of check estimates, previous estimates and/or mine production records and	The Mineral Resource was first estimated for the



Criteria	JORC Code explanation	Commentary
	whether the Mineral Resource estimate takes appropriate account of such data.	<ul> <li>Kathleen's Valley Lithium Project in August 2018. The Mineral Resource, comprising 21 Mt at an average grade of 1.4% Li<sub>2</sub>O and 170 ppm Ta<sub>2</sub>O<sub>5</sub>, was reported above a cut-off grade of 0.5% Li<sub>2</sub>O</li> <li>Additional drilling was undertaken during 2019 and the resource was updated in July 2019. The July 2019 Mineral Resource, comprising 74.9 Mt at an average grade of 1.3% Li<sub>2</sub>O and 140 ppm Ta<sub>2</sub>O<sub>5</sub>, was reported above a Li<sub>2</sub>O cut-off grade of 0.5% for open pit potential (above 200 mRL) and 0.7% for underground potential (below 200 mRL).</li> <li>Additional drilling was undertaken in 2019 and 2020 and the resource was updated in February 2020. The February 2020 Mineral Resource, comprising 139 Mt at an average grade of 1.33% Li<sub>2</sub>O and 140 ppm Ta<sub>2</sub>O<sub>5</sub>, was reported above a cut-off grade of 0.55% li<sub>2</sub>O.</li> <li>Since the February 2020 Mineral Resource was estimated data from an additional 16 RC holes (for a total of 6,616 m) and 28 DD holes (for a total of 9,682 m) have been incorporated into the resource database.</li> <li>The resource tonnage has increased from 139 Mt in February 2020 to 156 Mt in May 2020, while the average grade has increased from 1.33% Li<sub>2</sub>O to 1.35% Li<sub>2</sub>O. The Ta<sub>2</sub>O<sub>5</sub> grade has decreased from 140 ppm to 130 ppm.</li> </ul>
	The assumptions made regarding recovery of by- products.	<ul> <li>No production has occurred.</li> <li>No assumptions have been applied for the recovery of by-products.</li> <li>Metallurgical test work is ongoing to determine the recoveries that could be expected.</li> </ul>
	Estimation of deleterious elements or other non- grade variables of economic significance (e.g. sulphur for acid mine drainage characterisation).	<ul> <li>Deleterious elements were not included in the Mineral Resource estimate.</li> <li>Liontown does not routinely assay drill samples for iron, the main deleterious element, due to:         <ul> <li>contamination from drill bits and rods during drilling operations; and</li> <li>contamination during sample preparation from crushing and milling equipment.</li> <li>Assaying of blank, silica only material inserted as part of QAQC protocols indicates that contamination from sample preparation adds 0.1% to 1% Fe<sub>2</sub>O<sub>3</sub> to the sample.</li> <li>Analysis of data indicates the iron content in the pegmatites averages &lt;0.5%.</li> </ul> </li> <li>Sulphur assays have been determined for more than 27,000 host rock samples – results indicate that acid mine drainage will not be a significant environmental factor.</li> </ul>
	In the case of block model interpolation, the block size in relation to the average sample spacing and the search employed.	<ul> <li>Grade estimation was into parent blocks of 10 mE by 10 mN by 3.0 mRL.</li> <li>Orelogy Consulting Pty Ltd (who are undertaking mining studies for Liontown) advised that mining is likely to be undertaken using a block size of 10 mE by 10 mN on 3 m benches</li> <li>This block dimension was confirmed by kriging neighbourhood analysis and reflects the variability of the deposit as defined by the current drill spacing and mineralisation continuity determined</li> </ul>



Criteria	JORC Code explanation	Commentary
	Any assumptions behind modelling of selective mining	<ul> <li>from variogram analysis.</li> <li>Sub-cells to a minimum dimension of 2.5 mE by 2.5 mN by 0.5 mRL were used to represent volume.</li> <li>Selective mining units were not modelled.</li> </ul>
	Any assumptions about correlation between variables.	<ul> <li>Li<sub>2</sub>O and Ta<sub>2</sub>O<sub>5</sub> are not correlated. Both Li<sub>2</sub>O and Ta<sub>2</sub>O<sub>5</sub> were estimated independently.</li> </ul>
		<ul> <li>Correlation coefficients for Cs, K, Nb, Rb, P and Sn within the pegmatites indicate that they are not correlated, except for K and Rb which have a high positive correlation (0.87). All variables were analysed and estimated independently.</li> </ul>
	The process of validation, the checking process used, the comparison of model data to drillhole data, and use of reconciliation data if available.	No production has taken place and thus no reconciliation data is available.
Moisture	Whether the tonnages are estimated on a dry basis or with natural moisture, and the method of determination of the moisture content.	Tonnages have been estimated on a dry basis.
Cut-off parameters	The basis of the adopted cut-off grade(s) or quality parameters applied.	<ul> <li>A cut-off grade of 0.55% Li<sub>2</sub>O has been selected to represent the portion of the resource that may be considered for eventual economic extraction by a combination of open pit and underground mining methods.</li> <li>This cut-off grade has been selected by Liontown</li> </ul>
		Resources in consultation with Optiro based on current experience and in-line with cut-off grades applied for reporting of Mineral Resources of lithium hosted in spodumene bearing pegmatites elsewhere in Australia.
Mining factors or assumptions	Assumptions made regarding possible mining methods, minimum mining dimensions and internal (or, if applicable, external) mining dilution. It is always necessary as part of the process of determining reasonable prospects for eventual economic extraction to consider potential mining methods, but the assumptions made regarding mining methods and parameters when estimating Mineral Resources may not always be rigorous.	<ul> <li>The mineralisation at Kathleen Valley extends from surface and would be suitable for open pit mining. High grade mineralisation is present at depth and would be suitable for underground mining.</li> <li>The Kathleen Valley Lithium Project is located in a well-established mining region in close proximity to existing transport, energy and camp infrostructure</li> </ul>
		<ul> <li>On the basis of these assumptions, it is considered that there are no mining factors which are likely to affect the assumption that the deposit has reasonable prospects for eventual economic extraction.</li> </ul>
Metallurgical factors or assumptions	The basis for assumptions or predictions regarding metallurgical amenability. It is always necessary as part of the process of determining reasonable prospects for eventual economic extraction to consider potential metallurgical methods, but the assumptions regarding metallurgical treatment processes and parameters made when reporting Mineral Resources may not always be rigorous.	<ul> <li>A Pre-feasibility level test work programme was conducted at ALS in Perth to provide sufficient test data to develop the process design criteria for the project. A total of 81 samples from across the three main areas (Mt Mann, Kathleen Corner and Kathleen Valley North) were selected for the Pre- feasibility study. A master composite was created for testing from these samples which are representative of the whole deposit and include a range of grades and depths. No variability test work has been undertaken at this time.</li> </ul>
		<ul> <li>Key aspects of the metallurgical test work included the following:         <ul> <li>head assay</li> <li>SMC testing on five comminution samples</li> <li>size by size assay</li> </ul> </li> </ul>



Criteria	JORC Code explanation	Commentary
Criteria	JORC Code explanation	<ul> <li>Crushing and wet screening at three sizes         <ul> <li>crushing and wet screening at three sizes</li> <li>heavy liquid separation (HLS) at three crush and screen sizes</li> <li>dense media separation (DMS) of a bulk sample</li> <li>bond ball work index on DMS middlings</li> <li>magnetic separation to remove ferrous materials</li> <li>rougher flotation to examine collector choice, residence time, desliming and conditioning</li> <li>cleaner flotation to examine residence time and number of stages</li> <li>thickening of flotation and slime tailings (in progress)</li> <li>filtration of concentrate</li> <li>rheology of tailings.</li> </ul> </li> <li>Key results from the test work indicated that:</li> <li>Samples were moderately competent with comminution results similar to other pegmatites.</li> <li>Size by size and wet screening data indicated that there was a trade off in crush size and screen size with liberation. A finer crush size increased liberation in the HLS stage but increased fines production. A crush size of 6 mm was selected.</li> <li>DMS testing showed a saleable concentrate with a grade of more than 6% Li<sub>2</sub>O could be produced together with a low-grade coarse tail.</li> <li>Grind optimisation of the flotation feed indicated a primary grind of 125 microns gave the best recovery and was selected for subsequent test work.</li> <li>Rougher flotation test work indicated that a modified oleic acid collector gave the best flotation performance.</li> <li>Batch cleaner flotation results indicated a concentrate with a grade of more than 6% Li<sub>2</sub>O could be produced together.</li> <li>Concentrate filtration test work, currently being finalised, has indicated that taum of filtration will be adequate for dewatering.</li> <li>Rheology test work indicated the tailings had low viscosity at</li></ul>
		• The feed composite used in the PFS test work



Criteria	JORC Code explanation	Commentary
Environmental factors or assumptions	Assumptions made regarding possible waste and process residue disposal options. It is always necessary as part of the process of determining reasonable prospects for eventual economic extraction to consider the potential environmental impacts of the mining and processing operation.	<ul> <li>from the PFS composite sample, which is within Liontown's understanding of chemical grade product and supports the ability to produce saleable spodumene concentrate from the Kathleen Valley resource.</li> <li>Baseline flora and fauna studies have been completed and it is considered unlikely, given current knowledge that impacts on conservation significant flora, fauna and ecological communities will result from development of the project.</li> <li>Further baseline studies are scheduled during the DFS</li> </ul>
Bulk density	Whether assumed or determined. If assumed, the basis for the assumptions. If determined, the method used, whether wet or dry, the frequency of the measurements, the nature, size and representativeness of the samples. Discuss assumptions for bulk density estimates used in the evaluation process of the different materials.	<ul> <li>Bulk density was measured for 3,873 core samples (including 3,083 samples of pegmatite) from diamond holes using Archimedes measurements.</li> <li>The density data overall ranges from 1.74 to 4.38 t/m<sup>3</sup> and the density data within the pegmatites has a range of 1.74 to 4.14 t/m<sup>3</sup>.</li> <li>A bulk density of 2.71 t/m<sup>3</sup> was applied to the pegmatite with spodumene mineralisation within the oxidised horizons and a value of 2.74 t/m<sup>3</sup> was applied to the fresh pegmatite with spodumene mineralisation.</li> <li>A lower density, of 2.51 t/m<sup>3</sup>, was applied for areas of fresh pegmatite that was interpreted to contain petalite mineralisation.</li> <li>For the pegmatite material that is external to the lithium mineralisation, a density of 2.64 t/m<sup>3</sup> was applied to the fresh pegmatite.</li> <li>Almost 99.5% of the mineralised pegmatite is within the fresh material.</li> </ul>
Classification	The basis for the classification of the Mineral Resources into varying confidence categories.	<ul> <li>Mineral Resources have been classified as Measured, Indicated or Inferred.</li> <li>In general, the pegmatites that have been tested by the 50 m by 50 m spaced drillholes have high confidence in the geological interpretation and, having higher estimation quality, were classified as Measured.</li> <li>Areas where the drill spacing is up to 60 m by 100 m that have good confidence in the geological interpretation and where the majority of block grades were estimated within the first search (but where the estimation quality is lower than the Measured areas) were classified as Indicated.</li> <li>Areas where the drill spacing is up to 60 m by 100 m, that have good confidence in the geological interpretation and where the majority of block grades were estimated in the second and third search passes or in areas of grade extrapolation have been classified as Inferred.</li> <li>The Mineral Resource has been classified on the</li> </ul>
	relevant factors (ie relative confidence in tonnage/grade estimations, reliability of input data, confidence in continuity of geology and metal values, quality, quantity and distribution of the data).	basis of confidence in geological and grade continuity and taking into account the quality of the sampling and assay data, data density and confidence in estimation of Li <sub>2</sub> O and Ta <sub>2</sub> O <sub>5</sub> content (from the kriging metrics).
	Whether the result appropriately reflects the Competent Person's view of the deposit	The assigned classification of Measured, Indicated     and Inferred reflects the Competent Person's



Criteria	JORC Code explanation	Commentary
		assessment of the accuracy and confidence levels in the Mineral Resource estimate.
Audits or reviews	The results of any audits or reviews of Mineral Resource estimates.	<ul> <li>The Mineral Resource has been reviewed internally as part of normal validation processes by Optiro.</li> <li>No external audit or review of the current Mineral Resource has been conducted.</li> </ul>
Discussion of relative accuracy/ confidence	Where appropriate a statement of the relative accuracy and confidence level in the Mineral Resource estimate using an approach or procedure deemed appropriate by the Competent Person.	<ul> <li>The assigned classification of Measured, Indicated and Inferred reflects the Competent Person's assessment of the accuracy and confidence levels in the Mineral Resource estimate.</li> </ul>
conjuence	The statement should specify whether it relates to global or local estimates, and, if local, state the relevant tonnages, which should be relevant to technical and economic evaluation. Documentation should include assumptions made and the procedures used.	The confidence levels reflect potential production tonnages on a quarterly basis, assuming open pit mining.
	These statements of relative accuracy and confidence of the estimate should be compared with production data, where available.	No production has occurred from the deposit.