# **Quarterly Activities Report**For the period ended 30 June 2020



#### **HIGHLIGHTS:**

#### **CASH BALANCE**

Total cash and cash equivalent on metal account at quarter end

increased by 45% to US\$47.1 million

#### **PRODUCTION**

# 21,947 ozs unhedged gold production for the quarter and

FY2020 guidance achieved

#### **COSTS**

Cash Cost for the quarter of US\$692/oz
Consistent AISC for the quarter of US\$1,116/oz

#### **Snapshot of Medusa:**

- Un-hedged, high grade gold producer operating in the Philippines
- □ Focused on growth in the Asia Pacific Region
- No long-term debt

#### **Board of Directors:**

#### **Andrew Teo**

(Chairperson)

#### Raul Villanueva

(Executive Director)

#### **Roy Daniel**

(Non-Executive Director)

#### **Simon Mottram**

(Non-Executive Director)

#### **Executive Management:**

#### Raul Villanueva

(President, Philippine Subsidiaries)

#### Peter Alphonso

(Chief Financial Officer/Company Secretary)

#### James Llorca

(General Manager, Geology & Resources)

#### Stuart Ellison

(General Manager Operations & Projects)

#### **Capital Structure:**

Ordinary shares: 207,794,301
Unlisted options: 2,025,000
Performance Rights 5,467,000

#### **ASX Listing:**

Code: MML



#### **Address and Contact Details:**

Suite A, Level 1, 1 Preston Street Como, WA 6152 Australia

PO Box 122 South Perth, WA 6951 Australia

Telephone: +61 8 9474 1330

Email: admin@medusamining.com.au Website: www.medusamining.com.au

## **Co-O Mine Operations**

- Production: 21,947 ounces at average head grade of 6.59 g/t gold (Mar 2020 Qtr: 24,802 ounces at 6.25 g/t gold).
- Cash Costs: US\$692 per ounce (Mar 2020 Qtr: US\$657 per ounce).
- All-In-Sustaining-Costs ("AISC"): US\$1,116 per ounce (Mar 2020 Qtr: US\$1,118 per ounce).
- Mill performance: Gold recovery averaged 95.8% (Mar 2020 Qtr: 95.2%).
- Mine development: Total advance of 8,087 metres of horizontal and vertical development (Mar 2020 Qtr: 8,420 metres).
- FY2020 production guidance achieved: 95,057 ounces of gold produced in FY2020 was within guidance and AISC of US\$1,132 per ounce was marginally above the top end of guidance.
- COVID-19: Measures taken to reduce the health risk to our people while at work and no COVID-19 cases recorded at site. A general community quarantine directive remains in place at end of quarter.

#### **Co-O Mine Exploration**

Underground resource drilling

Total drilling for the quarter was 6,187 metres with highlights including:

- o Reserve drilling at levels 8, 9 & 10 totalled 3,512 metres from 23 holes;
- o Resource drilling at level 10 totalled 2,675 metres from 3 holes; and
- High-grade results returned in resource drilling included 1.40 metres @ 22.00 g/t gold; 0.70 metres @ 35.17 g/t gold; 0.85 metres @ 18.07 g/t gold and 0.30 metres @ 44.40 g/t gold.

#### **Regional and Near Mine Exploration**

- Co-O near mine exploration:
  - Due to the COVID-19 work/travel restrictions and general community quarantine directive, field work was suspended for most of the quarter with no significant activities to report.

#### **Corporate and Financial**

- Total cash and cash equivalent on metal account at quarter end increased by approximately 45% to US\$47.1 million (Mar 2020 Qtr: US\$32.5 million) after creditors, tax, interest charges and working capital movements.
- Simon Mottram appointed Non-Executive Director.
- Chairman Andrew Teo assumes the role of interim Chief Executive Officer following the resignation of David McGowan in early June.

## Tenement project overview:

The location of the Company's Philippines Tenements is shown in Figure 1.

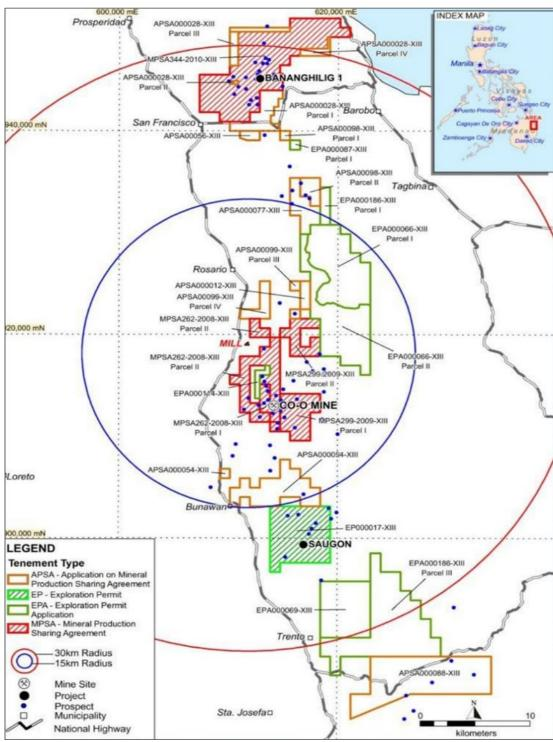


Figure 1: Location diagram showing the company's Tenements covering the Co-O mine and mill operations areas.

As at the end of the June 2020 Quarter, the Company's tenement portfolio remained unchanged, having 17 tenement holdings with a combined area of 412km² (Figure 1 & Appendix B). This includes four (4) granted tenements and 13 tenement applications. Of the granted tenements, three (3) are currently in the exploration stage and one (1), covering the Co-O Gold Mine, is in the operation stage.

The two-year exploration permit of MPSA 344-2010-XIII expired on 24 April 2020 resulting in three (3) granted tenements - including MPSA 299-2009-XIII (MPSA 299) and EP-00017-XIII (EP-17), under renewal and awaiting review and approval by the Mines and Geosciences Bureau (MGB). The Company submitted the amended tenement boundary of its EPA-00066-XIII (EPA-066) application for review by an accredited MGB geodetic engineer.

#### Co-O Mine:

#### **Production**

The production statistics for the June 2020 Quarter and comparatives for the previous four quarters are summarised in Table 1 below.

**Table 1: Gold production statistics** 

Description	Unit	Jun 2019 Quarter	Sep 2019 Quarter	Dec 2019 Quarter	Mar 2020 Quarter	Jun 2020 Quarter	FY2020
Ore mined	WMT	162,282	167,767	142,368	145,802	116,728	572,666
Ore milled	DMT	144,066	151,224	127,924	129,107	105,690	513,945
Head grade	g/t	6.04	5.93	5.32	6.25	6.59	5.99
Recovery	%	95.3%	95.2%	94.9%	95.2%	95.8%	95.3%
Gold produced	ounces	26,151	27,515	20,792	24,802	21,947	95,057
Gold sold	ounces	28,600	26,689	20,760	23,669	24,024	95,142
Underground development	metres	7,778	9,517	7,767	8,420	8,087	33,791
Cash Costs *	US\$/oz	\$566	\$613	\$801	\$657	\$692	\$684
All-In Sustaining Costs	US\$/oz	\$995	\$997	\$1,346	\$1,118	\$1,116	\$1,132
Average gold price received	US\$/oz	\$1,305	\$1,484	\$1,485	\$1,601	\$1,745	\$1,581
Cash & cash equivalent	US\$M	\$23.4M	\$31.1M	\$25.0M	\$32.5M	\$47.1M	\$47.1M

<sup>\*</sup> Net of capitalised development costs and includes royalties and local business taxes.

The Company produced 21,947 ounces of gold for the quarter, a 12% decrease on the previous quarter due to COVID-19 related work and travel restrictions.

105,690 tonnes of ore were processed at an average head grade of 6.59 g/t gold. Head grade was above plan and contributed to a reduction in AISC for the quarter compared to the previous quarter's US\$1,116 per ounce of gold.

Total underground development of 8,087 metres was achieved for the quarter, down on previous quarter but still ahead of plan. Horizontal development continued on level 11 and commenced on level 12 late in June 2020.

Production guidance for FY2020 was achieved with 95,057 ounces of gold produced for the year at an AISC of US\$1,132 per ounce, marginally higher than the top end of guidance.

Production and cost guidance for FY2021 will be provided as part of the Company's FY2020 Financial Results at the end of August.

#### **Production shafts**

Overall material hoisted was 121,188 dry tonnes ("DMT") of ore and waste combined, down on the plan but in line with expectations with COVID-19 work restrictions in place.

#### · Level 8 shaft:

The shaft achieved a total of 107,619 dry tonnes hoisted for the quarter, comprised of 11,607 tonnes of waste and 96,012 tonnes of ore. Work continued on the systematic refurbishment of the L8 shaft to improve its longevity as a key piece of infrastructure at Co-O.

## • Agsao inclined shaft:

Total hoist from Agsao Shaft was down on the plan with reduced manpower and COVID-19 work restrictions. A significant improvement in productivity was achieved in the month of June.

#### · Baguio inclined shaft:

Baguio Shaft was placed on care and maintenance due to reduced manpower from COVID-19 work restrictions. When work restrictions are eased further operations are expected to continue for a short time until ore reserves are depleted.

#### Portals:

Ore reserves from levels 1 and level 2 are now depleted and the portals have been closed.

#### Level 8 Winzes:

The 29E, 12E, 43E and 48E Winzes continued to hoist ore and waste from levels 9 and 10 to level 8.

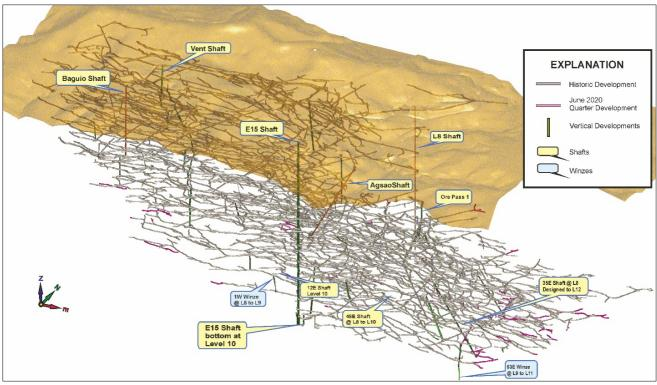


Figure 2: 3D Isometric view of Co-O mine showing all historic mine development, plus the June 2020 Quarter's horizontal development in Pink, also showing the primary vertical developments.

#### E15 service shaft

The E15 Service Shaft is operational and is utilised for transportation of people and materials to and from level 5 to level 10.

#### **Processing plant**

The process plant throughput for the June 2020 quarter was 105,690 tonnes at a grade of 6.59 g/t gold processed. Tonnes were down compared to the previous quarter (129,107 tonnes at 6.25 g/t gold). Good gold recoveries continued to be achieved, with 95.8% recorded for the quarter.

#### **Future access project**

Site preparation works continued for the establishment of a decline however all major works have been suspended as a result of COVID-19 restrictions creating difficulties getting people, equipment and materials to site to commence major works. The timing of the recommencement of activities will remain under review.

## Health, safety and environment

Safety performance has improved this quarter and will remain a focus for the new year.

There were no significant environmental issues reported for the quarter.

## **Co-O Mine geology**

#### Co-O Mine drilling

Total drilling for the quarter aggregated 6,187 metres, a 37% decrease from the March 2020 quarter. There were delays with underground drilling resulting from COVID-19 work and travel restrictions.

Resource drilling on level 10 totalled 2,675 metres from three drill holes, while reserve definition drilling from levels 8, 9 & 10 totalled 3,512 metres from 23 drill holes.

High-grade results returned in resource drilling included 1.40 metres @ 22.00 g/t gold; 0.70 metres @ 35.17 g/t gold; 0.85 metres @ 18.07 g/t gold and 0.30 metres @ 44.40 g/t gold. (Table II)

The underground drilling campaign from level 10, targeting resource definition to levels 11 to 16 (Figure 3), continued to return good results. This program is aiming to increase and upgrade the current Mineral Resource through depth and strike extensions of the mineralised vein system between levels 10 to 16 (-300m to -600m RL).

Significant results obtained during the quarter are reported in Table II and relative positions shown in longitudinal section (Figure 3).

Table 2: Co-O Mine underground drill hole results ≥ 3 gram-metre/tonne gold (refer Appendix A for JORC Code, 2012 Edition - Table 1 Report)

Hole Number	East	North	RL	Depth (m)	Azim (°)	Dip (°)	From (m)	To (m)	Width (m)	Gold (g/t)	Accumulations (gm*m)
UNDERGROUND RE	SOURCE D	RILLING - LI	EVEL 7								
L7-41E-002	614372	912782	-139	60.30	320	-1	53.35	54.20	0.85	18.07	15.36
UNDERGROUND RE	SOURCE D	RILLING - LI	EVEL 8								
L8-15W-001	613827	912930	-186	116.70	125	0	66.80	67.80	1.00	3.69	3.69
L8-56E-002	614568	912974	-189	115.60	53	0	107.35	107.90	0.55	8.23	4.53
							108.40	109.80	1.40	22.00	30.80
									0.40	21.47	8.59
							inclu	ding	0.70	12.70	8.89
									0.30	44.40	13.32
L8-65E-002	614644	912853	-188	200.10	142	0	45.80	46.05	0.25	21.37	5.34
UNDERGROUND RESOURCE DRILLING - LEVEL 10											
L10-50E-041	614525	913102	-290	571.70	178	-78	156.20	156.90	0.70	35.17	24.62
							415.40	415.85	0.45	7.37	3.32
L10-7E-001	613988	912950	-291	550.10	147	-42	514.55	515.20	0.65	9.60	6.24

#### Notes

- 1. Composited intercepts' "Accumulations' calculated by using the following parameters:
  - (i) accumulations = grade x width;
  - (ii) no upper gold grade cut-off applied; and
  - (iii) lower cut-off grade of 3.0 g/t gold.
- 2. Widths and depths are downhole.
- Analysis is carried out by Philsaga Mining Corporation's in-house laboratory; Inter-laboratory check assays are carried out with an independent accredited commercial laboratory (Intertek Philippines, Manila) on a regular basis every quarter.
- 4. Grid coordinates are rounded and based on the Co-O Mine Grid. RL is elevation, rounded in metres relative to Mine Datum.

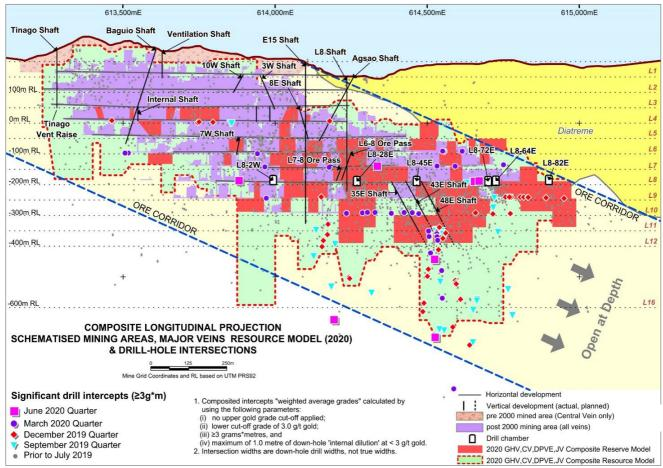


Figure 3: Co-O Mine Longitudinal Projection showing composited mining depletion, vertical development, Mineral Resource limits, and significant drill intercept locations (including previously reported). Note that the Ore Reserve limits are updated with the 2020 Mineral Resource Model.

A more detailed representation of the significant results is provided in Figure 4. The numbers represent grade x metres (far right column on Table II). Drilling in the June 2020 quarter continues to return high-grade assay results. It is also worth noting that several new significant intercepts were drilled below level 12 to below 16.

The close spacing of results reflects multiple veins and the drill station is close to the structures.

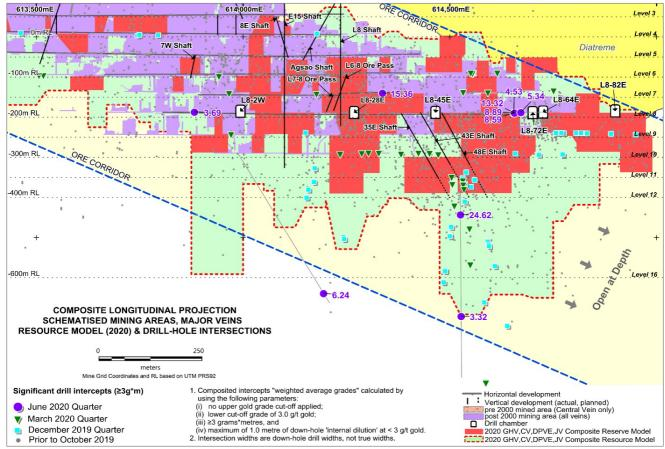


Figure 4: Co-O Mine Longitudinal Projection showing composited mining depletion, vertical development, Mineral Resource limits and significant drill intercept locations (including previously reported). Note that the Ore Reserve limits are updated with the 2020 Mineral Resource Model.

## Co-O surface exploration

#### Near mine surface exploration

Advanced surface exploration activities were suspended on 7 April 2020 with the province of Agusan del Sur, Philippines being placed under an Enhanced Community Quarantine ("ECQ") by the local government.

While the ECQ has been downgraded to a general community quarantine, restrictions still limit the ability to conduct exploration activities. Most of the personnel have taken leave and a skeleton crew was retained for general core farm and administration duties.

The Company is geared and prepared to resume all exploration activities as soon as the travel and work restrictions allow.

The prospects within the tenement grounds are shown in Figure 5.

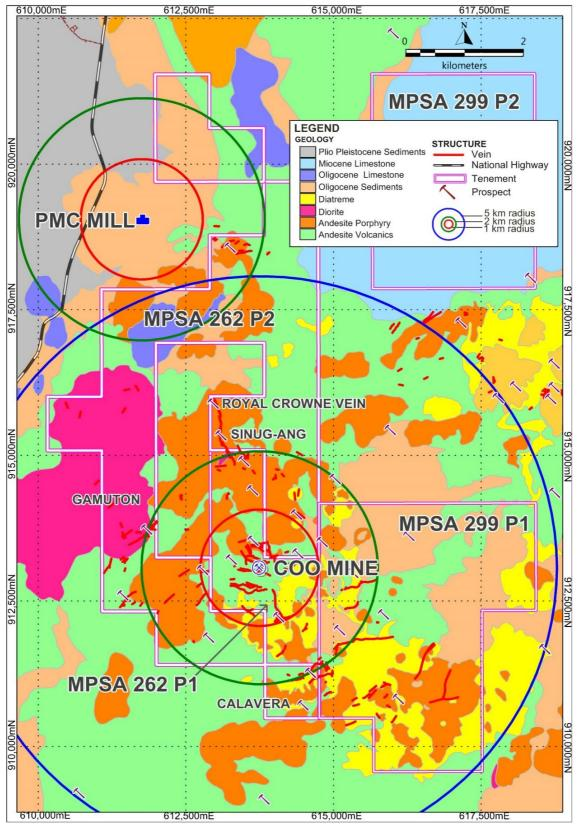


Figure 5: Geological map of the Co-O Mine District showing the location of Royal Crowne Vein and other projects within.

## Regional exploration (new project generation)

The compilation, screening and selection of potential gold projects in the Asia Pacific region remains an ongoing activity with the objective of expanding the Company's mineral portfolio.

### Corporate

#### Appointment of New Non-Executive Director

On 11 June 2020, the Company announced the appointment Simon Mottram as a Non-Executive Director. Simon is a geologist with over 25 years' experience predominantly in base and precious metals.

Simon is a well-regarded mining executive with an excellent track record, whose experience and skill set is complementary to the existing team, particularly his experience in company growth and in frontier jurisdictions.

#### **Management Changes**

On 11 June 2020, the Company announced David McGowan had tendered his resignation as Chief Executive Officer ("CEO"). David made a valuable contribution to the Company by fostering a strong culture of planning, efficiency and delivering to target.

The Company has commenced a process to recruit a CEO, however this has been hindered and delayed by work/travel restrictions currently in force in both the Philippines and Australia as a result of the pandemic. Chairman Andrew Teo has assumed the role of interim CEO for the immediate future so that sufficient time can be taken to recruit a highly qualified permanent CEO.

#### **Financials**

As at 30 June 2020, the Company had total cash and cash equivalent in gold on metal account of approximately US\$47.1 million (31 March 2020: US\$32.5M).

The Company sold 24,024 ounces of gold at an average price of US\$1,745 per ounce in the June 2020 quarter (Mar 2020 Qtr: 23,669 ounces sold at an average price of US\$1,601 per ounce).

During the June 2020 quarter, the Company incurred:

- Exploration expenditure (inclusive of underground exploration) of US\$0.8 million (March 2020 Qtr: US\$1.0);
- US\$1.3 million on capital works and associated sustaining capital at the mine and mill (Mar 2020 quarter: US\$1.9M);
- US\$5.2 million on continued mine development (March 2020 Qtr: US\$6.1M); and
- Corporate overheads of US\$1.7 million (March 2020 Qtr: US\$1.8M).

In addition to the expenses highlighted above, which form part of AISC of US\$1,116 per ounce for the June 2020 quarter (Mar 2020 Qtr: AISC of US\$1,118 per ounce), the Company also expended cash in the following areas during the June quarter:

- Net decrease in creditors/borrowings of approximately US\$1.2 million;
- Net increase of indirect value added tax (refundable in tax credits) of approximately US\$0.1 million;
   and
- Tax and interest charges totalling approximately US\$1.5 million.

#### For further information please contact:

Andrew Teo Interim CEO +61 8 9474 1330 Michael Vaughan Fivemark Partners +61 422 602 720

## **JORC Code 2012 Compliance - Consent of Competent Person**

### **Medusa Mining Limited**

Information in this report relating to Exploration Results has been directed and reviewed by Mr James P Llorca and is based on information compiled by Philsaga Mining Corporation's technical personnel. Mr Llorca is a Fellow of the Australian Institute of Geoscientists (AIG), also a Fellow of the Australasian Institute of Mining and Metallurgy (AusIMM) and a Chartered Professional in Geology of the AusIMM.

Mr Llorca is General Manager, Geology and Resources, and is a full-time employee of Medusa Mining Limited, and is entitled to participate in the company's long-term incentive plan, details of which are included in Medusa's 2019 Remuneration Report. Mr. Llorca has sufficient experience which is relevant to the styles of mineralisation and type of deposits under consideration and to the activities for which he is undertaking to qualify as a "Competent Person" as defined in the 2012 Edition of the "Australasian Code for Reporting of Exploration Results, Mineral Resources and Ore Reserves (JORC)." Mr Llorca consents to the inclusion in the report of the matters based on his information in the form and context in which it appears.

#### **DISCLAIMER**

This report contains certain forward-looking statements. The words 'anticipate', 'believe', 'expect', 'project', 'forecast', 'estimate', 'likely', 'intend', 'should', 'could', 'may', 'target', 'plan' and other similar expressions are intended to identify forward-looking statements. Indications of, and guidance on, future earnings and financial position and performance are also forward-looking statements.

Such forward-looking statements are not guarantees of future performance and involve known and unknown risks, uncertainties and other factors, many of which are beyond the control of Medusa, and its officers, employees, agents and associates, that may cause actual results to differ materially from those expressed or implied in such statements.

Actual results, performance or outcomes may differ materially from any projections and forward-looking statements and the assumptions on which those assumptions are based.

You should not place undue reliance on forward-looking statements and neither Medusa nor any of its directors, employees, servants or agents assume any obligation to update such information.

## **APPENDIX A:**

## Co-O Mine - JORC Code, 2012 Edition - Table 1 report

## Section 1. Sampling Techniques and Data (Criteria in this section apply to all succeeding sections.)

Criteria	JORC Code explanation	Commentary
Sampling techniques	<ul> <li>Nature and quality of sampling (e.g. cut channels, random chips, or specific specialized industry standard measurement tools appropriate to the minerals under investigation, such as down hole gamma sondes, or handled XRF instruments, etc). These examples should not be taken as limiting the broad meaning of sampling.</li> <li>Include reference to measures taken to ensure sample representivity and the appropriate calibration of any measurement tools or systems used.</li> <li>Aspects of the determination of mineralization that are Material to the Public Report. In cases where 'industry standard' work has been done</li> </ul>	<ul> <li>Diamond Drill (DD) core and stope face channel samples are the two main sample types. DD core samples: Half core samples for DD core sizes LTK60, NQ and HQ, and whole core samples for DD core sizes TT46.</li> <li>Stope and Development samples: Stope face channel samples are taken over stope widths of 1.5 to 3m, for both waste and mineralised material.</li> <li>DD drilling is carried out to industry standard to obtain drill core samples, which are split longitudinally in half along the core axis using a diamond saw, except for TT46 core. Half core or whole core samples are then taken at 1m intervals or at lithological boundary contacts (if &gt;20cm), whichever is least. The sample is crushed with a 1kg split taken for pulverization to obtain four (4)</li> </ul>
	this would be relatively simple (e.g. 'reverse circulation drilling was used to obtain 1m samples from which 3kg was pulverized to produce a 30g charge for fire assay'). In other cases more explanation may be required, such as where there is coarse gold that has inherent sampling problems. Unusual commodities or mineralisation types (e.g. submarine nodules) may warrant disclosure of detailed information.	250g pulp samples. A 30g charge is taken from one of the 250g pulp packets for fire assay gold analysis. The remaining pulp samples are retained in a secure storage for future reference.
Drilling techniques	Drill type (e.g. core, reverse circulation, openhole hammer, rotary air blast, auger, Bangka, sonic, etc) and details (e.g. core diameter, triple or standard tube, depth of diamond tails, face-sampling bit or other type, whether core is oriented and if so, by what method, etc).	<ul> <li>For underground drilling, larger rigs (i.e. LM-55 and Diamec U6, U6DH), collar holes using HQ/HQ3 drill bits (core Ø 61mm/63mm) until ground conditions require casing off, then reduce to NQ/NQ3 drill bits (core Ø 45mm/47mm).</li> <li>For surface holes, drill holes are collared using PQ3 drill bits (core Ø 83mm) until competent bedrock. The holes are then completed using either HQ3 or NQ3 drill bits depending on ground conditions.</li> <li>Drill core orientation using the Ezy-Mark™ front-end core orientation tool has been temporarily halted due to</li> </ul>
		equipment breakdown. However, due to the closeness and density of drill holes correlation between holes is straightforward.
Drill sample recovery	<ul> <li>Method of recording and assessing core and chip sample recoveries and results assessed.</li> <li>Measure taken to maximize sample recovery and ensure representative nature of the samples.</li> <li>Whether a relationship exists between sample</li> </ul>	<ul> <li>For each core run, total core length is measured with the recovery calculated against drilled length. Recovery averaged better than 95%, which is considered acceptable by industry standards.</li> <li>Sample recovery is maximised by monitoring and adjusting drilling parameters (e.g. mud mix, drill bit</li> </ul>
	recovery and grade and whether sample bias may have occurred due to preferential loss/gain of fine/coarse material.	<ul> <li>series, rotation speed). Core sample integrity is maintained using triple tube coring system.</li> <li>No known relationship has been observed to date between sample recovery and grade. Core recovery is high being &gt;95%. No sampling bias has been observed.</li> </ul>
Logging	<ul> <li>Whether core and chip samples have been geologically and geotechnically logged to a level of detail to support appropriate Mineral Resource estimation, mining studies and metallurgical studies.</li> <li>Whether logging is qualitative or quantitative in nature. Core (or costean, channel, etc)</li> </ul>	Core samples have been logged geologically and geotechnically to a level of sufficient detail to support appropriate mineral resource estimation, mining and metallurgical studies. Lithology, mineralisation, alteration, oxidation, sulphide mineralogy, RQD, fracture density, core recovery is recorded by geologists, then entered into a digital database and validated.
	<ul> <li>photography.</li> <li>The total length and percentage of the relevant intersections logged.</li> </ul>	<ul> <li>Qualitative logging is carried out on all drill core. More detailed quantitative logging is carried out for all zones of interest, such as in mineralised zones. Since July 2010, all drill core has been photographed. The drill core obtained prior to July 2010 has a limited photographic record.</li> </ul>

Criteria	JORC Code explanation	Commentary			
Sub-sampling techniques and sample preparation	<ul> <li>If core, whether cut or sawn and whether quarter, half or call core taken.</li> <li>If non-core, whether riffled, tube sampled, rotary split, etc and whether sampled wet or dry.</li> <li>For all sample types, the nature, quality and appropriateness of the sample preparation technique.</li> <li>Quality control procedures adopted for all subsampling stages to maximize representivity of samples.</li> <li>Measures taken to ensure that the sampling is representative of the in situ material collected including for instance results for field duplicate/second-half sampling.</li> <li>Whether sample sizes are appropriate to the grain size of the material being sampled.</li> </ul>	<ul> <li>All current drill core is sawn longitudinally in half along the core axis using a diamond saw to predetermined intervals for sampling. Cutting is carried out using a diamond saw with the core resting in a specifically designed cradle to ensure straight and accurate cutting.</li> <li>No non-core drill hole sampling has been carried out for the purposes of this report.</li> <li>Development and stope samples are taken as rock chips by channel sampling of the mining face according to geological boundaries.</li> <li>The sample preparation techniques are to industry standard.</li> <li>The sample preparation procedure employed follows volume and grain size reduction protocols (-200 mesh) to ensure that a representative aliquot sample is taken for analysis. Grain-size checks for crushing and pulverizing are undertaken routinely.</li> <li>For PQ/PQ3, HQ/HQ3, NQ/NQ3 and LTK60 core, the remaining half core is retained for reference.</li> <li>Core sample submission sizes vary between 2-5kg depending on core size, sampling interval, and recovery. The assay sample sizes are considered to be</li> </ul>			
Quality of assay data and laboratory tests	The nature, quality and appropriateness of the assaying and laboratory procedures used and whether the technique is considered partial or total.  For geophysical tools, spectrometers, handheld XRF instruments, etc, the parameters used in determining the analysis including instrument make and model, reading times, calibrations factors applied and their derivation, etc.  Nature of quality control procedures adopted (e.g. standards, blanks, duplicates, external laboratory checks) and whether acceptable levels of accuracy (i.e. lack of bias) and precision have been established.	<ul> <li>All drill core and stope face samples from the mine are submitted to Philsaga Mining Corporation's (PMC) Assay Laboratory, located at the mill site. Samples are prepared and assayed in the laboratory. Gold is assayed by the fire assay method, an industry standard commonly employed for gold deposits. It is a total-extraction method and of ore-grade category. Two assay variants are used based on gold content: the FA30-AAS for Au grades &lt; 5g/t, and FA30-GRAV for Au grades &gt; 5g/t. Both sample preparation and analytical procedures are of industry standards applicable to gold deposits.</li> <li>A QAQC system has been put in place in the PMC Assay Laboratory since 2006. It has been maintained and continually improved up to the present. The quality control system essentially, utilises certified reference materials (CRMs) for accuracy determination at a frequency of 1:60 to 1:25. For precision, duplicate assays are undertaken at 1:20 to 1:10 frequency. Blanks are determined at 1:50 or 1 per batch. Samples assayed with lead button weights outside the accepted range of &gt;25 to &lt;35 grams, are re-assayed after adjustment of the flux.</li> <li>Inter-laboratory check assays with an independent accredited commercial laboratory (Intertek Philippines, Manila) are undertaken at a frequency of 1 per quarter. Compatibility of assay methods with the external laboratory is ensured to minimize variances due to method differences.</li> <li>The QAQC assessment showed that the CRMs inserted for each batch of samples, generally had accuracy within the acceptable tolerance levels. Duplicate assays generally returned assays within ±20% MPRD for FY2016. Replicate assays of CRMs, showed good precision within &lt; 10% at 95% confidence level, which is within acceptable limits for gold analysis. Intermittent analytical biases were shown but were well within the accepted tolerance limits.</li> </ul>			
Verification of sampling and assaying	<ul> <li>The verification of significant intersections by either independent or alternative company personnel.</li> <li>The use of twinned holes.</li> <li>Documentation of primary data, data entry procedures, data verification, data storage (physical and electronic) protocols.</li> <li>Discuss any adjustment to assay data.</li> </ul>	Visual inspections to validate mineralisation with assay results has occurred on a regular basis. Independent and alternative company personnel on a regular basis verify significant mineralised intersections.  All drilling is diamond drilling and no twinning of holes has been undertaken. The majority of drilling is proximal to mine development and intersections are continually being validated by the advancing mine workings.			

Criteria	JORC Code explanation	Commentary
		Geological logging of drill core and drilling statistics are hand written and transferred to a digital database. Original logs are filed and stored in a secure office. Laboratory results are received as hardcopy and in digital form. Hardcopies are kept onsite. Digital data is imported into dedicated mining software programs and validated. The digital database is backed up on a regular basis with copies kept onsite.
Location of data points	<ul> <li>Accuracy and quality of surveys used to locate drill holes (collar and down-hole surveys), trenches, mine workings and other locations used in Mineral Resource estimation.</li> <li>Specification of the grid system used.</li> </ul>	Suitably qualified surveyors and/or experienced personnel, using total station survey equipment locate all drill hole collars. Coordinates are located with respect to Survey Control Stations (SCS) established within the project area and underground.
	Quality and adequacy of topographic control.	A local mine grid system is used which has been adapted from the Philippine Reference System of 1992 (PRS92).
		Topographic and underground survey control is maintained using located SCS, which are located relative to the national network of geodetic control points within 10km of the project area. The Company's SCS were audited by independent licensed surveyors (Land Surveys of Perth, Western Australia) in April 2015 and they found no gross errors with the survey data. Land Surveys have since provided independent services to assist mine survey to establish and maintain SCS to a high standard, as the mine deepens. Accuracy is appropriate for the purposes of mine control.
Data spacing and distribution	<ul> <li>Data spacing for reporting of Exploration Results.</li> <li>Whether the data spacing and distribution is sufficient to establish the degree of geological and grade continuity appropriate for the Mineral Resource and Ore Reserve estimation procedure(s) and classifications applied</li> </ul>	Prior to 2015, surface exploration drill holes were located initially on a 50m and 100m grid spacing, and for resource definition drilling the sectional spacing is at least 50m with 25m sectional spacing for underground holes. Since 2015, resource drilling is conducted wholly from underground with minimum intercept spacing for the major veins of 40m x 40m for Indicated and 80m x 80m for Inferred categories.
	Whether sample compositing has been applied.	Sufficient drilling and underground face sampling have been completed to support Mineral Resource and Ore Reserve estimation procedures.
		Sample compositing has not been applied to exploration data for the purposes of reporting.
Orientation of data in relation to geological structure	<ul> <li>Whether the orientation of sampling achieves unbiased sampling of possible structures and the extent to which this is known, considering the deposit type.</li> <li>If the relationship between the drilling orientation and the orientation of key mineralized structures is considered to have introduced a sampling bias, this should be assessed and reported if material.</li> </ul>	<ul> <li>Mineralisation is hosted within narrow, typically &lt;2m wide quartz veins. Orientations of the veins are typically E-W, with variations from NE-SW to NW-SE, with dips varying from flat-lying to steep dipping to the north. Surface drill holes were generally drilled towards the S and vary in dip (-45° to -60°). Underground drill holes are orientated in various directions and dips, depending on rig access to intersect the various mineralised veins at different locations within the mining area.</li> </ul>
	·	Due to the nature of this style of mineralisation and the limited underground access for drilling, drilling may not always intersect the mineralisation or structures at an optimum angle, however this is not considered to be material. A good understanding of the deposit geometry has been developed through mining such that it is considered that any sampling bias is recognised and accounted for in the interpretation.
Sample security	The measures taken to ensure sample security.	Drilling is supervised by Philsaga mine geologists and exploration personnel. All samples are retrieved from the drill site at the first opportunity and taken to a secure compound where the core is geologically logged, photographed and sampled. Samples are collected in tagged plastic bags and stored in a lockable room prior to transportation to the laboratory. The samples are transported using company vehicles and accompanied by company personnel to the laboratory.

Criteria	JORC Code explanation	Commentary
Audits or reviews	The results of any audits or reviews of sampling techniques and data.	In October 2019, Intertek Testing Services Phils, Inc. conducted and reported on an independent review of available QA/QC data. There were procedural issues identified by the audit that were immediately rectified.
		The Laboratory is accredited to ISO 14001: 2015.
		<ul> <li>A yearly independent audit by a third party is scheduled in August 2020 (pending the lifting of COVID-19 travel restrictions).</li> </ul>
		Since October 2016, the Philsaga laboratory was visited several times by Mr JP Llorca. Since 2016, the Company conducts its own QAQC using the Acquire database management software. This work is carried out on site by Philsaga Geologist personnel trained and experienced in QAQC protocols.
		The accuracy of the gold determinations was predominantly within the tolerance limits for both PMC laboratory and the independent checking laboratory. The precision of assay is comparatively better for the independent laboratory and as such, where diamond drilling assays exist for both laboratories, results from the independent laboratory have been used, in preference to PMC assays, for Mineral Resource estimation.
		<ul> <li>Sampling techniques and database management is to industry standard.</li> </ul>

## Section 2. Reporting of Exploration Results (Criteria listed in the preceding section also apply to this section)

Criteria	JORC Code explanation	Commentary
Mineral tenement and land tenure status	<ul> <li>Type, reference name/number, location and ownership including agreements or material issues with third parties such as joint ventures, partnerships, overriding royalties, native title interests, historical sites, wilderness or national park and environmental settings.</li> <li>The security of the tenure held at the time of reporting along with any known impediments to obtaining a license to operate in the area.</li> </ul>	<ul> <li>The Co-O mine is operated under Mineral Production Sharing Agreements ("MPSA") MPSAs 262-2008-XIII and 299-2009-XIII, which covers a total of 4,739 hectares.</li> <li>Aside from the prescribed gross smelter return royalties' payable to the Philippine government (4%), the Indigenous People (1%), and the US\$20 per ounce of recovered gold produced from any extensions of the Co-O Mine mineralisation mined from the eastern side of the Oriental Fault, capped to a maximum total of US\$10,000,000, payable to the original partners of Philsaga, no other royalties are payable on production from any mining activities within the MPSA.</li> </ul>
Exploration done by other parties	Acknowledgement and appraisal of exploration by other parties.	The Co-O mine was originally developed in 1989 by Banahaw Mining and Development Corporation ("BMDC"), a wholly owned subsidiary of Musselbrook Energy and Mines Pty Ltd. The operation closed in 1991 and was placed on 'care and maintenance' until its purchase by PMC in 2000. PMC recommissioned the Co-O mine and began small-scale mining operations.
		Medusa Mining Ltd ("MML") listed on the ASX in December 2003, and in December 2006, completed the acquisition of all of PMC's interests in the Co-O mine and other assets including the mill and numerous tenements and joint ventures. MML, through PMC, has since been actively exploring the Co-O tenements.
Geology	Deposit type, geological setting and style mineralisation.	The Co-O deposit is an intermediate sulphidation, epithermal gold (+Ag ±Cu±Pb±Zn) vein system. The deposit is located in the Eastern Mindanao volcano- plutonic belt of the Philippines.
Drill hole Information	A summary of all information material to the understanding of the exploration results including a tabulation of the following information for all Material drill holes:  Easting and northing of the drill hole collar  Elevation or RL (Reduced Level-elevation above sea level in metres) of the drill hole collar  Dip and azimuth of the hole  Down hole length and interception depth  Hole length	Detailed information in relation to the drill holes forming the basis of this Mineral Resource estimate is not included in this report on the basis that the data set is too large and the information has been previously publicly reported. The information is not material in the context of this report and its exclusion does not detract from the understanding of this report. For the sake of completeness, the following background information is provided in relation to the drill holes.

Criteria	JORC Code explanation	Commentary
	If the exclusion of this information is justified on the basis that the information is not Material and this exclusion does not distract form the understanding of the report, the Competent Person should clearly explain why this is the case.	<ul> <li>Easting, northing and RL of the drill hole collars are in both the local mine grid, PRS92 and UTM WGS84 Zone 51 coordinates.</li> <li>Dip is the inclination of the hole from the horizontal. For example, a vertically down drilled hole from the surface is -90°. Azimuth is reported in magnetic degrees, as the direction toward which the hole is drilled. Magnetic North &lt;-1° west of True North.</li> <li>Down hole length is the distance from the surface to the end of the hole, as measured along the drill trace. Interception depth is the distance down the hole as measured along the drill trace. Intersection width is the downhole distance of a mineralised intersection as measured along the drill trace.</li> </ul>
Data aggregation methods	<ul> <li>In reporting Exploration Results, weighting averaging techniques, maximum and/or minimum grade truncations (e.g. cutting of high grades) and cut-off grades are usually Material and should be stated.</li> <li>Where aggregate intercepts incorporate short lengths of high grade results and longer lengths of low grade result, the procedure used for aggregation should be stated and some typical examples of such aggregations should be shown in detail.</li> <li>The assumptions used for any reporting of metal equivalent values should be clearly stated.</li> </ul>	<ul> <li>No top cutting of assays is done for the reporting of exploration results.</li> <li>Short lengths of high-grade assays are included within composited intercepts.</li> <li>Metal equivalent values are not reported.</li> </ul>
Relationship between mineralisation widths and intercept lengths	<ul> <li>These relationships are particularly important in the reporting of Exploration Results.</li> <li>If the geometry of the mineralisation with respect to the drill hole angle is known, its nature should be reported.</li> <li>If it is not known and only the down hole lengths are reported, there should be a clear statement to this effect (e.g. 'down hole length, true width not known').</li> </ul>	<ul> <li>The majority of drilling is oriented approximately orthogonal to the known orientation of mineralization. However, the intersection length is measured down the hole trace and may not be the true width.</li> <li>The orientation of the veins is typically E-W, with variations from NE-SW to NW-SE with dips varying from flat-lying to steep to the north. Surface drill holes are generally orientated towards the S and vary in dip (-45° to -60°). Underground drill holes are orientated in various directions and dips, depending on rig access to intersect the various mineralised veins at different locations within the mining area.</li> <li>All drill results are downhole intervals due to the variable orientation of the mineralisation.</li> </ul>
Diagrams	Appropriate maps and sections (with scales) and tabulations of intercepts should be included for any significant discovery being reported these should include but not limited to a plan view of drill hole collar locations and appropriate sectional views.	A longitudinal section is included showing significant assay results locations (Figure 3). Tabulated intercepts are included as Table II.
Balanced reporting	Where comprehensive reporting of all Exploration Results is not practicable, representative reporting of both low and high grades and/or widths should be practiced to avoid misleading reporting of Exploration Results.	Significant intercepts have previously been reported for all DD drill holes that form the basis of the Mineral Resource estimate. Less significant intercepts have not been reported since the drilling is carried out within the mine environs.
Other substantive exploration data	Other exploration data, if meaningful and material, should be reported including (but not limited to): geological observations; geophysical survey results; geochemical survey results; bulk samples – size and method of treatment; metallurgical test results; bulk density, groundwater; geotechnical and rock characteristics; potential deleterious or contaminating substances.	No other substantive exploration data has been acquired or considered meaningful and material to this announcement.

Criteria	JORC Code explanation	Commentary			
Further work	The nature and scale of planned further work (e.g. tests for lateral extensions of depth extensions or large-scale step-out drilling).  Diagrams clearly highlighting the areas of possible extensions, including the main geological interpretations and future drilling area, provided this information is not commercially sensitive.	<ul> <li>Recent drilling focused on the eastern geological limits of GHV from Levels 9 to 16 with less than favourable results due to the disruptive diatreme. However, the GHV shows mineralisation at L16. Also, from L-9 to 15, the northern veins indicate the favourable mineralisation.</li> <li>Mineralisation is still open to the east down plunge, and at depth. Underground exploration and development drilling will continue to test for extensions along strike and at depth to the Co-O vein system.</li> </ul>			

## **APPENDIX B:**

Tenement Schedule (as at 30 June 2020)

Name	Tenement ID	Registered	Company's Interest as at		Royalty <sup>1</sup>	Area (hecta	ares) as at
Name	Tenementib	Holder	31 Mar 2020	30 Jun 2020	Royalty	31 Mar 2020	30 Jun 2020
Co-O Mine	MPSA 262-2008-XIII	PMC	100%	100%	-	2,539	2,539
	MPSA 299-2009-XIII	PMC	100%	100%	-	2,200	2,200
Co-O	APSA 00012-XIII	BMMRC	100%	100%	-	340	340
	APSA 00088-XIII	Phsamed	100%	100%	-	4,742	4,742
	APSA 00098-XIII	Philcord	100%	100%	1% NPI	507	507
	APSA 00099-XIII	Philcord	100%	100%	1% NPI	592	592
Saugon	EP 017-XIII	PMC	100%	100%	-	3,132	3,132
	EPA 00066-XIII	PMC	100%	100%	-	6,769	6,769
	EPA 00069-XIII (2)	Phsamed	100%	100%	-	2,540	2,540
	EPA 00087-XIII (2)	PMC	100%	100%	-	85	85
Tambis	MPSA 344-2010-XIII	Philex	100%	100%	7% NSR	6,208	6,208
Apical	APSA 00028-XIII	Apmedoro	Earning 7	70% (JV)	-	1,235	1,235
Corplex	APSA 00054-XIII	Corplex	100%	100%	3% NSR	2,118	2,118
	APSA 00056-XIII	Corplex	100%	100%	-	162	162
	APSA 00077-XIII	Corplex	100%	100%	4% GSR	810	810
	EPA 00186-XIII	Corplex	100%	100%	3% GSR	7,111	7,111
Sinug-ang	EPA 00114-XIII	Salcedo/PMC	100%	100%	-	190	190

#### Notes:

- 1. Royalties payable to registered holders, aside from the prescribed royalties' payable to the Philippine government and the indigenous people.
- 2. Awaiting approval and confirmation by MGB of area reduction.

#### **ABBREVIATIONS:**

#### **Tenement Types**

MPSA	Granted Mineral Production Sharing Agreement	APSA	Application for Mineral Production Sharing Agreement
EP	Granted Exploration Permit	EPA	Application for Exploration Permit
Registered	<u>Holders</u>		
PMC	Philsaga Mining Corporation	Philex	Philex Gold Philippines Incorporated
BMMRC	Base Metals Mineral & Resources Corporation	Das-Agan	Das-Agan Mining Corporation
Phsamed	Phsamed Mining Corporation	Apmedoro	APMEDORO Mining Corporation
Philcord	Mindanao Philcord Mining Corporation	Salcedo	Neptali P. Salcedo
Corplex	Corplex Resources Incorporated		
Royalty			

NPI Net Profit Interest **GSR Gross Smelter Royalty** NSR Net Smelter Royalty